

# VOYAGE

TO THE

# PACIFIC OCEAN.

UNDERTAKEN,

BY THE COMMAND OF HIS MAJESTY,

FOR MAKING

# Discoveries in the Northern Hemisphere.

TO DETERMINE

The Position and Extent of the West Side of North America; its Distance from Asia; and the Practicability of a Northern Passage to Europe.

PERFORMED UNDER THE DIRECTION OF

Captains COOK, CLERKE, and GORE, In his Majesty's Ships the RESOLUTION and DISCOVERY, In the Years 1776, 1777, 1778, 1779, and 1780.

#### IN THREE VOLUMES.

VOL. I. and II. written by Captain JAMES COOK, F.R.S. VOL. III. by Captain JAMES KING, LL.D. and F.R.S.

Illustrated with Maps and Charts, from the Original Drawings made by Lieut. Henry Roberts, under the Direction of Captain Cook; and with a great Variety of Portraits of Persons, Views of Places, and Historical Representations of Remarkable Incidents, drawn by Mr. Webber during the Voyage, and engraved by the most eminent Artists.

Published by Order of the Lords Commissioners of the Admiralty.

VOL. II.

#### LONDON:

PRINTED BY W. AND A. STRAHAN:

FOR G. NICOL, BOOKSELLER TO HIS MAJESTY, IN THE STRAND:

AND T. CADELL, IN THE STRAND.

MDCCLXXXIV.

HALOOLAS

The state of the House Henry of the House of the State of

the Position and Extract of the West Sing of Mozan Assaulter,
its Division from Asta; and the Progressianty of a
full.

Mozaneste Progress of Contracts of the Contracts of a

Gepralas COOK, CLERKI, and COOKE,

IN THER VOLUME

VOL. L and H written by Capain JAMALE COOK, S.R.S. VOL. H. by Coppin JAMAS KING, on D. sed P.R.S. Hand and and selected to the contract of the

and the state of t

Publiced by Order of the Lords Commissioners of the Alleriadre.

III. LQY

LO WING A

PRINTED BY W. SEC. TERRESS TO SEC. TERRESS TO SEC. TO SEC. TERRESS TO SEC. TER

OF THE

# SECOND VOLUME.

# BOOK III.

Transactions at Otaheite, and the Society Islands; and Prosecution of the Voyage to the Coast of North America.

## CHAP. I.

AN Eclipse of the Moon observed.—The Island Toobouri discovered.

—Its Situation, Extent, and Appearance.—Intercourse with its Inhabitants.—Their Persons, Dresses, and Cannes, described.—Arrival in Obeitepeha Bay at Otaheite.—Omai's Reception, and imprudent Conduct.—Account of Spanish Ships twice visiting the Island.—Interview with the Chief of this District.—The Olla, or God of Bolabola.—A mad Prophet.—Arrival at Matavai Bay.

# Page i

# CHAP. II.

Interview with Otoo, King of the Island.—Imprudent Conduct of Omai.—Employments on Shore.—European Animals landed.—Particulars about a Native who had visited Lima.—About Oedidee.

—A Revolt in Eimeo.—War with that Island determined upon, in A 2 a Council

e Council of Chiefs.—A buman Sacrifice on that Account.—A particular Relation of the Ceremonies at the great Morai, where the Sacrifice was offered.—Other barbarous Customs of this People.

21

#### CHAP. III.

Conference with Towha.—Heevas described.—Omai and Oedidee give Dinners.—Fireworks exhibited.—A remarkable Present of Cloth.—Manner of preserving the Body of a dead Chief.—Another human Sacrifice.—Riding on Horseback.—Otoo's Attention to supply Provisions, and prevent Thefts—Animals given to him.—Etary, and the Deputies of a Chief, have Audiences.—A Mock-fight of two War Canoes.—Naval Strength of these Islands.—Manner of conducting a War.

## CHAP. IV.

The Day of failing fixed.—Peace made with Eimeo.—Debates about it, and Otoo's Conduct blamed.—A Solemnity at the Morai on the Occasion, described by Mr. King.—Observations upon it.—Instance of Otoo's Art.—Omai's War Canoe, and Remarks upon his Behaviour.—Otoo's Present, and Message to the King of Great Britain.—Reslections on our Manner of Trassic, and on the good Treatment we met with at Otaheite.—Account of the Expedition of the Spaniards.—Their Fictions to depreciate the English.—Wishes expressed that no Settlement may be made.—Omai's Jealousy of another Traveller.

## CHAP. V.

Arrival at Eimeo.—Two Harbours there, and an Account of them.—
Visit from Maheine, Chief of the Island.—His Person described.—
A Goat stolen, and sent back with the Thief.—Another Goat stolen,
and secreted.—Measures taken on the Occasion.—Expedition cross
the Island.—Houses and Canoes burnt.—The Goat delivered up,
and Peace restored.—Some Account of the Island, &c. 79

#### CHAP. VI.

Arrival at Huaheine.—Council of the Chiefs.—Omai's Offerings, and Speech to the Chiefs.—His Establishment in this Island agreed to.

—A House built, and Garden planted for him.—Singularity of his Situation.—Measures taken to insure his Safety.—Damage done by Cock-roaches, on board the Ships.—A Thief detected and punished.

—Fire-works exhibited.—Animals left with Omai.—His Family.—Weapons.—Inscription on his House.—His Behaviour on the Ship's leaving the Island.—Summary View of his Conduct and Character.

—Account of the two New Zealand Youths.

#### CHAP. VII.

Arrival at Ulietea.—Astronomical Observations.—A Marine deserts, and delivered up.—Intelligence from Omai.—Instructions to Captain Clerke.—Another Desertion of a Midshipman and a Seaman.—Three of the Chief Persons of the Island confined on that Account.

—A Design to seize Captains Cook and Clerke, discovered.—The two Deserters brought back, and the Prisoners released.—The Ships sail.—Refreshments received at Ulietea.—Present and sormer State of that Island.—Account of its dethroned King, and of the late Regent of Huabeine.

# CHAP. VIII.

Arrival at Bolabo'a.—Interview with Opoony.—Reasons for purchasing Monssieur de Bougainville's Anchor.—Departure from the Society Islands.—Particulars about Bolabola.—History of the Conquest of Otaha and Ulietea.—High Reputation of the Bolabola Men.
—Animals left there, and at Ulietea.—Plentiful Supply of Provisions, and Manner of Salting Pork on board.—Various Resections relative to Otaheite, and the Society Islands.—Astronomical and nautical Observations made there.

#### CHAP. IX.

Accounts of Otaheite still imperfect.—The prevailing Winds.—Beauty of the Country.—Cultivation.—Natural Curiosities.—The Persons of the Natives.—Diseases.—General Character.—Love of Pleasure.—Language.—Surgery and Physic.—Articles of Food.—Effects of drinking Ava.—Times and Manner of Eating.—Connections with the Females.—Circumcision.—System of Religion.—Notions about the Soul and a future Life.—Various Superstitions.—Traditions about the Creation.—An historical Legend.—Honours paid to the King.—Distinction of Ranks.—Punishment of Crimes.—Peculiarities of the neighbouring Islands.—Names of their Gods.—Names of Islands they visit.—Extent of their Navigation.

# CHAP. X.

Progress of the Voyage, after leaving the Society Islands.—Christmas Island discovered, and Station of the Ships there—Boats sent ashore.—Great Success in catching Turtle.—An Eclipse of the Sun observed.—Distress of two Seamen, who had lost their Way.—Inscription left in a Bottle.—Account of the Island.—Its Soil—Trees and Plants.—Birds.—Its Size.—Form.—Situation.—Anchoringground.

CHAP. XI.

Some Islands discovered.—Account of the Natives of Atooi, who come off to the Ships, and their Behaviour on going on board.—One of them killed.—Precautions used to prevent Intercourse with the Females.—A Watering-place found.—Reception upon landing.—Excursion into the Country.—A Morai visited and described.—Graves of the Chiefs, and of the human Sacrifices, there buried.—Another Island, called Oneehow, visited.—Ceremonies performed by the Natives, who go off to the Ships.—Reasons for believing that they are Cannibals.—A Party sent ashore, who remain two Nights.—Account of what passed on landing.—The Ships leave the Islands, and proceed to the North.

#### CHAP. XII.

The Situation of the Islands now discovered.—Their Names.—Called the Sandwich Islands.—Atooi described.—The Soil.—Climate.—Vegetable Productions.—Birds.—Fish.—Domestic Animals.—Persons of the Inhabitants.—Their Disposition.—Dress.—Ornaments.—Habitations.—Food.—Cookery.—Amusements.—Manusactures.—Working-tools.—Knowledge of Iron accounted for.—Canoes.—Agriculture.—Account of one of their Chiefs.—Weapons.—Customs agreeing with those of Tongataboo, and Otaheite.—Their Language the same.—Extent of this Nation throughout the Pacific Ocean.—Resections on the useful Situation of the Sandwich Islands.

#### CHAP. XIII.

Observations made at the Sandwich Islands, on the Longitude, Variation of the Compass, and Tides.—Prosecution of the Voyage.—Remarks on the Mildness of the Weather, as far as the Latitude 44° North.—Paucity of Sea Birds, in the Northern Hemisphere.—Small Sea Animals described.—Arrival on the Coast of America.—Appearance of the Country.—Unfavourable Winds, and boisterous Weather.—Remarks on Martin de Aguillar's River, and Juan de Fuca's pretended Strait.—An Inlet discovered, where the Ships anchor.—Behaviour of the Natives.

# BOOK IV.

Transactions amongst the Natives of North America; Discoveries along that Coast and the Eastern Extremity of Asia, Northward to Icy Cape; and Return Southward to the Sandwich Islands.

# CHAP. I.

The Ships enter the Sound, and moor in a Harbour.—Intercourse with the Natives.—Articles brought to barter.—Thests committed.—The Observa-

Observatories erected, and Carpenters set to work.—Jealousy of the Inhabitants of the Sound to prevent other Tribes having Intercourse with the Ships.—Stormy and rainy Weather.—Progress round the Sound.—Behaviour of the Natives at their Villages.—Their Manner of drying Fish, &c.—Remarkable Visit from Strangers, and introductory Ceremonies.—A second Visit to one of the Villages.—Leave to cut Grass, purchased.—The Ships sail.—Presents given and received at parting.

#### CHAP. II.

The Name of the Sound, and Directions for failing into it.—Account of the adjacent Country.—Weather.—Climate.—Trees.—Other vegetable Productions.—Quadrupeds, whose Skins were brought for Sale.—Sea Animals.—Description of a Sea Otter.—Birds.—Water Fowl.—Fish.—Shell-sish, &c.—Reptiles.—Insects.—Stones, &c.—Persons of the Inhabitants.—Their Colour.—Common Dress and Ornaments.—Occasional Dresses, and monstrous Decorations of wooden Masks.—Their general Dispositions.—Songs.—Musical Instruments.—Their Eagerness to posses Iron and other Metals. 288

# CHAP. III.

Manner of building the Houses in Northa Sound.—Inside of them described.—Furniture and Utensils.—Wooden Images.—Employments of the Men.—Of the Women.—Food, animal and vegetable.—Manner of preparing it.—Weapons.—Manufactures and mechanic Arts.—Carving and Painting.—Canoes.—Implements for sishing and bunting.—Iron Tools.—Manner of procuring that Metal.—Remarks on their Language, and a Specimen of it.—Astronomical and nautical Observations made in Nootka Sound.

# CHAP. IV.

A Storm, after sailing from Nootka Sound.—Resolution springs a Leak.

—Pretended Strait of Admiral de Fonte passed unexamined.—Progress

gress along the Coast of America.—Beering's Bay.—Kaye's Island.—Account of it.—The Ships come to an Anchor.—Visited by the Natives.—Their Behaviour.—Fondness for Beads and Iron.—Attempt to plunder the Discovery.—Resolution's Leak stopped.—Progress up the Sound.—Messirs. Gore and Roberts sent to examine its Extent.—Reasons against a Passage to the North through it.—The Ships proceed down it, to the open Sea.

341

#### CHAP. V.

The Inlet called Prince William's Sound.—Its Extent.—Perfons of the Inhabitants described.—Their Dress.—Incision of the under Lip.—Various other Ornaments.—Their Boats.—Weapons, sishing, and hunting Instruments.—Utensils.—Tools.—Uses Iron is applied to.—Food.—Language, and a Specimen of it.—Animals.—Birds.—Fish.—Iron and Beads, whence received.

#### CHAP. VI.

Progress along the Coast.—Cape Elizabeth.—Cape St. Hermogenes.—
Accounts of Beering's Voyage very defective. Point Banks.—Cape
Douglas.—Cape Bede.—Mount St. Augustin.—Hopes of sinding a
Passage up an Inlet.—The Ships proceed up it.—Indubitable Marks
of its being a River.—Named Cook's River.—The Ships return
down it.—Various Visits from the Natives.—Lieutenant King lands,
and takes possession of the Country.—His Report.—The Resolution
runs aground on a Shoal.—Reslections on the Discovery of Cook's
River.—The considerable Tides in it accounted for.

382

## CHAP. VII.

Discoveries after leaving Cook's River. — Island of St. Hermogenes. — Cape Whitsunday. — Cape Greville. — Cape Barnahas. —
Two-headed Point. — Trinity Island. Beering's Foggy Island. —
Vol. II. a A beautiful

A beautiful Bird described.—Kodiak and the Schumagin Islands.—
A Russian Letter brought on board by a Native.—Conjectures about it.—Rock Point.—Halibut Island.—A Volcano Mountain.—Providential Escape.—Arrival of the Ships at Oonalashka.—Intercourse with the Natives there.—Another Russian Letter.—Samganoodha Harbour described.

403

## CHAP. VIII.

Progress Northward, after leaving Oonalashka.—The Islands Oonella and Acootan.—Ooneemak.—Shallowness of the Water along the Coast.—Bristol Bay.—Round Island.—Calm Point.—Cape Newenham.—Lieutenant Williamson lands, and his Report.—Bristol Bay, and its Extent.—The Ships obliged to return, on account of Shoals.

—Natives come off to the Ships.—Death of Mr. Anderson; his Character; and Island named after him.—Point Rodney.—Sledge Island, and Remarks on landing there.—King's Island.—Cape Prince of Wales, the Western Extreme of America.—Course West-ward.—Anchor in a Bay on the Coast of Asia.

426

## CHAP. IX.

Behaviour of the Natives, the Tschutski, on seeing the Ships.—Interview with some of them.—Their Weapons.—Persons.—Ornaments.
—Clothing.—Winter and Summer Habitations.—The Ships cross the Strait, to the Coast of America.—Progress Northward.—Cape Mulgrave.—Appearance of Fields of Ice.—Situation of Icy Cape.
—The Sea blocked up with Ice.—Sea-horses killed, and used as Provisions.—These Animals described.—Dimensions of one of them.
—Cape Lisburne.—Fruitless Attempts to get through the Ice, at a Distance from the Coast.—Observations on the Formation of this Ice.—Arrival on the Coast of Asia.—Cape North.—The Prosecution of the Voyage deserved to the ensuing Year.

447

## CHAP. X.

Return from Cape North, along the Coast of Asia.—Views of the Country.—Burney's Island.—Cape Serdze Kamen, the Northern Limit of Beering's Voyage.—Pass the East Cape of Asia.—Description and Situation of it.—Observations on Muller.—The Tschutski.—Bay of Saint Laurence.—Two other Bays, and Habitations of the Natives.—Beering's Cape Tschukotskoi.—Beering's Position of this Coast accurate.—Island of Saint Laurence.—Pass to the American Coast.—Cape Darby.—Bald Head.—Cape Denbigh, on a Peninsula.—Bestorough Island.—Wood and Water procured.—Visits from the Natives.—Their Persons and Habitations.—Produce of the Country.—Marks that the Peninsula had formerly been surrounded by the Sea.—Lieutenant King's Report.—Norton Sound.—Lunar Observations there.—Stablin's Map proved to be erroneous.—Plan of suture Operations.

#### CHAP. XI.

Discoveries after leaving Norton Sound.—Stuart's Island.—Cape Stephens .- Point Shallow-water .- Shoals on the American Coaft .-Clerke's Island .- Gore's Island .- Pinnacle Island .- Arrival at Oonalashka .- Intercourse with the Natives and Russian Traders. -Charts of the Russian Discoveries, communicated by Mr. Ismyloff. Their Errors pointed out .- Situation of the Islands visited by the Russians .- Account of their Settlement at Oonalashka .- Of the Natives of the Island.—Their Persons.—Dress.—Ornaments.—Food.— Houses, and domestic Utensils. - Manufactures .- Manner of producing Fire. - Canoes .- Fishing and hunting Implements .- Fishes, and Sea Animals .- Sea and Water Fowls, and Land Birds .- Land Animals and Vegetables .- Manner of burying the Dead .- Refemblance of the Natives on this Side of America to the Greenlanders and Esquimaux .- Tides .- Observations for determining the longitude of Oonalashka. 488

#### CHAP. XII.

Departure from Oonalashka, and future Views.—The Island Amoghta.

—Situation of a remarkable Rock.—The Strait between Oonalashka and Oonella repassed.—Progress to the South.—Melancholy Accident on board the Discovery.—Mowee, one of the Sandwich Islands, discovered.—Intercourse with the Natives.—Visit from Terreeoboo.—Another Island, called Owhyhee, discovered.—The Ships ply to Windward to get round it.—An Eclipse of the Moon observed.—The Crews resuse to drink Sugar-cane Beer.—Cordage desicient in Strength.—Commendation of the Natives of Owhyhee.—The Resolution gets to Windward of the Island.—Her Progress down the South East Coast.—Views of the Country, and Visits from the Natives.—The Discovery joins.—Slow Progress Westward.—Karakakooa Bay examined by Mr. Bligh.—Vast Concourse of the Natives.—The Ships anchor in the Bay.

# ERRATA.

an Angertal and American as

Page 190. For CHAP. X. read CHAP. XI.

dering Fire—Cutetis—Critering and Suntage in planting Anglement — Righting and China Court Suntage and Linear Land and Linear Linear Angles of the Linear Linear Court of the Linear Linear Linear Court of the Linear Linear Court of the Alexandria and the Court of th

TO THE

# PACIFIC OCEAN.

# BOOK III.

Transactions at Otaheite, and the Society Islands; and Profecution of the Voyage to the Coast of North America.

# CHAP. I.

An Eclipse of the Moon observed.—The Island Toobouai discovered .- Its Situation, Extent, and Appearance .- Intercourse with its Inhabitants .- Their Persons, Dresses, and Canoes, described.—Arrival in Obeitepeha Bay at Otabeite. - Omai's Reception, and imprudent Conduct. - Account of Spanish Ships twice visiting the Island .- Interview with the Chief of this District .- The Olla, or God, of Bolabola.—A mad Prophet.—Arrival in Matavai Bay.

WAVING, as before related\*, taken our final leave of the Friendly Islands, I now refume my narrative of the voyage. In the evening of the 17th Thursday 17. of July, at eight o'clock, the body of Eaoo bore North East by North, distant three or four leagues. The wind was now

<sup>\*</sup> See the conclusion of Chap. IX. Book II.

July. Friday 18. at East, and blew a fresh gale. With it I stood to the South, till half an hour past six o'clock the next morning, when a sudden squall, from the same direction, took our ship aback; and, before the ships could be trimmed, on the other tack, the main-sail and the top-gallant sails were much torn.

The wind kept between the South West, and South East, Saturday 19. on the 19th and 20th; afterward, it veered to the East, Sunday 20. North East, and North. The night between the 20th and Monday 21. 21st, an eclipse of the moon was observed as follows; being then in the latitude of 22° 57½ South,

Apparent time, A. M.
H. M. 8.

Beginning, by Mr. King, at 0 32 50

Mr. Bligh, at 0 33 25

Myfelf, at 0 33 35

Myfelf, at 0 33 35

End, by Mr. King, at 1 44 56 Mean long. 186° 28½'.

Mr. Bligh, at 1 44 6 Time keep. 186° 58½'.

The latitude and longitude are those of the ship, at 8<sup>h</sup> 56<sup>m</sup> A. M. being the time when the sun's altitude was taken for finding the apparent time. At the beginning of the eclipse, the moon was in the zenith; so that it was found most convenient to make use of the sextants; and to make the observations by the reflected image, which was brought down to a convenient altitude. The same was done at the end; except by Mr. King, who observed with a night telescope. Although the greatest difference between our several observations, is no more than sifty seconds, it, nevertheless, appeared to me, that two observers might differ more than double that time, in both the beginning and end. And, though

though the times are noted to feconds, no fuch accuracy was pretended to. The odd feconds, fet down above, arofe by reducing the time, as given by the watch, to apparent time.

1777. July.

I continued to firetch to the East South East, with the wind Monday 21. at North East and North, without meeting with any thing worthy of note, till feven o'clock in the evening of the 29th; Tuesday 29. when we had a fudden and very heavy fquall of wind from the North. At this time, we were under fingle reefed topfails, courses, and stay-fails. Two of the latter were blown to pieces; and it was with difficulty that we faved the other fails. After this fquall, we observed several lights moving about on board the Discovery; by which we concluded, that fomething had given way; and, the next morning, we Wednes. 304 faw that her main-top-mast had been lost. Both wind and weather continued very unfettled till noon, this day, when the latter cleared up, and the former fettled in the North West quarter. At this time, we were in the latitude of 28° 6' South, and our longitude was 198° 23' East. Here we faw fome pintado birds, being the first fince we left the land.

On the 31st, at noon, Captain Clerke made a fignal to Thursday 31. speak with me. By the return of the boat, which I fent on board his ship, he informed me, that the head of the mainmast had been just discovered to be sprung, in such a manner, as to render the rigging of another top mast very dangerous; and that, therefore, he must rig something lighter in its place. He also informed me, that he had lost his main-top-gallant-yard; and that he neither had another, nor a spar to make one, on board. The Resolution's spritfail top-fail-yard, which I fent him, supplied this want. The next day, he got up a jury top-mast, on which he set a mizen- Friday 1. top-fail; and this enabled him to keep way with the Refolution.

August.


Friday 8.

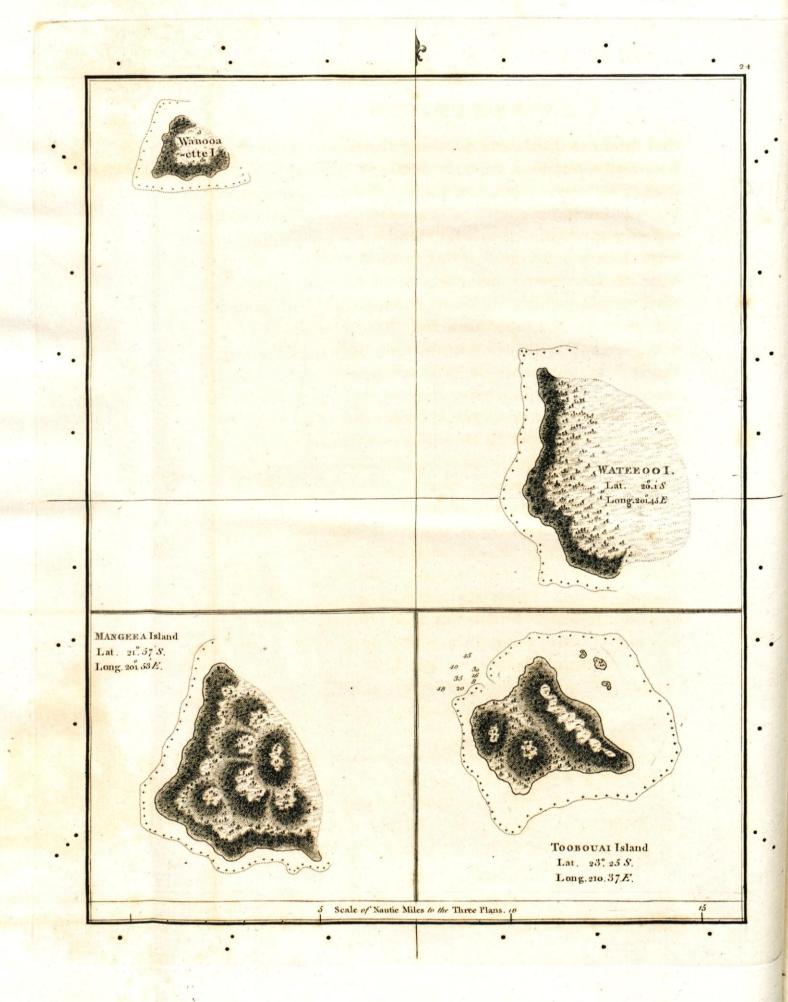
The wind was fixed in the Western board; that is, from the North, round by the West to South, and I steered East North East, and North East, without meeting with any thing remarkable, till eleven o'clock in the morning of the 8th of August, when land was seen, bearing North North East, nine or ten leagues distant. At first, it appeared in detached hills, like so many separate islands; but, as we drew nearer, we found, that they were all connected, and belonged to one and the same island. I steered directly for it, with a fine gale at South East by South; and, at half past six o'clock, in the afternoon, it extended from North by East, to North North East & East, distant three or four leagues.

Saturday 9.

The night was spent standing off and on; and, at day-break, the next morning, I steered for the North West, or lee side, of the island; and, as we stood round its South or South West part, we saw it every where guarded by a reef of coral rock, extending, in some places, a full mile from the land, and a high surf breaking upon it. Some thought that they saw land to the Southward of this island; but, as that was to the windward, it was left undetermined. As we drew near, we saw people on several parts of the coast, walking, or running along shore; and, in a little time, after we had reached the lee-side of the island, we saw them launch two canoes, into which above a dozen men got, and paddled toward us.

I now shortened sail, as well to give these canoes time to come up with us, as to sound for anchorage. At the distance of about half a mile from the reef, we found from forty to thirty-five fathoms water, over a bottom of sine sand. Nearer in, the bottom was strewed with coral rocks. The canoes having advanced to about the distance of a pistol-





that from the ship, there stopped. Omai was employed, as he usually had been on such occasions, to use all his eloquence to prevail upon the men in them to come nearer; but no intreaties could induce them to trust themselves within our reach. They kept eagerly pointing to the fhore, with their paddles, and calling to us to go thither; and feveral of their countrymen, who flood upon the beach, held up fomething white, which we confidered also as an invitation to land. We could very well have done this, as there was good anchorage without the reef, and a break or opening in it, from whence the canoes had come out, which had no furf upon it, and where, if there was not water for the Thips, there was more than fufficient for the boats. But I did not think proper to risk losing the advantage of a fair wind, for the fake of examining an island, that appeared to be of little consequence. We flood in no need of refreshments, if I had been fure of meeting with them there; and having already been fo unexpectedly delayed in my progress to the Society Islands, I was desirous of avoiding every possibility of farther retardment. For this reason, after making several unsuccessful attempts to induce these people to come along-fide, I made fail to the North, and left them; but not without getting from them, during their vicinity to our ship, the name of their island, which they called Toobouai.

It is fituated in the latitude of 23° 25', South; and in 210° 37', East longitude. Its greatest extent, in any direction, exclusive of the reef, is not above five or six miles. On the North West side, the reef appears in detached pieces, between which, the sea seems to break upon the shore. Small as the island is, there are hills in it of a considerable elevation. At the foot of the hills, is a narrow border of slat land.

August.

land, running quite round it, edged with a white fand beach. The hills are covered with grafs, or some other herbage, except a few steep, rocky cliffs at one part, with patches of trees interspersed to their summits. But the plantations are more numerous, in some of the vallies; and the slat border is quite covered with high, strong trees, whose different kinds we could not discern, except some cocoa-palms, and a few of the etoa. According to the information of the men in the canoes, their island is stocked with hogs and sowls; and produces the several fruits and roots that are found at the other islands in this part of the Pacific Ocean.

We had an opportunity, from the conversation we had with those who came off to us, of fatisfying ourselves, that the inhabitants of Toobouai fpeak the Otaheite language; a circumstance that indubitably proves them to be of the fame nation. Those of them whom we saw in the canoes. were a flout copper-coloured people, with flraight black hair, which fome of them wore tied in a bunch on the crown of the head, and others, flowing about the shoulders. Their faces were somewhat round and full, but the features. upon the whole, rather flat; and their countenances feemed to express some degree of natural ferocity. They had no covering but a piece of narrow stuff wrapped about the waift, and made to pass between the thighs, to cover the adjoining parts; but some of those whom we saw upon the beach, where about a hundred persons had assembled, were entirely clothed with a kind of white garment. We could observe, that some of our visiters, in the canoes, wore pearl shells, hung about the neck, as an ornament. One of them kept blowing a large conch-shell, to which a reed, near two feet long, was fixed; at first, with a continued tone of the fame

fame kind; but he, afterward, converted it into a kind of musical instrument, perpetually repeating two or three notes, with the same strength. What the blowing the conch portended, I cannot say; but I never found it the messenger of peace.

August.

Their canoes appeared to be about thirty feet long, and two feet above the furface of the water, as they floated. The fore part projected a little, and had a notch cut across, as if intended to represent the mouth of some animal. The after-part rose, with a gentle curve, to the height of two or three feet, turning gradually fmaller, and, as well as the upper part of the fides, was carved all over. The rest of the fides, which were perpendicular, were curiously incrustated with flat white shells, disposed nearly in concentric femicircles, with the curve upward. One of the canoes carried feven, and the other eight men; and they were managed with fmall paddles, whose blades were nearly round. Each of them had a pretty long outrigger; and they fometimes paddled, with the two opposite sides together fo close, that they seemed to be one boat with two outriggers; the rowers, turning their faces occasionally to the stern, and pulling that way, without paddling the canoes round. When they faw us determined to leave them they flood up in their canoes, and repeated fomething, very loudly, in concert; but we could not tell, whether this was meant as a mark of their friendship or enmity. It is certain, however, that they had no weapons with them; nor could we perceive, with our glaffes, that those on shore had any.

After leaving this island, from the discovery of which, future navigators may possibly derive some advantage, I steered to the North, with a fresh gale at East by South, and,



at day-break, in the morning of the 12th, we faw the island of Maitea. Soon after, Otaheite made its appearance; and, at noon, it extended from South West by West, to West North West; the point of Oheitepeha Bay bearing West, about four leagues distant. I steered for this bay, intending to anchor there, in order to draw what refreshments I could from the South East part of the island, before I went down to Matavai; from the neighbourhood of which flation I expected my principal fupply. We had a fresh gale Easterly, till two o'clock in the afternoon; when, being about a league from the bay, the wind fuddenly died away, and was fucceeded by baffling, light airs, from every direction, and calms, by turns. This lasted about two hours. Then we had fudden fqualls, with rain, from the East. These carried us before the bay, where we got a breeze from the land, and attempted, in vain, to work in, to gain the anchoring-place. So that, at last, about nine o'clock, we were obliged to fland out, and to fpend the night at fea.

When we first drew near the island, several canoes came off to the ship, each conducted by two or three men. But, as they were common fellows, Omai took no particular notice of them, nor they of him. They did not, even, seem to perceive, that he was one of their countrymen, although they conversed with him for some time. At length, a Chief, whom I had known before, named Ootee, and Omai's brother-in-law, who chanced to be now at this corner of the island, and three or four more persons, all of whom knew Omai, before he embarked with Captain Furneaux, came on board. Yet there was nothing either tender or striking in their meeting. On the contrary, there seemed to be a perfect indifference on both sides, till Omai, having taken his brother down into the cabin, opened the drawer where

he kept his red feathers, and gave him a few. This being prefently known, amongst the rest of the natives upon deck, the face of affairs was intirely turned, and Ootee, who would hardly speak to Omai before, now begged, that they might be tayos\*, and exchange names. Omai accepted of the honour, and confirmed it with a present of red feathers; and Ootee, by way of return, fent ashore for a hog. But it was evident to every one of us, that it was not the man, but his property, they were in love with. Had he not shewn to them his treasure of red feathers, which is the commodity in greatest estimation at the island, I question much whether they would have bestowed even a cocoa-nut upon him. Such was Omai's first reception amongst his countrymen. I own, I never expected it would be otherwise; but, still, I was in hopes, that the valuable cargo of prefents, with which the liberality of his friends in England had loaded him, would be the means of raising him into consequence, and of making him respected, and even courted, by the first persons throughout the extent of the Society Islands. This could not but have happened, had he conducted himself with any degree of prudence. But, inflead of it, I am forry to fay, that he paid too little regard to the repeated advice of those who wished him well, and suffered himself to be duped by every defigning knave.

From the natives who came off to us, in the course of this day, we learnt, that two ships had twice been in Oheitepeha Bay, since my last visit to this island in 1774, and that they had left animals there, such as we had on board. But, on farther inquiry, we found, they were only hogs, dogs, goats, one bull, and the male of some other animal, which, from

\* Friends.

the imperfect description now given us, we could not find out. They told us, that these ships had come from a place called Reema; by which we guessed, that Lima, the capital of Peru, was meant, and that these late visiters were Spaniards. We were informed, that the first time they came, they built a house, and lest four men behind them, viz. two priests, a boy or servant, and a fourth person, called Mateema, who was much spoken of at this time; carrying away with them, when they sailed, four of the natives; that, in about ten months, the same two ships returned, bringing back two of the islanders, the other two having died at Lima; and that, after a short stay, they took away their own people; but that the house, which they had built, was lest standing.

Wednef. 13.

The important news, of red feathers being on board our ships, having been conveyed on shore by Omai's friends, day had no fooner begun to break, next morning, than we were furrounded by a multitude of canoes, crowded with people, bringing hogs and fruits to market. At first, a quantity of feathers, not greater than what might be got from a tom-tit, would purchase a hog, of forty or fifty pounds weight. But, as almost every body in the ships was possessed of some of this precious article of trade, it fell, in its value, above five hundred per cent. before night. However, even then, the balance was much in our favour; and red feathers continued to preferve their superiority over every other commodity. Some of the natives would not part with a hog, unless they received an axe in exchange; but nails, and beads, and other trinkets, which, during our former voyages, had so great a run at this island, were now fo much defpifed, that few would deign fo much as to look at them.

There

There being but little wind all the morning, it was nine o'clock before we could get to an anchor in the bay; where we moored with the two bowers. Soon after we had anchored, Omai's fifter came on board to fee him. I was happy to observe, that, much to the honour of them both, their meeting was marked with expressions of the tenderest affection, easier to be conceived than to be described.

August.

This moving fcene having closed, and the ship being properly moored, Omai and I went ashore. My first object was to pay a visit to a man whom my friend represented as a very extraordinary personage indeed, for he said, that he was the god of Bolabola. We found him feated under one of those small awnings, which they usually carry in their larger canoes. He was an elderly man, and had loft the use of his limbs; fo that he was carried from place to place upon a handbarrow. Some called him Olla, or Orra, which is the name of the god of Bolabola; but his own proper name was Etary. From Omai's account of this person, I expected to have seen fome religious adoration paid to him. But, excepting fome young plantain trees that lay before him, and upon the awning under which he fat, I could observe nothing by which he might be diffinguished from their other Chiefs. Omai presented to him a tuft of red feathers, tied to the end of a small slick; but, after a little conversation on indifferent matters with this Bolabola man, his attention was drawn to an old woman, the fifter of his mother. She was already at his feet, and had bedewed them plentifully with tears of joy.

I left him with the old lady, in the midst of a number of people, who had gathered round him, and went to take a view of the house, said to be built by the strangers who had lately been here. I found it standing at a small distance

from the beach. The wooden materials, of which it was composed, seemed to have been brought hither, ready prepared, to be set up occasionally; for all the planks were numbered. It was divided into two small rooms; and in the inner one were, a bedstead, a table, a bench, some old hats, and other trisles, of which the natives seemed to be very careful, as also of the house itself, which had suffered no hurt from the weather, a shed having been built over it. There were scuttles all around, which served as air holes; and, perhaps, they were also meant to fire from, with musquets, if ever this should have been found necessary. At a little distance from the front, stood a wooden cross, on the transverse part of which was cut the following inscription:

Christus vincit.

And, on the perpendicular part (which confirmed our conjecture, that the two ships were Spanish),

Carolus III. imperat. 1774.

On the other fide of the post, I preserved the memory of the prior visits of the English, by inscribing,

Annis 1767, 1777.

The natives pointed out to us, near the foot of the crofs, the grave of the Commodore of the two ships, who had died here, while they lay in the bay, the first time. His name, as they pronounced it, was Orcede. Whatever the intentions of the Spaniards, in visiting this island, might be, they seemed to have taken great pains to ingratiate themselves with the inhabitants; who, upon every occasion, mentioned them with the strongest expressions of esteem and veneration.

I met with no Chief of any confiderable note on this occasion, excepting the extraordinary personage above described. Waheiadooa, the sovereign of Tiaraboo (as this part of the island is called), was now absent; and, I afterward found, that he was not the same person, though of the same name with the Chief whom I had seen here during my last voyage; but his brother, a boy of about ten years of age, who had succeeded upon the death of the elder Waheiadooa, about twenty months before our arrival. We also learned, that the celebrated Oberea was dead; but that Otoo, and all our other friends, were living.

August.

When I returned from viewing the house and cross erected by the Spaniards, I found Omai holding forth to a large company; and it was with some difficulty that he could be got away to accompany me on board; where I had an important affair to settle.

As I knew that Otaheite, and the neighbouring islands, could furnish us with a plentiful supply of cocoa-nuts, the liquor of which is an excellent succedaneum for any artificial beverage, I was desirous of prevailing upon my people to consent to be abridged, during our stay here, of their stated allowance of spirits to mix with water. But as this stoppage of a favourite article, without assigning some reason, might have occasioned a general murmur, I thought it most prudent to assemble the ship's company, and to make known to them the intent of the voyage, and the extent of our future operations. To induce them to undertake which, with cheerfulness and perseverance, I took notice of the rewards offered, by Parliament, to such of his Majesty's subjects as shall first discover a communication between the Atlantic and Pacific Oceans, in any direction whatever, in the North-



ern hemisphere; and also to such as shall first penetrate beyond the 89th degree of Northern latitude. I made no doubt, I told them, that I should find them willing to co-operate with me in attempting, as far as might be posfible, to become intitled to one or both thefe rewards; but, that to give us the best chance of succeeding, it would be necessary to observe the utmost economy in the expenditure of our stores and provisions, particularly the latter, as there was no probability of getting a fupply, any where, after leaving these islands. I strengthened my argument by reminding them, that our voyage must last at least a year' longer than had been originally supposed, by our having already loft the opportunity of getting to the North this fummer. I begged them to confider the various obstructions and difficulties we might still meet with, and the aggravated hardships they would labour under, if it should be found necessary to put them to short allowance, of any fpecies of provisions, in a cold climate. For these very subflantial reasons, I submitted to them, whether it would not be better to be prudent in time, and rather than to run the risk of having no spirits left, when such a cordial would be most wanted, to consent to be without their grog now, when we had fo excellent a liquor as that of cocoa-nuts to fubflitute in its place; but that, after all, I left the determination entirely to their own choice.

I had the fatisfaction to find, that this propofal did not remain a fingle moment under confideration; being unanimously approved of, immediately, without any objection. I ordered Captain Clerke to make the same proposal to his people; which they also agreed to. Accordingly, we stopped ferving grog, except on Saturday nights; when the companies

companies of both ships had full allowance of it, that they might drink the healths of their female friends in England; lest these, amongst the pretty girls of Otaheite, should be wholly forgotten.

The next day, we began fome necessary operations; to Thursday 14. inspect the provisions that were in the main and fore hold; to get the casks of beef and pork, and the coals, out of the ground tier; and to put fome ballast in their place. caulkers were fet to work to caulk the ship, which she stood in great need of; having, at times, made much water on our passage from the Friendly Islands. I also put on shore the bull, cows, horses, and sheep, and appointed two mento look after them while grazing; for I did not intend to: leave any of them, at this part of the island.

During the two following days, it hardly ever ceased rain- Friday 15. The natives, nevertheless, came to us from every Saturday 16. quarter, the news of our arrival having rapidly spread. Waheiadooa, though at a distance, had been informed of it; and, in the afternoon of the 16th, a Chief, named Etorea. under whose tutorage he was, brought me two hogs as a present from him; and acquainted me, that he himself would be with us the day after. And fo it proved; for I received a message from him the next morning, notifying Sunday 17. his arrival, and defiring I would go ashore to meet him. Accordingly, Omai and I prepared to pay him a formal visit. On this occasion, Omai, assisted by some of his friends, dreffed himself; not after the English fashion, nor that of Otaheite, nor that of Tongataboo, nor in the drefs of any country upon earth; but in a strange medley of all that he was possessed of.

Thus equipped, on our landing, we first visited Etary; who, carried on a hand-barrow, attended us to a large house, where he was set down; and we seated ourselves on each fide of him. I caused a piece of Tongataboo cloth to be spread out before us, on which I laid the prefents I intended to make. Prefently the young Chief came, attended by his mother, and feveral principal men, who all feared themselves, at the other end of the cloth, facing us. Then a man, who fat by me, made a speech, consisting of short and feparate fentences; part of which was dictated by those about him. He was answered by one from the opposite side, near the Chief. Etary spoke next; then Omai; and both of them were answered from the same quarter. These orations were entirely about my arrival, and connections with them. The person who spoke last, told me, amongst other things, that the men of Reema, that is, the Spaniards, had defired them not to fuffer me to come into Oheitepeha Bay, if I should return any more to the island, for that it belonged to them; but that they were fo far from paying any regard to this request, that he was authorized now to make a formal furrender of the province of Tiaraboo to me, and of every thing in it; which marks very plainly, that these people are no strangers to the policy of accommodating themselves to present circumstances. At length, the young Chief was directed, by his attendants, to come and embrace me; and, by way of confirming this treaty of friendthip, we exchanged names. The ceremony being closed. he and his friends accompanied me on board to dinner.

Omai had prepared a marz, composed of red and yellow feathers, which he intended for Otoo, the king of the whole island; and, considering where we were, it was a present

of very great value. I faid all that I could to perfuade him not to produce it now, wishing him to keep it on board till an opportunity should offer of presenting it to Otoo, with his own hands. But he had too good an opinion of the honesty and fidelity of his countrymen to take my advice. Nothing would serve him, but to carry it ashore, on this occasion, and to give it to Waheiadooa, to be by him forwarded to Otoo, in order to its being added to the royal maro. He thought, by this management, that he should oblige both Chiefs; whereas he highly disobliged the one, whose favour was of the most consequence to him, without gaining any reward from the other. What I had foreseen happened. For Waheiadooa kept the maro for himself, and only sent to Otoo a very small piece of feathers; not the twentieth part of what belonged to the magnificent present.

August.

On the 19th, this young Chief made me a present of ten Tuesday 19. or a dozen hogs, a quantity of fruit, and some cloth. In the evening, we played off some sireworks, which both astonished and entertained the numerous spectators.

This day, some of our gentlemen, in their walks, found, what they were pleased to call, a Roman Catholic chapel. Indeed, from their account, this was not to be doubted; for they described the altar, and every other constituent part of such a place of worship. However, as they mentioned, at the same time, that two men, who had the care of it, would not suffer them to go in, I thought that they might be mistaken, and had the curiosity to pay a visit to it myself. The supposed chapel proved to be a toopapaoo, in which the remains of the late Waheiadooa lay, as it were, in state. It was in a pretty large house, which was inclosed with a low pallisade. The toopapaoo was uncommonly neat, and resembled one Vol. II.

of those little houses, or awnings, belonging to their large canoes. Perhaps, it had originally been employed for that purpose. It was covered, and hung round, with cloth and mats of different colours, so as to have a pretty effect. There was one piece of fcarlet broad-cloth, four or five yards in length, conspicuous amongst the other ornaments; which, no doubt, had been a prefent from the Spaniards. This cloth, and a few taffels of feathers, which our Gentlemen supposed to be filk, suggested to them the idea of a chapel; for whatever elfe was wanting to create a refemblance, their imagination supplied; and if they had not previously known, that there had been Spaniards lately here, they could not possibly have made the mistake. Small offerings of fruit and roots feemed to be daily made at this shrine, as some pieces were quite fresh. These were depofited upon a whatta, or altar, which flood without the pallifades; and within these we were not permitted to enter. Two men constantly attended, night and day, not only to watch over the place, but also to dress and undress the toopapaoo. For when I first went to survey it, the cloth and its appendages were all rolled up; but, at my request, the two attendants hung it out in order, first dressing themselves in clean white robes. They told me, that the Chief had been dead twenty months.

Friday 22.

Having taken in a fresh supply of water, and finished all our other necessary operations, on the 22d, I brought off the cattle and sheep, which had been put on shore here to graze; and made ready for fea.

Saturday 23. In the morning of the 23d, while the ships were unmooring, Omai and I landed, to take leave of the young Chief. While we were with him, one of those enthusiastic persons,

whom

whom they call Eatooas, from a perfuasion that they are possessed with the spirit of the divinity, came and stood before us. He had all the appearance of a man not in his right fenses; and his only dress was a large quantity of plantain leaves, wrapped round his waift. He fpoke in a low, fqueaking voice, fo as hardly to be understood; at least, not by me. But Omai faid, that he comprehended him perfectly, and that he was advising Waheiadooa not to go with me to Matavai; an expedition which I had never heard that he intended, nor had I ever made fuch a propofal to him. The Eatooa also foretold, that the ships would not get to Matavai that day. But in this he was mistaken; though appearances now rather favoured his prediction, there not being a breath of wind in any direction. While he was prophefying, there fell a very heavy shower of rain, which made every one run for shelter, but himself, who feemed not to regard it. He remained fqueaking, by us, about half an hour, and then retired. No one paid any attention to what he uttered; though fome laughed at him. I asked the Chief, what he was, whether an Earee, or a Towtow? and the answer I received was, that he was taata eno; that is, a bad man. And yet, notwithstanding this, and the little notice any of the natives feemed to take of the mad prophet, superstition has so far got the better of their reason, that they firmly believe fuch perfons to be possessed with the spirit of the Eatooa. Omai seemed to be very well instructed about them. He faid, that, during the fits that come upon them, they know nobody, not even their most intimate acquaintances; and that, if any one of them happens to be a man of property, he will very often give away every moveable he is possessed of, if his friends do not put them out of his reach; and, when he recovers, will inquire what had become D 2

August.

August.

Sunday 24.

become of those very things, which he had, but just before, distributed, not seeming to have the least remembrance of what he had done, while the fit was upon him.

As foon as I got on board, a light breeze fpringing up at East, we got under fail, and steered for Matavai Bay\*; where the Resolution anchored the same evening. But the Discovery did not get in till the next morning; so that half of the man's prophecy was fulfilled.

\* See a plan of this bay, in Hawkefworth's Collection, Vol. ii. p. 248.

Neverthelefs, very little notice was taken of

ic made the Chief a prelent of a large pic, a or

## emol and head-blog C H A P. II.

red feathers, and about two or three yards of gold cloth.

Interview with Otoo, King of the Island .- Imprudent ConduEt of Omai.—Employments on Shore.—European Animals landed.—Particulars about a Native who had vifited Lima. - About Oedidee. - A Revolt in Eimeo. -War with that Island determined upon, in a Council of Chiefs .- A human Sacrifice on that Account .- A particular Relation of the Ceremonies at the great Morai, where the Sacrifice was offered. - Other barbarous Cuftoms of this People.

A BOUT nine o'clock in the morning, Otoo, the King of the whole island, attended by a great number of canoes full of people, came from Oparre, his place of re- Sunday 24. fidence, and having landed on Matavai Point, fent a meffage on board, expressing his desire to see me there. Accordingly I landed, accompanied by Omai, and fome of the officers. We found a prodigious number of people affembled on this occasion, and in the midst of them was the king, attended by his father, his two brothers, and three fifters. I went up, first, and saluted him, being followed by Omai, who kneeled and embraced his legs. He had prepared himself for this ceremony, by dressing himself in his very best fuit of clothes, and behaved with a great deal of respect

1777. August.

and

August.

and modesty. Nevertheless, very little notice was taken of him. Perhaps, envy had some share in producing this cold reception. He made the Chief a present of a large piece of red feathers, and about two or three yards of gold cloth; and I gave him a suit of fine linen, a gold-laced hat, some tools, and, what was of more value than all the other articles, a quantity of red feathers, and one of the bonnets in use at the Friendly Islands.

After the hurry of this vifit was over, the king, and the whole royal family, accompanied me on board, followed by feveral canoes, laden with all kind of provisions, in quantity fufficient to have ferved the companies of both ships for a week. Each of the family owned, or pretended to own, a part; fo that I had a prefent from every one of them; and every one of them had a feparate present in return from me; which was the great object in view. Soon after, the king's mother, who had not been present at the first interview, came on board, bringing with her a quantity of provisions and cloth, which she divided between me and Omai. For, although he was but little noticed, at first, by his countrymen, they no fooner gained the knowledge of his riches, than they began to court his friendship. I encouraged this as much as I could; for it was my wish to fix him with Otoo. As I intended to leave all my European animals at this island, I thought he would be able to give fome instruction about the management of them, and about their use. Belides, I knew and saw, that the farther he was from his native island, he would be the better respected. But, unfortunately, poor Omai rejected my advice, and conducted himself in so imprudent a manner, that he soon lost the friendship of Otoo, and of every other person of note in Otaheite. He affociated with none but vagabonds and strangers,

strangers, whose fole views were to plunder him. And, if I had not interfered, they would not have left him a fingle article worth the carrying from the island. This necessarily drew upon him the ill-will of the principal Chiefs; who found that they could not procure, from any one in the ships, such valuable presents as Omai bestowed on the lowest of the people, his companions.

As foon as we had dined, a party of us accompanied Otoo to Oparre, taking with us the poultry, with which we were to flock the island. They confisted of a peacock and hen (which Lord Besborough was so kind as to send me, for this purpose, a few days before I left London); a turkey cock and hen; one gander, and three geefe; a drake, and four ducks. All these I left at Oparre, in the possession of Otoo; and the geese and ducks began to breed, before we failed. We found there, a gander, which the natives told. us, was the same that Captain Wallis had given to Oberea ten years before; feveral goats; and the Spanish bull, whom they kept tied to a tree, near Otoo's house. I never faw a finer animal of his kind. He was now the property of Etary, and had been brought from Oheitepeha to this place, in order to be shipped for Bolabola. But it passes my comprehension, how they can contrive to carry him in one of their canoes. If we had not arrived, it would have been of little consequence who had the property of him, as, without a cow, he could be of no use; and none had been left with him. Though the natives told us, that there were cows on board the Spanish ships, and that they took them away with them, I cannot believe this; and should rather suppose, that they had died in the passage from Lima. The next day, I Monday 25. fent the three cows, that I had on board, to this bull; and

August.

the bull, which I had brought, the horse and mare, and sheep, I put ashore at Matavai.

Having thus disposed of these passengers, I found myself lightened of a very heavy burthen. The trouble and vexation that attended the bringing this living cargo thus far, is hardly to be conceived. But the satisfaction that I felt, in having been so fortunate as to fulfil his Majesty's humane design, in sending such valuable animals, to supply the wants of two worthy nations, sufficiently recompensed me for the many anxious hours I had passed, before this subordinate object of my voyage could be carried into execution.

As I intended to make fome flay here, we fet up the two observatories on Matavai Point. Adjoining to them, two tents were pitched, for the reception of a guard, and of such people as it might be necessary to leave on shore, in different departments. At this station, I intrusted the command to Mr. King; who, at the same time, attended the observations, for ascertaining the going of the time-keeper, and other purposes. During our stay, various necessary operations employed the crews of both ships. The Discovery's mainmast was carried ashore, and made as good as ever. Our sails and water-casks were repaired; the ships were caulked; and the rigging all overhauled. We also inspected all the bread that we had on board in casks; and had the satisfaction to find, that but little of it was damaged.

Tuesday 26.

On the 26th, I had a piece of ground cleared, for a garden, and planted it with feveral articles; very few of which, I believe, the natives will ever look after. Some melons, potatoes, and two pine-apple plants, were in a fair

way

way of fucceeding, before we left the place. I had brought, from the Friendly Islands, several shaddock trees. These I also planted here; and they can hardly fail of success, unless their growth should be checked by the same premature curiofity, which deftroyed a vine planted by the Spaniards at Oheitepeha. A number of the natives got together, to tafte the first fruit it bore; but, as the grapes were still four, they confidered it as little better than poison, and it was unanimously determined, to tread it under foot. In that state, Omai found it by chance, and was overjoyed at the discovery. For he had a full confidence, that, if he had but grapes, he could eafily make wine. Accordingly, he had feveral flips cut off from the tree, to carry away with him; and we pruned, and put in order, the remains of it. Probably, grown wife by Omai's inftructions, they may now fuffer the fruit to grow to perfection, and not pass so hasty a sentence upon it again.

We had not been eight and forty hours at anchor in Matavai Bay, before we were visited by all our old friends, whose names are recorded in the account of my last voyage. Not one of them came empty handed; so that we had more provisions than we knew what to do with. What was still more, we were under no apprehensions of exhausting the island, which presented to our eyes every mark of the most exuberant plenty, in every article of refreshment.

Soon after our arrival here, one of the natives, whom the Spaniards had carried with them to Lima, paid us a vifit; but, in his external appearance, he was not distinguishable from the rest of his countrymen. However, he had not forgot some Spanish words which he had acquired, though he pronounced them badly. Amongst them, the most frequent were, si Sennor; and, when a stranger was introduced

Vol. II. E

August.

to him, he did not fail to rife up and accost him, as well as he could.

We also found here, the young man whom we called Oedidee, but whose real name is Heete-heete. I had carried him from Ulietea in 1773, and brought him back in 1774; after he had vifited the Friendly Islands, New Zealand. Easter Island, and the Marqueses, and been on board my thip, in that extensive navigation, about feven months. Hewas, at least, as tenacious of his good breeding, as the man who had been at Lima; and yes, Sir, or if you pleafe, Sir, were as frequently repeated by him, as fi Sennor, was by the other. Heete-heete, who is a native of Bolabola, had arrived in Otaheite, about three months before, with no other intention, that we could learn, than to gratify his curiofity, or, perhaps, some other favourite passion; which are, very often, the only objects of the pursuit of other travelling gentlemen. It was evident, however, that he preferred the modes, and even garb, of his countrymen, to ours. For, though I gave him fome clothes, which our Admiralty Board had been pleased to fend for his use (to which I added a cheft of tools, and a few other articles, as a prefent from myfelf), he declined wearing them, after a few days. This inflance, and that of the person who had been at Lima, may be urged as a proof of the firong propenfity natural to man, of returning to habits acquired at an early age, and only interrupted by accident. And, perhaps, it may be concluded, that even Omai, who had imbibed almost the whole English manners, will, in a very thort time after our leaving him, like Oedidee, and the vifiter of Lima, return to his own native garments.

Wednes. 27. In the morning of the 27th, a man came from Oheitepeha, and told us, that two Spanish ships had anchored in

that bay the night before; and, in confirmation of this intelligence, he produced a piece of coarse blue cloth, which, he faid, he got out of one of the ships; and which, indeed, to appearance, was almost quite new. He added, that Mateema was in one of the ships; and that they were to come down to Matavai in a day or two. Some other circumstances which he mentioned, with the foregoing ones, gave the flory fo much the air of truth, that I dispatched Lieutenant Williamson in a boat, to look into Oheitepeha bay; and, in the mean time, I put the ships into a proper posture of defence. For, though England and Spain were in peace when I left Europe, for aught I knew, a different fcene might, by this time, have opened. However, on farther inquiry, we had reason to think that the fellow, who brought the intelligence, had imposed upon us; and this was put beyond all doubt, when Mr. Williamson returned next day; Thursday 28. who made his report to me, that he had been at Oheitepeha, and found that no ships were there now, and that none had been there since we left it. The people of this part of the island, where we now were, indeed, told us, from the beginning, that it was a fiction invented by those of Tiaraboo. But what view they could have, we were at a loss to conceive, unless they supposed, that the report would have some effect in making us quit the island, and, by that means, deprive the people of Otaheite-nooe of the advantages they might reap from our ships continuing there; the inhabitants of the two parts of the island being inveterate enemies to each other.

From the time of our arrival at Matavai, the weather had Friday 296 been very unfettled, with more or less rain every day, till the 29th; before which we were not able to get equal altitudes of the fun for afcertaining the going of the timekeeper.

keeper. The fame cause also retarded the caulking, and other necessary repairs of the ships.

In the evening of this day, the natives made a precipitate retreat, both from on board the ships, and from our station on shore. For what reason, we could not, at first, learn; though, in general, we gueffed it arose from their knowing that fome theft had been committed, and apprehending punishment on that account. At length, I understood what had happened. One of the furgeon's mates had been in the country to purchase curiofities, and had taken with him four hatchets for that purpose. Having employed one of the natives to carry them for him, the fellow took an opportunity to run off with fo valuable a prize. This was the cause of the sudden flight, in which Otoo himself, and his whole family, had joined; and it was with difficulty that I stopped them, after following them two or three miles. As I had resolved to take no measures for the recovery of the hatchets, in order to put my people upon their guard against such negligence for the future, I found no difficulty in bringing the natives back, and in restoring every thing to its usual tranquillity.

Saturday 30. Hitherto, the attention of Otoo and his people had been confined to us; but, next morning, a new scene of business opened, by the arrival of some messengers from Eimeo. or (as it is much oftener called by the natives) Morea \*, with intelligence, that the people in that island were in arms: and that Otoo's partizans there had been worsted, and obliged to retreat to the mountains. The quarrel between the two islands, which commenced in 1774, as mentioned in

<sup>\*</sup> Morea, according to Dr. Forster, is a district in Eimeo. See his Observations, p. 217.

the account of my last voyage, had, it seems, partly subfisted ever since. The formidable armament which I saw, at that time, and described †, had sailed soon after I then lest Otaheite; but the malcontents of Eimeo had made so stout a resistance, that the sleet had returned without effecting much; and now another expedition was necessary. August.

On the arrival of these messengers, all the Chiefs, who happened to be at Matavai, affembled at Otoo's house, where I actually was at the time, and had the honour to be admitted into their council. One of the messengers opened the business of the assembly, in a speech of considerable length. But I understood little of it, besides its general purport, which was to explain the fituation of affairs in Eimeo; and to excite the affembled Chiefs of Otaheite to arm on the occasion. This opinion was combated by others who were against commencing hostilities; and the debate was carried on with great order; no more than one man fpeaking at a time. At last, they became very noify, and I expected that our meeting would have ended like a Polish diet. But the contending great men cooled as fast as they grew warm, and order was foon reftored. At length, the party for war prevailed; and it was determined, that a strong force should be sent to assist their friends in Eimeo. But this resolution was far from being unanimous. Otoo, during the whole debate, remained filent; except that, now and then, he addressed a word or two to the speakers. Those of the council, who were for profecuting the war, applied to me for my affiftance; and all of them wanted to know what part I would take. Omai was fent for to be my interpreter; but, as he could not be found, I was obliged to speak for myself, and told them, as well as I could, that as

innivr



I was not thoroughly acquainted with the dispute, and as the people of Eimeo had never offended me, I could not think myself at liberty to engage in hostilities against them. With this declaration they either were, or seemed, satisfied. The assembly then broke up; but, before I left them, Otoo desired me to come to him in the asternoon, and to bring Omai with me.

Accordingly, a party of us waited upon him at the appointed time; and we were conducted by him to his father, in whose presence the dispute with Eimeo was again talked over. Being very desirous of devising some method to bring about an accommodation, I founded the old Chief on that head. But we found him deaf to any fuch propolal, and fully determined to profecute the war. He repeated the folicitations which I had already refifted, about giving them my affiftance. On our inquiring into the cause of the war, we were told, that, fome years ago, a brother of Waheadooa, of Tieraboo, was fent to Eimeo, at the request of Maheine, a popular Chief of that island, to be their king; but that he had not been there a week before Maheine, having caused him to be killed, set up for himself, in opposition to Tierataboonooe, his fifter's fon, who became the lawful heir; or elfe had been pitched upon, by the people of Otaheite, to fucceed to the government on the death of the other.

Towha, who is a relation of Otoo, and Chief of the district of Tettaha, a man of much weight in the island, and who had been Commander in Chief of the armament fitted out against Eimeo in 1774, happened not to be at Matavai at this time; and, consequently, was not present at any of these consultations. It, however, appeared that he was no stranger to what

what was transacted; and that he entered with more spirit into the affair than any other Chief. For, early in the morning of the 1st of September, a messenger arrived from him to acquaint Otoo, that he had killed a man to be facrificed to the Eatooa, to implore the assistance of the God against Eimeo. This act of worship was to be performed at the great Morai at Attahooroo; and Otoo's presence, it seems, was absolutely necessary on that solemn occasion.

That the offering of human facrifices is part of the religious inflitutions of this island, had been mentioned by Monf. de Bougainville, on the authority of the native whom he carried with him to France. During my last visit to Otaheite, and while I had opportunities of conversing with Omai on the subject, I had fatisfied myself, that there was too much reason to admit, that such a practice, however inconfiftent with the general humanity of the people, was here adopted. But as this was one of those extraordinary facts, about which many are apt to retain doubts, unless the relater himself has had ocular proof to confirm what he had heard from others, I thought this a good opportunity of obtaining the highest evidence of its certainty, by being prefent myfelf at the folemnity; and, accordingly, proposed to Otoo that I might be allowed to accompany him. To this he readily confented; and we immediately fet out in my boat, with my old friend Potatou, Mr. Anderson, and Mr. Webber; Omai following in a canoe.

In our way we landed upon a little island, which lies off Tettaha, where we found Towha and his retinue. After fome little conversation between the two Chiefs, on the subject of the war, Towha addressed himself to me, asking my assistance. When I excused myself, he seemed angry; think-

ing it strange, that I, who had always declared myself to be the friend of their island, would not now go and fight against its enemies. Before we parted, he gave to Otoo two or three red feathers, tied up in a tust; and a lean halfstarved dog was put into a canoe that was to accompany us. We then embarked again, taking on board a priest who was to assist at the solemnity.

As foon as we landed at Attahooroo, which was about two o'clock in the afternoon, Otoo expressed his desire that the feamen might be ordered to remain in the boat; and that Mr. Anderson, Mr. Webber, and myself, might take off our hats, as foon as we should come to the morai, to which we immediately proceeded, attended by a great many men, and fome boys; but not one woman. We found four priefts, and their attendants, or affiftants, waiting for us. The dead body, or facrifice, was in a fmall canoe that lay on the beach, and partly in the wash of the sea, fronting the morai. Two of the priefts, with fome of their attendants, were fitting by the canoe; the others at the morai. Our company flopped about twenty or thirty paces from the priests. Here Otoo placed himself; we, and a few others flanding by him; while the bulk of the people remained at a greater distance.

The ceremonies now began. One of the priest's attendants brought a young plantain-tree, and laid it down before Otoo. Another approached with a small tust of red seathers, twisted on some sibres of the cocoa-nut husk, with which he touched one of the king's feet, and then retired with it to his companions. One of the priests, seated at the morai, facing those who were upon the beach, now began a long prayer; and, at certain times, sent down young plan-

tain trees, which were laid upon the facrifice. During this prayer, a man, who flood by the officiating prieft, held in his hands two bundles, feemingly of cloth. In one of them, as we afterward found, was the royal maro; and the other, if I may be allowed the expression, was the ark of the Eatooa. As foon as the prayer was ended, the priests at the morai, with their attendants, went and fat down by those upon the beach, carrying with them the two bundles. Here they renewed their prayers; during which the plantaintrees were taken, one by one, at different times, from off the facrifice; which was partly wrapped up in cocoa leaves and small branches. It was now taken out of the canoe, and laid upon the beach, with the feet to the fea. The priests placed themselves around it, some sitting and others standing; and one, or more of them, repeated fentences for about ten minutes. The dead body was now uncovered, by removing the leaves and branches, and laid in a parallel direction with the fea-shore. One of the priests then, standing at the feet of it, pronounced a long prayer, in which he was, at times, joined by the others; each holding in his hand a tuft of red feathers. In the course of this prayer, fome hair was pulled off the head of the facrifice, and the left eye taken out; both which were presented to Otoo, wrapped up in a green leaf. He did not, however touch it; but gave, to the man who presented it, the tuft of feathers, which he had received from Towha. This, with the hair and eye, was carried back to the priests. Soon after, Otoo fent to them another piece of feathers, which he had given me in the morning to keep in my pocket. During some part of this last ceremony, a king-fisher making a noise in the trees, Otoo turned to me, faying, " That is the Eatooa;" and feemed to look upon it to be a good omen.

September.

The body was then carried a little way, with its head toward the morai, and laid under a tree; near which were fixed three broad thin pieces of wood, differently, but rudely, carved. The bundles of cloth were laid on a part of the morai; and the tufts of red feathers were placed at the feet of the facrifice; round which the priefts took their flations; and we were now allowed to go as near as we pleased. He who feemed to be the chief priest fat at a small distance, and fpoke for a quarter of an hour, but with different tones and gestures; so that he seemed often to exposulate with the dead person, to whom he constantly addressed himself; and, fometimes, asked several questions, seemingly with refpect to the propriety of his having been killed. At other times, he made feveral demands, as if the deceafed either now had power himself, or interest with the Divinity, to engage him to comply with fuch requests. Amongst which, we understood, he asked him to deliver Eimeo, Maheine its chief, the hogs, women, and other things of the island, into their hands; which was, indeed, the express intention of the facrifice. He then chanted a prayer, which lasted near half an hour, in a whining, melancholy tone, accompanied by two other priefts; and in which Potatou, and fome others, joined. In the course of this prayer, some more hair was plucked by a priest from the head of the corpse, and put upon one of the bundles. After this, the chief priest prayed alone, holding in his hand the feathers which came from Towha. When he had finished, he gave them to another, who prayed in like manner. Then all the tufts of feathers were laid upon the bundles of cloth; which closed the ceremony at this place.

The corpse was then carried up to the most conspicuous part of the morai, with the feathers, the two bundles of

cloth, and the drums; the last of which beat slowly. The feathers and bundles were laid against the pile of stones, and the corpfe at the foot of them. The priests having again feated themselves round it, renewed their prayers; while fome of their attendants dug a hole about two feet deep, into which they threw the unhappy victim, and covered it over with earth and stones. While they were putting him into the grave, a boy fqueaked aloud, and Omai faid to me, that it was the Eatooa. During this time, a fire having been made, the dog, before mentioned, was produced, and killed, by twifting his neck, and fuffocating him. The hair was finged off, and the entrails taken out, and thrown into the fire, where they were left to confume. But the heart, liver, and kidneys were only roafted, by being laid on hot stones for a few minutes; and the body of the dog, after being befmeared with the blood, which had been collected into a cocoa-nut shell, and dried over the fire, was, with the liver, &c. carried and laid down before the priests. who fat praying, round the grave. They continued their ejaculations over the dog, for some time, while two men, at intervals, beat on two drums very loud; and a boy fcreamed, as before, in a loud, shrill voice, three different times. This, as we were told, was to invite the Eatooa to feaft on the banquet that they had prepared for him. As foon as the priefts had ended their prayers, the carcafe of the dog, with what belonged to it, were laid on a whatta, or scaffold, about fix feet high, that flood close by, on which lay the remains of two other dogs, and of two pigs, which had lately been facrificed, and, at this time, emitted an intolerable stench. This kept us at a greater distance, than would, otherwise, have been required of us. For, after the victim was removed from the fea-fide toward the morai, we were allowed F 2

allowed to approach as near as we pleafed. Indeed, after that, neither feriousness nor attention were much observed by the spectators. When the dog was put upon the whatta, the priests and attendants gave a kind of shout, which closed the ceremonies for the present. The day being now also closed, we were conducted to a house belonging to Potatou, where we were entertained, and lodged for the night. We had been told, that the religious rites were to be renewed in the morning; and I would not leave the place, while any thing remained to be seen.

Tuefday 2.

Being unwilling to lose any part of the solemnity, some of us repaired to the scene of action pretty early, but found nothing going forward. However, soon after, a pig was facrificed, and laid upon the same whatta with the others. About eight o'clock, Otoo took us again to the morai, where the priests, and a great number of men, were, by this time, assembled. The two bundles occupied the place in which we had seen them deposited the preceding evening; the two drums stood in the front of the morai, but somewhat nearer it than before; and the priests were beyond them. Otoo placed himself between the two drums, and desired me to stand by him.

The ceremony began, as usual, with bringing a young plantain-tree, and laying it down at the king's feet. After this a prayer was repeated by the priests, who held in their hands several tusts of red feathers, and also a plume of ostrich feathers, which I had given to Otoo on my first arrival, and had been consecrated to this use. When the priests had made an end of the prayer, they changed their station, placing themselves between us and the morai; and one of them, the same person who had acted the principal

part

part the day before, began another prayer, which lasted about half an hour. During the continuance of this, the tusts of feathers were, one by one, carried and laid upon the ark of the Eatooa.

September.

Some little time after, four pigs were produced; one of which was immediately killed; and the others were taken to a fly, hard by, probably referved for some future occafion of facrifice. One of the bundles was now untied; and it was found, as I have before observed, to contain the maro, with which these people invest their kings; and which feems to answer, in some degree, to the European ensigns of royalty. It was carefully taken out of the cloth, in which it had been wrapped up, and fpread, at full length, upon the ground before the priefts. It is a girdle, about five yards long, and fifteen inches broad; and, from its name, feems to be put on in the fame manner as is the common maro, or piece of cloth, used, by these people, to wrap round the waift. It was ornamented with red and yellow feathers; but mostly with the latter, taken from a dove found upon the island. The one end was bordered with eight pieces, each about the fize and shape of a horse-shoe, having their edges fringed with black feathers. The other end was forked, and the points were of different lengths. The feathers were in fquare compartments, ranged in two rows, and, otherwise, so disposed as to produce a pleasing effect. They had been first pasted or fixed upon some of their own country cloth; and then fewed to the upper end of the pendant which Captain Wallis had displayed, and left flying ashore, the first time that he landed at Matavai. This was what they told us; and we had no reason to doubt it, as we could eafily trace the remains of an English pendant. About fix or eight inches fquare of the maro was unornamented;

mented; there being no feathers upon that space, except a few that had been sent by Waheadooa, as already mentioned. The priests made a long prayer, relative to this part of the ceremony; and, if I mistook not, they called it the prayer of the maro. When it was finished, the badge of royalty was carefully folded up, put into the cloth, and deposited again upon the morai.

The other bundle, which I have diffinguished by the name of the ark, was next opened, at one end. But we were not allowed to go near enough to examine its mysterious contents. The information we received was, that the Eatooa, to whom they had been facrificing, and whose name is Ooro, was concealed in it; or rather, what is supposed to represent him. This facred repository is made of the twisted fibres of the husk of the cocoa-nut, shaped somewhat like a large sid, or sugar-loaf; that is, roundish, with one end much thicker than the other. We had, very often, got small ones from different people, but never knew their use before.

By this time, the pig, that had been killed, was cleaned, and the entrails taken out. These happened to have a considerable share of those convulsive motions, which often appear, in different parts, after an animal is killed; and this was considered by the spectators as a very favourable omen to the expedition, on account of which the facrisces had been offered. After being exposed for some time, that those who chose, might examine their appearances, the entrails were carried to the priests, and laid down before them. While one of their number prayed, another inspected the entrails more narrowly, and kept turning them gently with a stick. When they had been sufficiently examined, they were thrown into the fire, and left to consume.

fume. The facrificed pig, and its liver, &c. were now put upon the whatta, where the dog had been deposited the day before; and then all the feathers, except the offrich plume, were inclosed with the Eatoga, in the ark; and the solemnity finally closed.

September.

Four double canoes lay upon the beach, before the place of facrifice, all the morning. On the fore-part of each of these, was fixed a small platform, covered with palm-leaves, tied in mysterious knots; and this also is called a morai. Some cocoa-nuts, plantains, pieces of bread-fruit, sish, and other things, lay upon each of these naval morais. We were told, that they belonged to the Eatooa; and that they were to attend the sleet designed to go against Eimeo.

The unhappy victim, offered to the object of their worship upon this occasion, seemed to be a middle-aged man; and, as we were told, was a towtow; that is, one of the lowest class of the people. But, after all my inquiries, I could not learn, that he had been pitched upon, on account of any particular crime, committed by him, meriting death. It is certain, however, that they generally make choice of fuch guilty persons for their facrifices; or else of common, low, fellows, who firoll about, from place to place, and from island to island, without having any fixed abode, or any visible way of getting an honest livelihood; of which description of men, enough are to be met with at these islands. Having had an opportunity of examining the appearance of the body of the poor fufferer, now offered up, I could observe, that it was bloody about the head and face, and a good deal bruised upon the right temple; which marked the manner of his being killed. And we were told, that he had been privately knocked on the head with a flone,

Those who are devoted to fuffer, in order to perform this bloody act of worship, are never apprized of their fate, till the blow is given that puts an end to their existence. Whenever any one of the great Chiefs thinks a human facrifice necessary, on any particular emergency, he pitches upon the victim. Some of his trufty fervants are then fent, who fall upon him fuddenly, and put him to death with a club, or by stoning him. The king is next acquainted with it, whose presence, at the solemn rites that follow, is, as I was told, absolutely necessary; and, indeed, on the present occasion, we could observe, that Otoo bore a principal part. The folemnity itself is called Poore Eree, or Chief's Prayer; and the victim, who is offered up, Taata-taboo, or confecrated man. This is the only inflance where we have heard the word tabos used at this island, where it seems to have the fame mysterious fignification as at Tonga; though it is there applied to all cases where things are not to be touched. But at Otaheite, the word raa ferves the fame purpose, and is full as extensive in its meaning.

The morai (which, undoubtedly, is a place of worship, facrifice, and burial, at the same time), where the facrifice was now offered, is that where the supreme Chief of the whole island, is always buried, and is appropriated to his family, and some of the principal people. It differs little from the common ones, except in extent. Its principal part, is a large, oblong pile of stones, lying loosely upon each other, about twelve or fourteen feet high, contracted towards the top, with a square area, on each side, loosely paved with pebble stones, under which the bones of the Chiefs are buried. At a little distance from the end nearest the sea, is the place where the sacrifices are offered; which, for a considerable extent, is also loosely paved.

There is here a very large scaffold, or whatta, on which the offerings of fruits, and other vegetables, are laid. But the animals are deposited on a smaller one, already mentioned, and the human facrifices are buried under different parts of the pavement. There are feveral other reliques which ignorant fuperflition had scattered about this place; such as small stones, raised in different parts of the pavement; some with bits of cloth tied round them; others covered with it; and upon the fide of the large pile, which fronts the area, are placed a great many pieces of carved wood, which are fupposed to be sometimes the residence of their divinities, and, confequently, held facred. But one place, more particular than the rest, is a heap of stones, at one end of the large whatta, before which the facrifice was offered, with a kind of platform at one fide. On this are laid the sculls of all the human facrifices, which are taken up after they have been feveral months under ground. Just above them, are placed a great number of the pieces of wood; and it was also here, where the maro, and the other bundle, supposed to contain the god Ooro (and which I call the ark), were laid, during the ceremony; a circumstance which denotes its agreement with the altar of other nations.

It is much to be regretted, that a practice so horrid in its own nature, and so destructive of that inviolable right of self-preservation, which every one is born with, should be found still existing; and (such is the power of superstition to counteract the first principles of humanity!) existing amongst a people, in many other respects, emerged from the brutal manners of savage life. What is still worse, it is probable, that these bloody rites of worship are prevalent throughout all the wide extended islands of the Pacific Ocean. The similarity of customs and language, which Vol. II.

our late voyages have enabled us to trace, between the most distant of these islands, makes it not unlikely, that some of the more important articles of their religious inflitutions should agree. And, indeed, we had the most authentic information, that human facrifices continue to be offered at the Friendly Islands. When I described the Natche at Tongataboo, I mentioned that, on the approaching fequel of that festival, we had been told, that ten men were to be facrificed. This may give us an idea of the extent of this religious massacre, in that island. And though we should suppose, that never more than one person is facrificed, on any fingle occasion, at Otaheite, it is more than probable, that these occasions happen so frequently, as to make a shocking waste of the human race; for I counted no less than fortynine skulls, of former victims, lying before the morai, where we faw one more added to the number. And as none of those skulls had, as yet, suffered any considerable change from the weather, it may hence be inferred, that no great length of time had elapfed, fince, at least, this confiderable number of unhappy wretches had been offered upon this altar of blood.

The custom, though no consideration can make it cease to be abominable, might be thought less detrimental, in some respects, if it served to impress any awe for the divinity, or reverence for religion, upon the minds of the multitude. But this is so far from being the case, that though a great number of people had assembled at the morai, on this occasion, they did not seem to shew any proper reverence for what was doing, or saying, during the celebration of the rites. And Omai happening to arrive, after they had begun, many of the spectators slocked round him, and were engaged, the remainder of the time, in making him relate

relate some of his adventures, which they liftened to with great attention, regardless of the solemn offices performing by their priefts. Indeed, the priefts themselves, except the one who chiefly repeated the prayers, either from their being familiarized to fuch objects, or from want of confidence in the efficacy of their institutions, observed very little of that folemnity, which is necessary to give to religious performances their due weight. Their drefs was only an ordinary one; they converfed together, without fcruple; and the only attempt made by them to preferve any appearance of decency, was by exerting their authority, to prevent the people from coming upon the very fpot where the ceremonies were performed; and to fuffer us, as strangers, to advance a little forward. They were, however, very candid in their answers to any questions that were put to them, concerning the inflitution. And, particularly, on being asked, what the intention of it was? They said, that it was an old custom, and was agreeable to their god, who delighted in, or, in other words, came and fed upon the facrifices; in confequence of which, he complied with their petitions. Upon its being objected, that he could not feed on these, as he was neither seen to do it, nor were the bodies of the animals quickly confumed, and that as to the human victim, they prevented his feeding on him, by burying him. But to all this they answered, that he came in the night, but invisibly; and fed only on the foul, or immaterial part, which, according to their doctrine, remains about the place of facrifice, until the body of the victim be entirely wasted by putrefaction.

It were much to be wished, that this deluded people may learn to entertain the same horror of murdering their fellow-creatures, in order to furnish such an invisible banquet

to their god, as they now have of feeding, corporeally, on human flesh themselves. And, yet, we have great reason to believe, that there was a time when they were cannibals. We were told (and indeed partly saw it), that it is a necessary ceremony, when a poor wretch is facrificed, for the priest to take out the left eye. This he presents to the king, holding it to his mouth, which he desires him to open; but, instead of putting it in, immediately withdraws it. This they call "eating the man," or "food for the Chief;" and, perhaps, we may observe here some traces of former times, when the dead body was really feasted upon.

But not to infift upon this; it is certain, that human facrifices are not the only barbarous custom we find still prevailing amongst this benevolent, humane people. For, besides cutting out the jaw-bones of their enemies stain in battle, which they carry about as trophies, they, in some measure, offer their bodies as a facrifice to the Eatooa. Soon after a battle, in which they have been victors, they collect all the dead that have fallen into their hands, and bring them to the morai, where, with a great deal of ceremony, they dig a hole, and bury them all in it, as so many offerings to the gods; but their sculls are never after taken up.

Their own great Chiefs, that fall in battle, are treated in a different manner. We were informed, that their late king Tootaha, Tubourai-tamaide, and another Chief, who fell with them in the battle, fought with those of Tiaraboo, and were brought to this morai, at Attahooroo. There their bowels were cut out by the priests, before the great altar; and the bodies afterward buried in three different places, which were pointed out to us, in the great pile of stones, that compose the most conspicuous part of this morai. And their common men, who also fell in this battle, were all

buried in one hole, at the foot of the pile. This, Omai, who was present, told me, was done the day after the battle, with much pomp and ceremony, and in the midst of a great concourse of people, as a thanksgiving offering to the Eatooa, for the victory they had obtained; while the vanquished had taken refuge in the mountains. There they remained a week, or ten days, till the fury of the victors was over, and a treaty set on foot, by which it was agreed, that Otoo should be declared king of the whole island; and the solemnity of investing him with the maro, was performed at the same morai, with great pomp, in the presence of all the principal men of the country.

of the still the construction of the story

delineral and the land of the second of the

September.

## CHAP. III.

Conference with Towha.—Heevas described.—Omai and Oedidee give Dinners.—Fireworks exhibited.—A remarkable Present of Cloth.—Manner of preserving the Body of a dead Chief.— Another human Sacrifice.—Riding on Horseback.—Otoo's Attention to supply Provisions, and prevent Thefts.—Animals given to him.—Etary, and the Deputies of a Chief, have Audiences.—A Mock-fight of Two War Canoes.—Naval Strength of these Islands.—Manner of conducting a War.

\$777. September.

Tuesday 2.

HE close of the very singular scene, exhibited at the morai, which I have faithfully described in the last Chapter, leaving us no other business in Attahooroo, we embarked about noon, in order to return to Matavai; and, in our way, visited Towha, who had remained on the little island, where we met him the day before. Some conversation passed between Otoo and him, on the present posture of public affairs; and then the latter solicited me, once more, to join them in their war against Eimeo. By my positive refusal I entirely lost the good graces of this Chief.

Before we parted, he asked us, if the solemnity, at which we had been present, answered our expectations; what opinion we had of its efficacy; and whether we performed such acts of worship in our own country? During the celebration of the horrid ceremony, we had preserved a profound

filence;

filence; but as foon as it was closed, had made no scruple in expressing our sentiments very freely about it, to Otoo, and those who attended him; of course, therefore, I did not conceal my deteftation of it, in this conversation with Towha. Befides the cruelty of the bloody custom, I strongly urged the unreasonableness of it; telling the Chief, that fuch a facrifice, far from making the Eatooa propitious to their nation, as they ignorantly believed, would be the means of drawing down his vengeance; and that, from this very circumstance, I took upon me to judge, that their intended expedition against Maheine would be unsuccessful. This was venturing pretty far upon conjecture; but still, I thought, that there was little danger of being mistaken. For I found, that there were three parties in the island, with regard to this war; one extremely violent for it; another perfectly indifferent about the matter; and the third openly declaring themselves friends to Maheine, and his cause. Under these circumstances, of disunion distracting their councils, it was not likely that fuch a plan of military operations would be fettled, as could infure even a probability of fuccess. In conveying our fentiments to Towha, on the subject of the late sacrifice, Omai was made use of as our interpreter; and he entered into our arguments with fo much spirit, that the Chief seemed to be in great wrath; especially when he was told, that if he had put a man to death in England, as he had done here, his rank would not have protected him from being hanged for it. Upon this, he exclaimed, maeno! maeno! [vile! vile!] and would not hear another word. During this debate, many of the natives were present, chiefly the attendants and fervants of Towna himself; and when Omai began to explain the punishment that would be inflicted in England, 3

England, upon the greatest man, if he killed the meanest servant, they seemed to listen with great attention; and were, probably, of a different opinion from that of their master, on this subject.

After leaving Towha, we proceeded to Oparre, where Otoo pressed us to spend the night. We landed in the evening; and, on our road to his house, had an opportunity of observing in what manner these people amuse themselves, in their private beevas. About a hundred of them were found fitting in a house; and in the midst of them were two women, with an old man behind each of them, beating very gently upon a drum; and the women, at intervals, finging in a fofter manner, than I ever heard at their other diver-The affembly liftened with great attention; and were, feemingly, almost absorbed in the pleasure the music gave them; for few took any notice of us, and the performers never once stopped. It was almost dark before we reached Otoo's house, where we were entertained with one of their public beevas, or plays, in which his three fifters appeared as the principal characters. This was what they call a beeva raa, which is of fuch a nature, that no body is to enter the house or area, where it is exhibited. When the royal fifters are the performers, this is always the cafe. Their drefs, on this occasion, was truly picturefque and elegant; and they acquitted themselves, in their parts, in a very distinguished manner; though some comic interludes, performed by four men, feemed to yield greater pleasure to the audience, which was numerous. The next morning we proceeded to Matavai, leaving Otoo at Oparre; but his mother, fifters, and feveral other women, attended me on board, and Otoo himfelf followed foon after.

Wednes. 3.

While

While Otoo and I were absent from the ships, they had been but sparingly supplied with fruit, and had few visiters. After our return, we again overflowed with provisions, and with company.

On the 4th, a party of us dined ashore with Omai, who Thursday 4gave excellent fare, confifting of fish, fowls, pork, and puddings. After dinner, I attended Otoo, who had been one of the party, back to his house, where I found all his servants very bufy, getting a quantity of provisions ready for me Amongst other articles, there was a large hog, which they killed in my presence. The entrails were divided into eleven portions, in fuch a manner, that each of them contained a bit of every thing. These portions were distributed to the fervants, and fome dreffed theirs in the fame oven with the hog, while others carried off, undreffed, what had come to their share. There was also a large pudding, the whole process in making which, I faw. It was composed of breadfruit, ripe plantains, taro, and palm or pandanus nuts, each rasped, scraped, or beat up fine, and baked by itself. A quantity of juice, expressed from cocoa-nut kernels, was put into a large tray, or wooden veffel. The other articles, hot from the oven, were deposited in this vessel; and a few hot stones were also put in, to make the contents simmer. Three or four men made use of sticks to stir the several ingredients, till they were incorporated one with another, and the juice of the cocoa-nut was turned to oil; fo that the whole mass, at last, became of the consistency of a hastypudding. Some of these puddings are excellent; and few that we make in England equal them. I feldom, or never, dined without one, when I could get it, which was not always the cafe. Otoo's hog being baked, and the pudding, which I have described, being made, they, together with VOL. II. two

two living hogs, and a quantity of bread-fruit, and cocoanuts, were put into a canoe, and fent on board my ship, followed by myself, and all the royal family.

Friday 5.

The following evening, a young ram, of the Cape breed, that had been lambed, and, with great care, brought up on board the ship, was killed by a dog. Incidents are of more or less consequence, as connected with situation. In our present situation, desirous as I was to propagate this useful race, amongst these islands, the loss of the ram was a serious misfortune; as it was the only one I had of that breed; and I had only one of the English breed left.

Sunday 7.

In the evening of the 7th, we played off some sireworks before a great concourse of people. Some were highly entertained with the exhibition; but by far the greater number of spectators were terribly frightened; insomuch, that it was with difficulty we could prevail upon them to keep together, to see the end of the shew. A table-rocket was the last. It slew off the table, and dispersed the whole crowd in a moment; even the most resolute among them sled with precipitation.

Monday 8.

The next day, a party of us dined with our former shipmate, Oedidee, on sish and pork. The hog weighed about thirty pounds; and it may be worth mentioning, that it was alive, dressed, and brought upon the table, within the hour. We had but just dined, when Otoo came, and asked me, if my belly was full? On my answering in the assirmative, he said, "Then, come along with me." I, accordingly, went with him to his sather's, where I sound some people employed in dressing two girls with a prodigious quantity of sine cloth, after a very singular fashion. The one end of each piece of cloth, of which there were a good many, was held up over the heads of the girls, while the remainder was wrapped round their bodies, under the arm-pits. Then the upper ends were let fall, and hung down in folds to the ground, over the other, so as to bear some refemblance to a circular hoop-petticoat. Afterward, round the outfide of all, were wrapped feveral pieces of differently coloured cloth, which confiderably increased the fize; so that it was not less than five or fix yards in circuit, and the weight of this fingular attire was as much as the poor girls could fupport. To each were hung two taames, or breaft-plates, by way of enriching the whole, and giving it a picture que appearance. Thus equipped, they were conducted on board the ship, together with feveral hogs, and a quantity of fruit, which, with the cloth, was a prefent to me from Otoo's father. Persons, of either sex, dressed in this manner, are called atee; but, I believe, it is never practifed, except when large presents of cloth are to be made. At least, I never faw it practifed upon any other occasion; nor, indeed, had I ever fuch a present before; but both Captain Clerke and I had cloth given to us afterward, thus wrapped round the bearers. The next day, I had a present of five hogs, and Tuesday 9. fome fruit, from Otoo; and one hog, and fome fruit, from each of his fifters. Nor were other provisions wanting. For two or three days, great quantities of mackerel had been caught by the natives, within the reef, in feines; fome of which they brought to the ships and tents, and sold.

Otoo was not more attentive to supply our wants, by a fuccession of presents, than he was to contribute to our amusement, by a succession of diversions. A party of us having gone down to Oparre, on the 10th, he treated us Wednes. 10. with what may be called a play. His three fifters were the actreffes; and the dreffes, that they appeared in, were new

and elegant; that is, more so than we had usually met with at any of these islands. But the principal object I had in view, this day, in going to Oparre, was to take a view of an embalmed corpfe, which some of our gentlemen had happened to meet with at that place, near the residence of Otoo. On inquiry, I found it to be the remains of Tee, a Chief well known to me, when I was at this island, during my last voyage. It was lying in a toopapaoo, more elegantly constructed than their common ones, and in all respects similar to that lately feen by us at Oheitepeha, in which the remains of Waheadooa are deposited, embalmed in the same manner. When we arrived at the place, the body was under cover, and wrapped up in cloth, within the toopapaoo; but, at my defire, the man who had the care of it, brought it out, and laid it upon a kind of bier, in fuch a manner, that we had as full a view of it as we could wish; but we were not allowed to go within the pales that inclosed the toopapaoo. After he had thus exhibited the corpse, he hung the place with mats and cloth, fo disposed as to produce a very pretty effect. We found the body not only entire in every part; but, what furprized us much more, was, that putrefaction feemed fcarcely to be begun, as there was not the least disagreeable fmell proceeding from it; though the climate is one of the hottest, and Tee had been dead above four months. The only remarkable alteration that had happened, was a shrinking of the mufcular parts and eyes; but the hair and nails were in their original flate, and flill adhered firmly; and the feveral joints were quite pliable, or in that kind of relaxed flate which happens to persons who faint suddenly. Such were Mr. Anderson's remarks to me, who also told me, that, on his inquiring into the method of effecting this prefervation of their dead bodies, he had been informed, that, foon

foon after their death, they are difembowelled, by drawing the intestines, and other viscera, out at the anus; and the whole cavity is then filled or fluffed with cloth, introduced through the same part; that when any moisture appeared on the skin, it was carefully dried up, and the bodies afterward rubbed all over, with a large quantity of perfumed cocoa-nut oil; which, being frequently repeated, preferved them a great many months; but that, at last, they gradually moulder away. This was the information Mr. Anderfon received; for my own part, I could not learn any more about their mode of operation, than what Omai told me, who faid, that they made use of the juice of a plant which grows amongst the mountains; of cocoa-nut oil; and of frequent washing with sea-water. I was also told, that the bodies of all their great men, who die a natural death, are preserved in this manner; and that they expose them to public view for a very confiderable time after. At first, they are laid out every day, when it does not rain; afterward, the intervals become greater and greater; and, at last, they are feldom to be feen.

In the evening, we returned from Oparre, where we left Otoo, and all the royal family; and I faw none of them till the 12th; when all, but the Chief himself, paid me a visit. Friday 12. He, as they told me, was gone to Attahooroo, to affift, this day, at another human facrifice, which the Chief of Tiaraboo had fent thither to be offered up at the morai. This fecond instance, within the course of a few days, was too melancholy a proof, how numerous the victims of this bloody superstition are amongst this humane people. I would have been prefent at this facrifice too, had I known of it in time; for, now, it was too late. From the very same cause, I missed being present at a public transaction,

which had passed at Oparre the preceding day, when Otoo, with all the solemnities observed on such occasions, restored to the friends and sollowers of the late king Tootaha, the lands and possessions, which had been withheld from them ever since his death. Probably, the new sacrifice was the concluding ceremony of what may be called the reversal of attainder.

Saturday 13. Sunday 14.

The following evening, Otoo returned from exercifing this most disagreeable of all his duties as sovereign; and, the next day, being now honoured with his company, Captain Clerke and I, mounted on horfeback, took a ride round the plain of Matavai, to the very great furprize of a great train of people who attended on the occasion, gazing upon us, with as much aftonishment as if we had been centaurs. Omai, indeed, had, once or twice, before this, attempted to get on horseback; but he had as often been thrown off, before he could contrive to feat himfelf; fo that this was the first time they had feen any body ride a horse. What Captain Clerke and I began, was, after this, repeated every day, while we flaid, by one or another of our people. And yet the curiofity of the natives continued flill unabated. They were exceedingly delighted with these animals, after they had feen the use that was made of them; and, as far as I could judge, they conveyed to them a better idea of the greatness of other nations, than all the other novelties, put together, that their European vifiters had carried amongst them. Both the horse and mare were in good case, and looked extremely well.

Monday 15.

The next day, Etary, or Olla, the god of Bolabola, who had, for feveral days past, been in the neighbourhood of Matavai, removed to Oparre, attended by several failing canoes. We were told, that Otoo did not approve of his being

to near our flation, where his people could more eafily invade our property. I must do Otoo the justice to say, that he took every method prudence could fuggest to prevent thefts and robberies; and it was more owing to his regulations, than to our own circumspection, that so few were committed. He had taken care to erect a little house or two, on the other fide of the river, behind our post; and two others, close to our tents, on the bank between the river and the fea. In all these places some of his own people conflantly kept watch; and his father generally refided on Matavai point; fo that we were, in a manner, furrounded by them. Thus flationed, they not only guarded us in the night from thieves, but could observe every thing that passed in the day; and were ready to collect contributions from fuch girls as had private connections with our people; which was generally done every morning. So that the measures adopted by him to secure our safety, at the same time ferved the more effential purpose of enlarging his own profits.

Otoo informing me, that his presence was necessary at Oparre, where he was to give audience to the great perfonage from Bolabola; and asking me to accompany him, I readily confented, in hopes of meeting with fomething worth our notice. Accordingly I went with him, in the morning of the 16th, attended by Mr. Anderson. Nothing, however, Tuesday 16. occurred on this occasion, that was either interesting or curious. We faw Etary and his followers prefent some coarse cloth and hogs to Otoo; and each article was delivered with fome ceremony, and a fet speech. After this, they, and fome other Chiefs, held a confultation about the expedition to Eimeo. Etary, at first, seemed to disapprove of it; but, at last, his objections were over-ruled. Indeed, it appeared,

buil. next

next day, that it was too late to deliberate about this meafure; and that Towha, Potatou, and another Chief, had already gone upon the expedition with the fleet of Attahoo-Wednes, 17. roo. For a messenger arrived in the evening, with intelligence that they had reached Eimeo, and that there had been fome skirmishes, without much loss or advantage on either fide.

Thurflay 18.

In the morning of the 18th, Mr. Anderson, myself, and Omai, went again with Otoo to Oparre, and took with us the sheep which I intended to leave upon the island, confifting of an English ram and ewe, and three Cape ewes; all which I gave to Otoo. As all the three cows had taken the bull, I thought I might venture to divide them, and carry fome to Ulietea. With this view, I had them brought before us, and proposed to Etary, that if he would leave his bull with Otoo, he should have mine, and one of the three -cows; adding, that I would carry them for him to Ulietea; for I was afraid to remove the Spanish bull, lest some accident should happen to him, as he was a bulky spirited beaft. To this propofal of mine, Etary, at first, made some objecttions; but, at last, agreed to it; partly through the perfuafion of Omai. However, just as the cattle were putting into the boat, one of Etary's followers valiantly opposed any exchange whatever being made. Finding this, and fuspecting that Etary had only confented to the proposed arrangement, for the prefent moment, to please me; and that, after I was gone, he might take away his bull, and then Otoo would not have one, I thought it best to drop the idea of an exchange, as it could not be made with the mutual confent of both parties; and finally determined to leave them all with Otoo, strictly injoining him never to fuffer them to be removed from Oparre, not even the Spanish bull,

bull, nor any of the sheep, till he should get a stock of young September. ones; which he might then dispose of to his friends, and fend to the neighbouring islands. It remains that sw and

This being fettled, we left Etary and his party to ruminate upon their folly, and attended Otoo to another place, hard by, where we found the fervants of a Chief, whose name I forgot to ask, waiting with a hog, a pig, and a dog, as a present from their master to the sovereign. These were delivered with the usual ceremonies, and with an harangue in form, in which the speaker, in his master's name, enquired after the health of Otoo, and of all the principal people about him. This compliment was echoed back in the name of Otoo, by one of his ministers; and then the dispute with Eimeo was discussed, with many arguments for and against it. The deputies of this Chief were for profecuting the war with vigour, and advised Otoo to offer a human facrifice. On the other hand, a Chief, who was in constant attendance on Otoo's person, opposed it, seemingly, with great strength of argument. This confirmed me in the opinion, that Otoo himself never entered heartily into the spirit of this war. He now received repeated messages from Towha, strongly foliciting him to hasten to his affistance. We were told, that his fleet was, in a manner, furrounded by that of Maheine; but that neither the one, nor the other, durst hazard an engagement.

After dining with Otoo, we returned to Matavai, leaving him at Oparre. This day, and also the 19th, we were very Filday 19. sparingly supplied with fruit. Otoo hearing of this, he and his brother, who had attached himself to Captain Clerke, came from Oparre, between nine and ten o'clock in the evening, with a large supply for both ships. This marked his humane attention more strongly, than any thing he had Vol. II. hitherto

September. Saturday 20. hitherto done for us. The next day, all the royal family came with prefents; fo that our wants were not only relieved, but we had more provisions than we could confume.

Having got all our water on board, the ships being caulked, the rigging overhauled, and every thing put in order, I began to think of leaving the island, that I might have sufficient time to spare for visiting the others in this neighbourhood. With this view, we removed from the shore our observatories, and instruments, and bent the sails. Early the next morning, Otoo came on board to acquaint me, that all the war canoes of Matavai, and of three other districts adjoining, were going to Oparre, to join those belonging to that part of the island; and that there would be a general review there. Soon after, the squadron of Matavai was all in motion; and, after parading a while about the bay, assembled ashore, near the middle of it. I now went in my boat to take a view of them.

Sunday 21.

Of those with stages, on which they fight, or what they call their war canoes, there were about fixty; with near as many more of a fmaller fize. I was ready to have attended them to Oparre; but, foon after, a refolution was taken by the Chiefs, that they should not move till the next day. I looked upon this to be a fortunate delay, as it afforded me a good opportunity to get some infight into their manner of fighting. With this view, I expressed my wish to Otoo, that he would order fome of them to go through the neceffary manœuvres. Two were, accordingly, ordered out into the bay; in one of which, Otoo, Mr. King, and myfelf embarked; and Omai went on board the other. When we had got sufficient sea-room, we faced, and advanced upon each other, and retreated by turns, as quick as our rowers could paddle. During this, the warriors on the stages flourifhed

rished their weapons, and played a hundred antic tricks, September. which could answer no other end, in my judgment, than to work up their passions, and prepare them for fighting. Otoo flood by the fide of our flage, and gave the necessary orders, when to advance, and when to retreat. In this, great judgment, and a quick eye, combined together, feemed requifite, to feize every advantage that might offer, and to avoid giving any advantage to the adversary. At last, after advancing and retreating to and from each other, at least a dozen of times, the two canoes closed, head to head, or flage to flage; and, after a short conflict, the troops on our flage were supposed to be all killed, and we were boarded by Omai and his affociates. At that very instant, Otoo, and all our paddlers leaped over-board, as if reduced to the neceffity of endeavouring to fave their lives by fwimming.

If Omai's information is to be depended upon, their naval engagements are not always conducted in this manner. He told me, that they fometimes begin with lashing the two vessels together, head to head, and then fight till all the warriors are killed, on one fide or the other. But this close combat, I apprehend, is never practifed, but when they are determined to conquer or die. Indeed, one or the other must happen; for all agree, that they never give quarter, unless it be to referve their prisoners for a more cruel death the next day.

The power and strength of these islands lie entirely in their navies. I never heard of a general engagement on land; and all their decifive battles are fought on the water. If the time and place of conflict are fixed upon by both parties, the preceding day and night are spent in diversions and feafting. Toward morning, they launch the canoes, put every thing in order, and, with the day, begin the

battle; the fate of which generally decides the dispute. The vanquished save themselves by a precipitate slight; and such as reach the shore sly, with their friends, to the mountains; for the victors, while their fury lasts, spare neither the aged, nor women, nor children. The next day, they assemble at the morai, to return thanks to the Eatona for the victory, and to offer up the slain as sacrifices, and the prisoners also, if they have any. After this, a treaty is set on foot; and the conquerors, for the most part, obtain their own terms; by which particular districts of land, and, sometimes, whole islands, change their owners. Omai told us, that he was once taken a prisoner by the men of Bolabola, and carried to that island, where he and some others would have been put to death the next day, if they had not found means to escape in the night.

As foon as this mock-fight was over, Omai put on his fuit of armour, mounted a stage in one of the canoes, and was paddled all along the shore of the bay; so that every one had a full view of him. His coat of mail did not draw the attention of his countrymen so much as might have been expected. Some of them, indeed, had seen a part of it before; and there were others, again, who had taken such a dislike to Omai, from his imprudent conduct at this place, that they would hardly look at any thing, however singular, that was exhibited by him.

I had but julk time to get linto my bort, when power was

## pedted event made a.VI or A. H. O. ce in the military

The Day of Sailing fixed.—Peace made with Eimeo.—Debates about it, and Otoo's Conduct blamed.—A Solemnity at the Morai on the Occasion, described by Mr. King.—Observations upon it.—Instance of Otoo's Art.—Omai's War Canoe, and Remarks upon his Behaviour.—Otoo's Present, and Message to the King of Great Britain.—Reslections on our Manner of Trassic, and on the good Treatment we met with at Otaheite.—Account of the Expedition of the Spaniards.—Their Fictions to depreciate the English.—Wishes expressed that no Settlement may be made.—Omai's Jealousy of another Traveller.

ther came on board, to know when I proposed sailing. For, having been informed, that there was a good harbour at Eimeo, I had told them, that I should visit that island on my way to Huaheine; and they were desirous of taking a passage with me, and of their sleet sailing, at the time, to reinforce Towha. As I was ready to take my departure, I left it to them to name the day; and the Wednesday following was fixed upon; when I was to take on board Otoo, his father, mother, and, in short, the whole family. These points being settled, I proposed setting out immediately for Oparre, where all the sleet, sitted out for the expedition, was to assemble this day, and to be reviewed.

September.
Monday 22.

I had

I had but just time to get into my boat, when news was brought, that Towha had concluded a treaty with Maheine, and had returned with his fleet to Attahooroo. This unexpected event made all further proceedings, in the military way, quite unnecessary; and the war canoes, instead of rendezvoufing at Oparre, were ordered home to their respective districts. This alteration, however, did not hinder me from following Otoo to Oparre, accompanied by Mr. King and Omai. Soon after our arrival, and while dinner was preparing, a messenger arrived from Eimeo, and related the conditions of the peace; or rather of the truce, it being only for a limited time. The terms were disadvantageous to Otaheite; and much blame was thrown upon Otoo, whose delay, in fending reinforcements, had obliged Towha to fubmit to a difgraceful accommodation. It was even currently reported, that Towha, refenting his not being supported, had declared, that, as foon as I should leave the island, he would join his forces to those of Tiaraboo, and attack Otoo at Matavai, or Oparre. This called upon me to declare, in the most public manner, that I was determined to espouse the interest of my friend, against any such combination; and that whoever prefumed to attack him, should feel the weight of my heavy displeasure, when I returned again to their island. My declaration, probably, had the defired effect; and, if Towha had any fuch hostile intention at first, we foon heard no more of the report. Whappai, Otoo's father, highly difapproved of the peace, and blamed Towha very much for concluding it. This fenfible old man wifely judged, that my going down with them to Eimeo must have been of fingular fervice to their caufe, though I should take no other part whatever in the quarrel. And it was upon this that he built all his arguments, and maintained, that Otoo Otoo had acted properly by waiting for me; though this had prevented his giving affiliance to Towha fo foon as he expected.

September.

Our debates at Oparre, on this fubject, were hardly ended, before a messenger arrived from Towha, desiring Otoo's attendance, the next day, at the morai in Attahooroo, to give thanks to the Gods for the peace he had concluded; at least, fuch was Omai's account to me, of the object of this folemnity. I was asked to go; but being much out of order, was obliged to decline it. Defirous, however, of knowing what ceremonies might be observed on so memorable an occasion, I fent Mr. King, and Omai, and returned on board my ship, attended by Otoo's mother, his three sisters, and eight more women. At first, I thought that this numerous train of females came into my boat with no other view than to get a passage to Matavai. But when we arrived at the ship, they told me, they intended passing the night on board, for the express purpose of undertaking the cure of the disorder I complained of; which was a pain of the rheumatic kind, extending from the hip to the foot. I accepted the friendly offer, had a bed fpread for them upon the cabbin floor, and fubmitted myself to their directions. I was defired to lay myfelf down amongst them. Then, as many of them as could get round me, began to squeeze me with both hands, from head to foot, but more particularly on the parts where the pain was lodged, till they made my bones crack, and my flesh became a perfect mummy. In short, after undergoing this discipline about a quarter of an hour, I was glad to get away from them. However, the operation gave me immediate relief, which encouraged me to fubmit to another rubbing-down before I went to bed; and it was fo effectual, that I found myself pretty easy all the night

Tuefday 23.

night after. My female physicians repeated their prescription the next morning, before they went ashore, and again, in the evening, when they returned on board; after which, I found the pains entirely removed; and the cure being Wednes. 24. perfected, they took their leave of me the following morning. This they call romee; an operation which, in my opinion, far exceeds the flesh-brush, or any thing of the kind that we make use of externally. It is universally practised amongst these islanders; being sometimes performed by the men, but more generally by the women. If, at any time, one appears languid and tired, and fits down by any of them, they immediately begin to practife the romee upon his legs; and I have always found it to have an exceedingly good effect \*.

Thursday 25. In the morning of the 25th, Otoo, Mr. King, and Omai, returned from Attahooroo; and Mr. King gave me the following account of what he had feen:

> "Soon after you left me, a fecond messenger came from Towha to Otoo, with a plantain-tree. It was funfet when we embarked in a canoe and left Oparre. About nine o'clock we landed at Tettaha, at that extremity which joins to Attahooroo. Before we landed, the people called to us from the shore; probably, to tell us that Towha was there. The meeting of Otoo and this Chief, I expected, would afford fome incident worthy of observation. Otoo, and his attendants, went and feated themselves on the beach, close to the canoe in which Towha was. He was then afleep; but his fervants having awakened him, and mentioning Otoo's name, immediately a plantain-tree and a dog, were laid at

<sup>\*</sup> See Captain Wallis's account of the fame operation performed on himfelf, and his first Lieutenant, in Hawkefworth's Collection, Vol. i. p. 463.

Otoo's feet; and many of Towha's people came and talked with him, as I conceived, about their expedition to Eimeo. After I had, for some time, remained seated close to Otoo, Towha neither stirring from his canoe, nor holding any conversation with us, I went to him. He asked me if Toote was angry with him. I answered, No: that he was his taio; and that he had ordered me to go to Attahooroo to tell him fo. Omai now had a long conversation with this Chief; but I could gather no information of any kind from him. On my returning to Otoo, he feemed defirous, that I should go to eat, and then to fleep. Accordingly, Omai and I left him. On questioning Omai, he said, the reason of Towha's not flirring from his canoe, was his being lame; but that, prefently, Otoo and he would converse together in private. This feemed true; for in a little time, those we left with Otoo came to us; and, about ten minutes after, Otoo himself arrived, and we all went to fleep in his canoe.

The next morning, the ava was in great plenty. One man drank so much that he lost his senses. I should have supposed him to be in a fit, from the convulsions that agitated him. Two men held him, and kept plucking off his hair by the roots. I left this spectacle to see another that was more affecting. This was the meeting of Towha and his wife, and a young girl, whom I understood to be his daughter. After the ceremony of cutting their heads, and discharging a tolerable quantity of blood and tears, they washed, embraced the Chief, and seemed unconcerned. But the young girl's sufferings were not yet come to an end. Terridiri \* arrived; and she went, with great composure, to repeat the same ceremonies to him, which she had just performed on meeting her father. Towha had brought a

<sup>\*</sup> Terridiri is Oberea's son. See an account of the royal family of Otaheite, in Hawkefworth's Collection, Vol. ii. p. 154.

large war canoe from Eimeo. I enquired if he had killed the people belonging to her; and was told, that there was no man in her when she was captured.

We left Tettaha, about ten or eleven o'clock, and landed, close to the morai of Attahooroo, a little after noon. There lay three canoes, hauled upon the beach, opposite the morai, with three hogs exposed in each: their sheds, or awnings, had something under them which I could not discern. We expected the solemnity to be performed the same afternoon; but as neither Towha nor Potatou had joined us, nothing was done.

A Chief from Eimeo came with a fmall pig, and a plantain-tree, and placed them at Otoo's feet. They talked fome time together; and the Eimeo Chief often repeating the words, Warry, warry, "false," I supposed that Otoo was relating to him what he had heard, and that the other denied it.

The next day (Wednesday) Towha, and Potatou, with about eight large canoes, arrived, and landed near the morai. Many plantain-trees were brought, on the part of different Chiefs, to Otoo. Towha did not stir from his canoe. The ceremony began by the principal priest bringing out the maro, wrapped up; and a bundle, shaped like a large sugar-loaf. These were placed at the head of what I understood to be a grave. Then three priests came, and sat down opposite, that is, at the other end of the grave; bringing with them a plantain-tree, the branch of some other tree, and the sheath of the flower of the cocoa-nut tree.

The priefts, with these things in their hands, separately repeated sentences; and, at intervals, two, and sometimes all three sung a melancholy ditty, little attended to by the people. This praying and singing continued for an hour. Then, after a short prayer, the principal priest uncovered

the maro; and Otoo rose up, and wrapped it about him, September. holding, at the fame time, in his hand, a cap or bonnet, composed of the red feathers of the tail of the tropic bird, mixed with other feathers of a dark colour. He flood in the middle space, facing the three priests, who continued their prayers for about ten minutes; when a man, starting from the crowd, faid fomething which ended with the

word beiva! and the crowd echoed back to him, three times, Earee! This, as I had been told before, was the principal part

. On our return to Operre, the lea broeze

of the folemnity.

The company now moved to the opposite side of the great pile of stones, where is, what they call, the king's morai; which is not unlike a large grave. Here the fame ceremony was performed over again, and ended in three cheers. The maro was now wrapped up, and encreased in its splendor by the addition of a fmall piece of red feathers, which one of the priefts gave Otoo when he had it on, and which he part Towha had taken in the Emeo bulinefa." .ti otni Asuft

From this place, the people went to a large hut, close by the morai, where they feated themselves in much greater order than is usual among them. A man of Tiaraboo, then made on oration, which lafted about ten minutes. He was followed by an Attahooroo man; afterward Potatou spoke with much greater fluency and grace than any of them; for, in general, they fpoke in short, broken sentences, with a motion of the hand that was rather awkward. Tooteo, Otoo's orator, spoke next; and, after him, a man from Eimeo. Two or three more speeches were made; but not much attended to. Omai told me, that the speeches declared, that they should not fight, but all be friends. As many of the speakers expressed themselves with warmth, possibly there were some recrimi-o recriming and K 2011 always recrimi-o

In the midst of their speaking, a man of Attahooroo got up, with a sling fastened to his waist, and a large stone placed upon his shoulder. After parading near a quarter of an hour, in the open space, repeating something in a singing tone, he threw the stone down. This stone, and a plantain tree that lay at Otoo's feet, were, after the speeches ended, carried to the morai; and one of the priests, and Otoo with him, said something upon the occasion.

On our return to Oparre, the fea breeze having fet in, we were obliged to land; and had a pleasant walk through almost the whole extent of Tettaha to Oparre. A tree, with two bundles of dried leaves suspended upon it, marked the boundary of the two districts. The man who had performed the ceremony of the stone and sling came with us. With him, Otoo's father had a long conversation. He seemed very angry. I understood, he was enraged at the part Towha had taken in the Eimeo business."

From what I can judge of this folemnity, as thus defcribed by Mr. King, it had not been wholly a thankfgiving, as Omai told us; but rather a confirmation of the treaty; or, perhaps, both. The grave, which Mr. King speaks of, seems to be the very spot where the celebration of the rites began, when the human facrifice, at which I was present, was offered, and before which the victim was laid, after being removed from the sea side. It is at this part of the morai, also, that they first invest their kings with the maro. Omai, who had been present when Otoo was made king, described to me the whole ceremony, when we were here; and I find it to be almost the same, as this that Mr. King has now described, though we understood it to be upon a very different occasion. The plantain tree, so often mentioned, is always

the first thing introduced, not only in all their religious ce- September. remonies, but in all their debates, whether of a public or private nature. It is also used on other occasions; perhaps many more than we know of. While Towha was at Eimeo, one or more messengers came from him to Otoo every day. The messenger always came with a young plantain tree in his hand, which he laid down at Otoo's feet, before he fpoke a word; then feated himself before him, and related what he was charged with. I have feen two men in fuch high dispute that I expected they would proceed to blows; yet, on one laying a plantain tree before the other, they have both become cool, and carried on the argument without farther animofity. In short, it is, upon all occasions, the olive-branch of these people.

The war with Eimeo, and the folemn rites which were the confequence of it, being thus finally closed, all our friends paid us a vifit on the 26th; and, as they knew that Friday 26s we were upon the point of failing, brought with them more hogs than we could take off their hands. For, having no falt left, to preferve any, we wanted no more than for prefent ufe.

The next day, I accompanied Otoo to Oparre; and, before Saturday 27. I left it, I looked at the cattle and poultry, which I had configned to my friend's care, at that place. Every thing was in a promifing way; and properly attended unto. Two of the geefe, and two of the ducks were fitting; but the pea and turkey hens had not begun to lay. I got from Otoo four goats; two of which I intended to leave at Ulietea, where none had as yet been introduced; and the other two, I proposed to reserve for the use of any other islands I might meet with, in my passage to the North.

A circum-

A circumstance which I shall now mention of Otoo, will shew, that these people are capable of much address and art, to gain their purposes. Amongst other things, which, at different times, I had given to this Chief, was a fpyingglass. After having it in his possession two or three days, tired of its novelty, and probably finding it of no use to him, he carried it privately to Captain Clerke, and told him, that, as he had been his very good friend, he had got a prefent for him, which he knew would be agreeable. "But, fays Otoo, you must not let Toote know it, because he wants it, and I would not let him have it." He then put the glass into Captain Clerke's hands; at the fame time, affuring him, that he came honeftly by it. Captain Clerke, at first, declined accepting it; but Otoo infifted upon it, and left it with him. Some days after, he put Captain Clerke in mind of the glass; who, though he did not want it, was yet defirous of obliging Otoo; and thinking, that a few axes would be of more use at this island, produced four to give him in return. Otoo no fooner faw this, than he faid, " Toote offered me five for it." " Well, fays Captain Clerke, if that be the case, your friendship for me shall not make you a lofer, and you shall have fix axes." These he accepted; but defired again, that I might not be told what he had done.

Our friend Omai got one good thing, at this island, for the many good things he gave away. This was a very fine double failing canoe, completely equipped, and fit for the fea. Some time before, I had made up for him, a fuit of English colours; but he thought these too valuable to be used at this time; and patched up a parcel of colours, such as slags and pendants, to the number of ten or a dozen, which he spread on different parts of his vessel, all at the

fame

fame time; and drew together as many people to look at her, as a man of war would, dreffed, in a European port. These streamers of Omai were a mixture of English, French, Spanish, and Dutch, which were all the European colouis that he had feen. When I was last at this island, I gave to Otoo an English jack and pendant, and to Towha a pendant; which I now found they had preferved with the greatel care rode dadous lism's serve is ash, bound noot

Omai had also provided himself with a good stock of cloth and cocoa-nut oil, which are not only in greater plenty, but much better, at Otaheite, than at any of the Society Islands; infomuch, that they are articles of trade. Omai would not have behaved fo inconfiftently, and for much unlike himfelf, as he did, in many inflances, but for his fifter and brother-in-law, who, together with a few more of their acquaintance, engroffed him entirely to them-Telves, with no other view than to ftrip him of every thing he Had got. And they would, undoubtedly, have fucceeded in their scheme, if I had not put a stop to it in time, by taking the most useful articles of his property into my posfession: But even this would not have faved Omai from ruin if I had fuffered these relations of his to have gone with, or to have followed us to, his intended place of fettlement, Huaheine. This they had intended; but I disappointed their farther views of plunder, by forbidding them to flew themselves in that island, while I remained in the neighbourhood; and they knew me too well not to a thretch out to tear and then in again; when ylqmoo

On the 28th, Otoo came on board, and informed me, that sunday 28. he had got a canoe, which he defired I would take with me, and carry home, as a present from him to the Earee rabie no Pretane; it being the only thing, he faid, that he could fend

fend worth his Majesty's acceptance. I was not a little pleased with Otoo, for this mark of his gratitude. It was a thought entirely his own, not one of us having given him the least hint about it; and it shewed, that he fully understood to whom he was indebted for the most valuable presents that he had received. At first, I thought, that this canoe had been a model of one of their vessels of war; but I soon found, that it was a small ivahah, about sixteen feet long. It was double, and seemed to have been built for the purpose; and was decorated with all those pieces of carved work, which they usually six upon their canoes. As it was too large for me to take on board, I could only thank him for his good intention; but it would have pleased him much better, if his present could have been accepted.

We were detained here some days longer than I expected, by light breezes from the West, and calms by turns; so that we could not get out of the bay. During this time, the ships were crowded with our friends, and surrounded by a multitude of canoes; for not one would leave the place, till we were gone. At length, at three o'clock in the afternoon of the 29th, the wind came at East, and we weighed anchor.

Monday '9.

As foon as the ships were under sail, at the request of Otoo, and to gratify the curiosity of his people, I fired seven guns, loaded with shot; after which, all our friends, except him, and two or three more, left us with such marks of affection and grief, as sufficiently shewed how much they regretted our departure. Otoo being desirous of seeing the ship sail, I made a stretch out to sea, and then in again; when he also bid us farewell, and went ashore in his canoe.

The frequent vifits we had lately paid to this island, feem to have created a full perfuasion, that the intercourse will not be discontinued. It was strictly enjoined to me by Otoo,

him, by the next ships, red feathers, and the birds that produce them; axes; half a dozen muskets, with powder and shot; and, by no means, to forget horses.

September.

I have occasionally mentioned my receiving considerable presents from Otoo, and the rest of the family, without specifying what returns I made. It is customary for these people, when they make a prefent, to let us know what they expect in return; and we find it necessary to gratify them; fo that, what we get by way of prefent, comes dearer than what we get by barter. But as we were fometimes preffed by occasional scarcity, we could have recourse to our friends for a present, or supply, when we could not get our wants relieved by any other method; and, therefore, upon the whole, this way of traffic was full as advantageous to us as to the natives. For the most part, I paid for each separate article as I received it, except in my intercourse with Otoo. His presents, generally, came fo fast upon me, that no account was kept between us. Whatever he asked for, that I could spare, he had whenever he asked for it; and I always found him moderate in his demands.

If I could have prevailed upon Omai to fix himself at Otaheite, I should not have left it so soon as I did. For there was not a probability of our being better or cheaper supplied with refreshments at any other place, than we continued to be here, even at the time of our leaving it. Besides, such a cordial friendship and considence subsisted between us and the inhabitants, as could hardly be expected any where else; and, it was a little extraordinary, that this friendly intercourse had never once been suspended, by any untoward accident; nor had there been a thest committed Vol. II.



that deserves to be mentioned. Not that I believe their morals, in this respect, to be much mended; but am rather of opinion, that their regularity of conduct was owing to the fear, the Chiefs were under, of interrupting a traffic which they might confider as the means of fecuring to themselves a more considerable share of our commodities, than could have been got by plunder or pilfering. Indeed, this point I fettled at the first interview with their Chiefs, after my arrival. For, observing the great plenty that was in the island, and the eagerness of the natives to possess our various articles of trade, I resolved to make the most of these two favourable circumstances, and explained myself, in the most decifive terms, that I would not fuffer them to rob us, as they had done upon many former occasions. In this, Omai was of great use, as I instructed him to point out to them the good confequences of their honest conduct; and the fatal mischiefs they must expect to suffer by deviating from it.

It is not always in the power of the Chiefs to prevent robberies; they are frequently robbed themselves; and complain of it as a great evil. Otoo left the most valuable things he had from me, in my possession, till the day before we failed; and the reason he gave for it was, that they were no where so fase. Since the bringing in of new riches, the inducements to pilsering must have increased. The Chiefs, sensible of this, are now extremely desirous of chests. They seemed to set much value upon a few that the Spaniards had left amongst them; and they were continually asking us for some. I had one made for Otoo, the dimensions of which, according to his own directions, were eight feet in length, sive in breadth, and about three in depth. Locks and bolts were not a sufficient security; but it must be large

enough for two people to fleep upon, by way of guarding September. it in the night.

It will appear a little extraordinary, that we, who had a fmattering of their language, and Omai, befides, for an interpreter, could never get any clear account of the time when the Spaniards arrived, how long they flayed, and when they departed. The more we inquired into this matter, the more we were convinced of the inability of most of these people to remember, or note the time, when past events happened; especially if it exceeded ten or twenty months. It, however, appeared, by the date of the infcription upon the crofs, and by the information we received from the most intelligent of the natives, that two ships arrived at Oheitepeha in 1774, foon after I left Matavai, which was in May, the same year. They brought with them the house and live flock, before mentioned. Some faid, that, after landing these things, and some men, they failed in quest of me, and returned in about ten days. But I have fome doubt of the truth of this, as they were never feen, either at Huaheine, or at Ulietea. The live flock they left here, confifted of one bull, fome goats, hogs, and dogs, and the male of fome other animal; which we afterward found to be a ram, and, at this time, was at Bolabola, whither the bull was also to have been transported.

The hogs are of a large kind; have already greatly improved the breed originally found by us upon the island; and, at the time of our late arrival, were very numerous. Goats are, also, in tolerable plenty, there being hardly a Chief of any note who has not got fome. As to the dogs that the Spaniards put ashore, which are of two or three forts, I think they would have done the island a great deal more fervice, if they had hanged them all, instead of leav-

ing them upon it. It was to one of them, that my young ram fell a victim.

When these ships left the island, four Spaniards remained behind. Two were priefts, one a fervant, and the fourth made himself very popular among the natives, who diftinguish him by the name of Mateema. He feems to have been a person who had studied their language; or, at least, to have spoken it so as to be understood; and to have taken uncommon pains to impress the minds of the islanders with the most exalted ideas of the greatness of the Spanish nation, and to make them think meanly of the English. He even went fo far as to affure them, that we no longer existed as an independent nation; that Pretane was only a fmall ifland, which they, the Spaniards, had entirely deflroyed; and, for me, that they had met with me at fea. and, with a few shot, had fent my ship, and every soul in her, to the bottom; fo that my vifiting Otaheite, at this time, was, of course, very unexpected. All this, and many other improbable falsehoods, did this Spaniard make these people believe. If Spain had no other views, in this expedition, but to depreciate the English, they had better have kept their ships at home; for my returning again to Otaheite, was confidered as a complete confutation of all that Mateema had faid.

With what design the priests stayed, we can only guess. If it was to convert the natives to the catholic faith, they have not succeeded in any one instance. But it does not appear, that they ever attempted it; for, if the natives are to be believed, they never conversed with them, either on this, or on any other subject. The priests resided constantly in the house at Oheitepeha; but Mateema roved about, visiting most parts of the island. At length, after he and his com-

panions had staid ten months, two ships came to Oheitepeha, September. took them on board, and failed again in five days. This hasty departure shews, that, whatever design the Spaniards might have had upon this island, they had now laid it aside. And yet, as I was informed by Otoo, and many others, before they went away, they would have the natives believe, that they still meant to return, and to bring with them houses, all kinds of animals, and men and women who were to fettle, live, and die, on the island. Otoo, when he told me this, added, that if the Spaniards should return, he would not let them come to Matavai Fort, which, he faid, was ours. It was easy to see, that the idea pleased him; little thinking, that the completion of it would, at once, deprive him of his kingdom, and the people of their liberties. This shews with what facility a fettlement might be made at Otaheite; which, grateful as I am for repeated good offices, I hope will never happen. Our occasional visits may, in some respects, have benefited its inhabitants; but a permanent establishment amongst them, conducted as most European establishments amongst Indian nations have unfortunately: been, would, I fear, give them just cause to lament, that our ships had ever found them out. Indeed, it is very unlikely, that any measure of this kind should ever be ferioully thought of, as it can neither ferve the purposes of public ambition, nor of private avarice; and, without fuch inducements, I may pronounce, that it will never be undertaken.

I have already mentioned the vifit that I had from one of the two natives of this island, who had been carried by the Spaniards to Lima. I never faw him afterward; which I rather wondered at, as I had received him with uncommon civility. I believe, however, that Omai had kept him at a distance

distance from me, by some rough usage; jealous, that there should be another traveller upon the island, who might vie with himself. Our touching at Tenerisse was a fortunate circumstance for Omai; as he prided himself in having visited a place belonging to Spain, as well as this man. I did not meet with the other, who had returned from Lima; but Captain Clerke, who had seen him, spoke of him as a low fellow, and as a little out of his senses. His own countrymen, I found, agreed in the same account of him. In short, these two adventurers seemed to be held in no essem. They had not, indeed, been so fortunate as to return home with such valuable acquisitions of property, as we had bestowed upon Omai; and with the advantages he reaped from his voyage to England, it must be his own fault, if he should fink into the same state of insignificance.

was never happen. Caroccalana value may, in tome reforce, have beingired its simbalitants; but, a permenent
elabititiment amaneri thempeositisted as most functions
elabititimes; as one foliation is these have university
been, would, them, give them juth emit as a liave university
où flips had ever found incurrent, hareed, it is very unlikely, that any menture of this hand ilroud ever be forearly though at, as a one capter force of
huble amantica, nor of presidences and without tuck
nothermonts, I may pronounce that it will bever be undertaken.

I have already mentioned the vist that I had from energy fire two patities of this thand, with his heart carried by the Spaniards to Lima. I peyer faw him afterward; which I sather wondered at (so I had received him) with accommon civiling, if believe, however, that Once that here have aca

asme Albert

CHAP.





## CHAP. V.

Arrival at Eimeo.—Two Harbours there, and an Account of them.—Vifit from Maheine, Chief of the Island.—His Person described.—A Goat stolen, and sent back with the Thief.—Another Goat stolen and secreted—Measures taken on the Occasion.—Expedition cross the Island.—Houses and Canoes burnt.—The Goat delivered up, and Peace restored.—Some Account of the Island, &c.

at day-break, in the morning of the 30th, after leaving Otaheite, I flood for the North end of the island; the harbour, which I wished to examine, being at that part of it. Omai, in his canoe, having arrived there long before us, had taken some necessary measures to shew us the place. However, we were not without pilots, having several men of Otaheite on board, and not a few women. Not caring to trust entirely to these guides, I sent two boats to examine the harbour; and on their making the signal for safe anchorage, we stood in with the ships, and anchored close up to the head of the inlet, in ten fathoms water, over a bottom of soft mud, and moored with a hawser fast to the shore.

This harbour, which is called Taloo, is fituated upon the North fide of the island, in the district of Oboonohoo, or Poonohoo.

September.
Tuefday 30.

within than ther of Tale

1.77. September. Poonohoo. It runs in South, or South by East, between the hills, above two miles. For security, and goodness of its bottom, it is not inferior to any harbour that I have met with at any of the islands in this ocean; and it has this advantage over most of them, that a ship can fail in and out, with the reigning trade wind; so that the access and recess are equally easy. There are several rivulets that fall into it. The one, at the head, is so considerable as to admit boats to go a quarter of a mile up, where we found the water perfectly fresh. Its banks are covered with the pooroo tree, as it is called by the natives, which makes good firing, and which they set no value upon; so that wood and water are to be got here with great facility.

On the same side of the island, and about two miles to the Eastward, is the harbour of Parowroah, much larger within than that of Taloo; but the entrance, or opening in the reef (for the whole island is surrounded by a reef of coral rock) is confiderably narrower, and lies to leeward of the harbour. These two defects are so striking, that the harbour of Taloo must always have a decided preference. It is a little extraordinary, that I should have been three times at Otaheite before, and have once fent a boat to Eimeo, and yet not know, till now, that there was a harbour in it. On the contrary, I always understood, there was not. Whereas, there are not only the two above mentioned. but one or two more, on the South fide of the island. But these last are not so considerable as the two we have just described, and of which a sketch has been made for the use of those who may follow us in such a voyage.

We had no fooner anchored, than the thips were crowded with the inhabitants, whom curiofity alone brought on board:

board; for they had nothing with them for the purposes of barter. But, the next morning, this deficiency was fupplied; feveral canoes then arriving from more distant parts, which brought with them abundance of bread-fruit, cocoanuts, and a few hogs. These they exchanged for hatchets, nails, and beads; for red feathers were not fo much fought after here as at Otaheite. The ship being a good deal pestered with rats, I hauled her within thirty yards of the shore, as near as the depth of water would allow, and made a path for them to get to the land, by fastening hawsers to the trees. It is faid, that this experiment has fometimes fucceeded; but, I believe, we got clear of very few, if any, of the numerous tribe that haunted us.

Wednes. 1.

In the morning of the 2d, Maheine, the Chief of the Thursday 2. island, paid me a visit. He approached the ship with great caution, and it required fome perfuasion to get him on board. Probably, he was under some apprehensions of mischief from us, as friends of the Otaheiteans; these people, not being able to comprehend, how we can be friends with any one, without adopting, at the fame time, his cause against his enemies. Maheine was accompanied by his wife, who, as I was informed, is fifter to Oamo, of Otaheite, of whose death we had an account, while we were at this island. I made presents to both of them, of such things as they feemed to fet the highest value upon; and after a stay of about half an hour, they went away. Not long after, they returned with a large hog, which they meant as a return for my prefent; but I made them another prefent to the full value of it. After this, they paid a vifit to Captain Clerke.

This Chief, who, with a few followers, has made himself, in a manner, independent of Otaheite, is between forty and VOL. II. M fifty October.

fifty years old. He is bald-headed; which is rather an uncommon appearance in these islands, at that age. He wore a kind of turban, and seemed ashamed to shew his head. But, whether they themselves considered this desiciency of hair as a mark of disgrace, or whether they entertained a notion of our considering it as such, I cannot say. We judged that the latter supposition was the truth, from this circumstance, that they had seen us shave the head of one of their people, whom we had caught stealing. They, therefore, concluded, that this was the punishment usually inslicted by us upon all thieves; and one or two of our gentlemen, whose heads were not over-burthened with hair, we could observe, lay under violent suspicions of being tetos.

In the evening, Omai and I mounted on horseback, and took a ride along the shore to the Eastward. Our train was not very numerous, as Omai had forbid the natives to follow us; and many complied; the fear of giving offence, getting the better of their curiosity. Towha had stationed his sleet in this harbour; and though the war lasted but a few days, the marks of its devastation were every where to be seen. The trees were stripped of their fruit; and all the houses in the neighbourhood, had been pulled down or burnt.

Monday 6.

Having employed two or three days in getting up all our spirit casks, to tar their heads, which we found necessary, to save them from the efforts of a small insect to destroy them, we hauled the ship off into the stream, on the 6th in the morning, intending to put to sea the next day; but an accident happened that prevented it, and gave me a good deal of trouble. We had sent our goats ashore, in the day time, to graze, with two men to look after them; notwithstanding which

which precaution, the natives had contrived to fleal one of them this evening. The lofs of this goat would have been of little confequence, if it had not interfered with my views of flocking other islands with these animals; but this being the case, it became necessary to recover it, if posfible. The next morning, we got intelligence, that it had Tuesday 7. been carried to Maheine, the Chief, who was, at this time, at Parowroah harbour. Two old men offered to conduct any of my people, whom I might think proper to fend to him, to bring back the goat. Accordingly, I dispatched them in a boat, charged with a threatening meffage to Maheine, if the goat was not immediately given up to me, and also the thief.

It was only the day before, that this Chief had requested me to give him two goats. But, as I could not spare them, unless at the expence of other islands, that might never have another opportunity to get any; and had, befides, heard that there were already two upon this island, I did not gratify him. However, to shew my inclination to affift his views in this respect, I desired Tidooa, an Otaheite Chief, who was prefent, to beg Otoo, in my name, to fend two of these animals to Maheine; and, by way of infuring a compliance with this request, I fent to Otoo, by this Chief, a large piece of red feathers, equal to the value of the two goats that I required. I expected that this arrangement would have been fatisfactory to Maheine, and all the other Chiefs of the island; but the event shewed that I was mistaken.

Not thinking, that any one would dare to fleal a fecond, at the very time I was taking measures to recover the first, the goats were put ashore again this morning; and in the M 2

October.

evening a boat was fent to bring them on board. As our people were getting them into the boat, one was carried off It being immediately miffed, I made no undifcovered. doubt of recovering it without much trouble, as there had not been time to carry it to any confiderable diffance. Ten or twelve of the natives fet out, foon after, different ways, to bring it back, or to look for it; for not one of them would own that it was stolen, but all tried to persuade us, that it had strayed into the woods; and, indeed, I thought fo myself. I was convinced to the contrary, however, when I found that not one of those who went in pursuit of it, returned; fo that their only view was to amuse me, till their prize was beyond my reach; and night coming on, put a ftop to all farther fearch, About this time, the boat returned with the other goat, bringing also one of the men who had stolen it; the first instance of the kind that I had met with amongst these islands.

Wednef. 8.

The next morning, I found that most of the inhabitants in the neighbourhood, had moved off; carrying with them a corpse which lay on a toopapaoo opposite the ship; and that Maheine himself had retired to the most distant part of the island. It seemed now no longer doubtful, that a plan had been laid to steal what I had refused to give; and that, though they had restored one, they were resolved to keep the other; which was a she-goat, and big with kid. I was equally fixed in my resolution that they should not keep it. I, therefore, applied to the two old men who had been instrumental in getting back the first. They told me, that this had been carried to Watea, a district on the South side of the island, by Hamoa, the Chief of that place; but that, if I would send any body for it, it would be delivered up. They offered to conduct some of my people cross the island; but

on my learning from them, that a boat might go and return the fame day, I fent one, with two petty officers, Mr. Roberts and Mr. Shuttleworth; one to remain with the boat, in case she could not get to the place, while the other should go with the guides, and one or two of our people.

October.

Late in the evening, the boat returned, and the officers informed me, that after proceeding as far in the boat as rocks and shoals would permit, Mr. Shuttleworth, with two marines, and one of the guides, landed and travelled to Watea, to the house of Hamoa, where the people of the place amused them for some time, by telling them, that the goat would foon be brought, and pretended they had fent for it. It however never came; and the approach of night obliged Mr. Shuttleworth to return to the boat without it.

I was now very forry, that I had proceeded fo far; as I could not retreat with any tolerable credit, and without giving encouragement to the people of the other islands we had yet to vifit, to rob us with impunity. I asked Omai and the two old men, what methods I should next take; and they, without hesitation, advised me to go with a party of men into the country, and shoot every foul I should meet with. This bloody counsel I could not follow; but I resolved to march a party of men cross the island; and, at day-break Thursday 9. the next morning, fet out with thirty-five of my people, accompanied by one of the old men, by Omai, and three or four of his attendants. At the same time, I ordered Lieutenant Williamson, with three armed boats, round the Western part of the island, to meet us.

I had no fooner landed with my party, than the few natives who fill remained in the neighbourhood, fled before us. The first man that we met with upon our march, run some risk of

October.

his life; for Omai, the moment he faw him, asked me if he should shoot him; so fully was he persuaded, that I was going to carry his advice into execution. I immediately ordered both him and our guide to make it known, that I did not intend to hurt, much less to kill, a single native. These glad tidings slew before us like lightning, and slopped the slight of the inhabitants; so that no one quitted his house, or employment, afterward.

As we began to ascend the ridge of hills over which lay our road, we got intelligence, that the goat had been carried that way before us; and, as we understood, could not, as yet, have paffed the hills; fo that we marched up. in great filence, in hopes of furprifing the party who were bearing off the prize. But when we had got to the uppermost plantation on the fide of the ridge, the people there told us, that what we were in fearch of had, indeed, been kept there the first night, but had been carried, the next morning, to Watea, by Hamoa. We then croffed the ridge without making any further inquiry, till we came within fight of Watea, where fome people shewed us Hamoa's house, and told us, that the goat was there; so that I made no doubt of getting it immediately upon my arrival. But when I reached the house, to my very great surprize, the few people we met with denied that they had ever feen it, or knew any thing about it; even Hamoa himself came, and made the fame declaration.

On our first coming to the place, I observed several men running to and fro in the woods, with clubs and bundles of darts in their hands; and Omai, who followed them, had some stones thrown at him; so that it seemed as if they had intended to oppose any step I should take, by force; but on

feeing my party was too firong, had dropped the delign. I was confirmed in this notion, by observing, that all their houses were empty. Afer getting a few of the people of the place together, I defired Omai to expostulate with them on the absurdity of the conduct they were pursuing; and to tell them, that, from the testimony of many on whom I could depend, I was well affured, that the goat was in their possession; and, therefore, insisted upon its being delivered up, otherwise I would burn their houses and canoes. But, notwithstanding all that I or Omai could fay, they continued to deny their having any knowledge of it. The confequence was, that I fet fire to fix or eight houses, which were prefently confumed, with two or three war-canoes that lay contiguous to them. This done, I marched off to join the boats, which were about feven or eight miles from us; and, in our way, we burnt fix more war-canoes, without any one attempting to oppose us; on the contrary, many affisted, though, probably, more out of fear than good-will. In one place, Omai, who had advanced a little before, came back with information, that a great many men were getting together to attack us. We made ready to receive them; but, inflead of enemies, we found petitioners with plantain-trees in their hands, which they laid down at my feet, and begged that I would spare a canoe that lay close by; which I readily complied with.

At length, about four in the afternoon, we got to the boats, that were waiting at Wharrarade, the district belonging to Tiarataboonoue; but this Chief, as well as all the principal people of the place, had fled to the hills; though I touched not a single thing that was their property, as they were the friends of Otoo. After resting ourselves here about an hour, we set out for the ships, where we ar-

October.

October.

rived about eight o'clock in the evening. At that time, no account of the goat had been received; fo that the operations of this day had not produced the defired effect.

Friday 10.

Early next morning, I dispatched one of Omai's men to Maheine, with this peremptory meffage, that, if he perfifted in his refufal, I would not leave him a fingle canoe upon the island, and that he might expect a continuation of hostilities as long as the stolen animal remained in his possesfion. And, that the messenger might see that I was in earnest, before he left me, I fent the carpenter to break up three or four canoes that lay ashore at the head of the harbour. The plank was carried on board, as materials for building a house for Omai, at the place where he intended to fettle. I afterward went, properly accompanied, to the next harbour, where we broke up three or four more canoes, and burnt an equal number; and then returned on board about feven in the evening. On my arrival, I found that the goat had been brought back, about half an hour before; and, on inquiry, it appeared that it had come from the very place where I had been told, the day before, by the inhabitants, that they knew nothing of it. But in confequence of the message I fent to the Chief in the morning, it was judged prudent to trifle with me no longer.

Thus ended this troublesome, and rather unfortunate, business; which could not be more regretted on the part of the
natives, than it was on mine. And it grieved me to reslect,
that, after resusing the pressing solicitations of my friends
at Otaheite to favour their invasion of this island, I should,
so soon, find myself reduced to the necessity of engaging in
hostilities against its inhabitants, which, perhaps, did them
more mischief than they had suffered from Towha's expedition.

The

## THE PACIFIC OCEAN.

The next morning, our intercourse with the natives was renewed; and several canoes brought, to the ships, breadfruit and cocoa-nuts to barter; from whence it was natural for me to draw this conclusion, that they were conscious it was their own fault, if I had treated them with severity; and that the cause of my displeasure being removed, they had a full considence that no further mischief would ensue. About nine o'clock, we weighed with a breeze down the harbour; but it proved so faint and variable, that it was noon before we got out to sea, when I steered for Huaheine, attended by Omai in his canoe. He did not depend entirely upon his own judgment, but had got on board a pilot. I observed, that they shaped as direct a course for the island as I could do.

October. Saturday 11.

At Eimeo we abundantly supplied the ships with fire-wood. We had not taken in any at Otaheite, where the procuring this article would have been very inconvenient; there not being a tree at Matavai, but what is useful to the inhabitants. We also got here good store of refreshments, both in hogs and vegetables; that is, bread-fruit and cocoanuts; little else being in season. I do not know that there is any difference between the produce of this island and of Otaheite; but there is a very striking difference in their women, that I can by no means account for. Those of Eimeo are of low stature, have a dark hue; and, in general, forbidding features. If we met with a fine woman amongst them, we were sure, upon enquiry, to find that she had come from some other island.

The general appearance of Eimeo is very different from that of Otaheite. The latter rifing in one steep hilly body, has little low land, except some deep valleys; and the flat bor-Vol. II.

der that furrounds the greatest part of it, toward the sea-Eimeo, on the contrary, has hills running in different directions, which, are very fleep and rugged, leaving, in the interspaces, very large valleys, and gently-rising grounds about their fides. These hills, though of a rocky disposition, are, in general, covered, almost to their tops, with trees; but the lower parts, on the fides, frequently only with fern. At the bottom of the harbour, where we lay, the ground rifes gently to the foot of the hills which run across nearly in the middle of the island; but its flat border, on each fide, at a very small distance from the sea. becomes quite steep. This gives it a romantic cast, which renders it a prospect superior to any thing we saw at Otaheite. The foil, about the low grounds, is a yellowish and pretty stiff mould; but, upon the lower hills, it is blacker and more loofe: and the stone that composes the hills is. when broken, of a blueish colour, but not very compact texture, with some particles of glimmer interspersed. These particulars feem worthy of observation. Perhaps the reader will think differently of my judgment, when I add, that, near the station of our ships, were two large stones, or rather rocks, concerning which the natives have fome fuperstitious notions. They consider them as Eatonas, or Divinities; faying, that they are brother and fifter, and that they came, by fome fupernatural means, from Ulietea.

## CHAP. VI.

Arrival at Huaheine.—Council of the Chiefs.—Omai's Offerings, and Speech to the Chiefs.—His Establishment in this Island agreed to.—A House built, and Garden planted for him.—Singularity of his Situation.

—Measures taken to insure his Safety.—Damage done by Cock-roaches on board the Ships.—A Thief detected and punished.—Fire-works exhibited.—Animals left with Omai.—His Family.—Weapons.—Inscription on his House.—His Behaviour on the Ship's leaving the Island.—Summary View of his Conduct and Character.—Account of the two New Zealand Youths.

Weather, at day-break, the next morning, we faw Huaheine, extending from South West by West, half West, to West by North. At noon, we anchored at the North entrance of Owharre harbour \*, which is on the West side of the island. The whole afternoon was spent in warping the ships into a proper birth, and mooring. Omai entered the harbour just before us, in his canoe, but did not land. Nor did he take much notice of any of his countrymen, though many crowded to see him; but far more of them came off to the ships, insomuch that we could hardly work on account of their numbers. Our passengers pre-

October. Sunday 12.

<sup>\*</sup> See a plan of this harbour in Hawkefworth's Collection, Vol. ii. p. 248.

fently acquainted them with what we had done at Eimeo, and multiplied the number of houses and canoes that we had destroyed, by ten at least. I was not forry for this exaggerated account; as I saw, that it made a great impression upon all who heard it; so that I had hopes it would induce the inhabitants of this island to behave better to us, than they had done during my former visits.

While I was at Otaheite, I had learned that my old friend Oree was no longer the Chief of Huaheine; and that, at this time, he refided at Ulietea. Indeed, he never had been more than regent during the minority of Taireetareea, the prefent Earee rahie; but he did not give up the regency, till he was forced. His two fons, Opoony and Towha, were the first who paid me a visit, coming on board before the ship was well in the harbour, and bringing a present with them.

Monday 13.

Our arrival brought all the principal people of the island to our ships, on the next morning, being the 13th. This was just what I wished, as it was high time to think of settling Omai; and the presence of these Chiefs, I guessed, would enable me to do it in the most satisfactory manner. He now feemed to have an inclination to establish himself at Ulietea; and if he and I could have agreed about the mode of bringing that plan to bear, I should have had no objection to adopt it. His father had been dispossessed by the men of Bolabola, when they conquered Ulietea, of some land in that island; and I made no doubt of being able to get it reftored to the fon in an amicable manner. For that purpose it was necessary, that he should be upon good terms with those who now were masters of the island; but he was too great a patriot to liften to any fuch thing; and was vain

vain enough to suppose, that I would reinstate him in his forfeited lands by force. This made it impossible to fix him at Ulietea, and pointed out to me Huaheine as the proper place. I, therefore, resolved to avail myself of the presence of the chief men of the island, and to make this proposal to them.

October.

After the hurry of the morning was over, we got ready to pay a formal visit to Taireetareea, meaning then to introduce this business. Omai dressed himself very properly on the occasion; and prepared a handsome present for the Chief himself, and another for his Eatooa. Indeed, after he had got clear of the gang that furrounded him at Otaheite, he behaved with fuch prudence as to gain refpect. Our landing drew most of our visiters from the ships; and they, as well as those that were on shore, assembled in a large house. The concourse of people, on this occasion, was very great; and, amongst them, there appeared to be a greater proportion of personable men and women than we had ever seen in one affembly at any of these new islands. Not only the bulk of the people feemed, in general, much flouter and fairer than those of Otaheite, but there was also a much greater number of men who appeared to be of confequence, in proportion to the extent of the island; most of whom had exactly the corpulent appearance of the Chiefs of Wateeo. We waited some time for Taircetareea, as I would do nothing till the Earee rabie came; but when he appeared, I found that his presence might have been dispensed with, as he was not above eight or ten years of age. Omai, who flood at a little diffance from this circle of great men, began with making his offering to the Gods, confifting of red feathers, cloth, &c. Then followed another offering, which was to be given to the Gods by the Chief; and, after that,

feveral other small pieces and tusts of red feathers were prefented. Each article was laid before one of the company, who, I understood, was a priest, and was delivered with a set speech or prayer, spoken by one of Omai's friends, who sat by him, but mostly dictated by himself. In these prayers, he did not forget his friends in England, nor those who had brought him safe back. The Earee rabie no Pretane, Lord Sandwich Toote, Tatee\*, were mentioned in every one of them. When Omai's offerings and prayers were finished, the priest took each article, in the same order in which it had been laid before him, and after repeating a prayer, sent it to the morai; which, as Omai told us, was at a great distance, otherwise the offerings would have been made there.

These religious ceremonies having been performed, Omai sat down by me, and we entered upon business, by giving the young Chief my present, and receiving his in return; and, all things considered, they were liberal enough, on both sides. Some arrangements were next agreed upon, as to the manner of carrying on the intercourse betwixt us; and I pointed out the mischievous consequences that would attend their robbing us, as they had done during my former visits. Omai's establishment was then proposed to the assembled Chiefs.

He acquainted them, "That he had been carried by us into our country, where he was well received by the great King and his Earees, and treated with every mark of regard and affection, while he staid amongst us; that he had been brought back again, enriched, by our liberality, with a variety of articles, which would prove very useful to his

<sup>\*</sup> Cook and Clerke.

October:

countrymen; and that, besides the two horses which were to remain with him, several other new and valuable animals had been left at Otaheite, which would soon multiply, and furnish a sufficient number for the use of all the islands in the neighbourhood. He then signified to them, that it was my earnest request, in return for all my friendly offices, that they would give him a piece of land, to build a house upon, and to raise provisions for himself and servants; adding, that, if this could not be obtained for him in Huaheine, either by gift or by purchase, I was determined to carry him to Ulietea, and six him there."

Perhaps I have here made a better speech for my friend, than he actually delivered; but thefe were the topics I dictated to him. I observed, that what he concluded with, about carrying him to Ulietea, feemed to meet with the approbation of all the Chiefs; and I inftantly faw the reason: Omai had, as I have already mentioned, vainly flattered himself, that I meant to use force in restoring him to his father's lands in Ulietea, and he had talked idly, and without any authority from me, on this subject, to some of the present affembly; who dreamed of nothing less than a hoftile invasion of Ulietea, and of being assisted by me to drive the Bolabola men out of that island. It was of consequence, therefore, that I should undeceive them; and, in order to this, I fignified, in the most peremptory manner, that I neither would affift them in such an enterprize, nor suffer it to be put in execution, while I was in their feas; and that, if Omai fixed himfelf in Ulietea, he must be introduced as a friend, and not forced upon the Bolabola men as their conqueror.

This declaration gave a new turn to the fentiments of the council. One of the Chiefs immediately expressed himself

to this effect: "That the whole island of Huaheine, and every thing in it, were mine; and that, therefore, I might give what portion of it I pleased to my friend." Omai, who, like the rest of his countrymen, feldom fees things beyond the present moment, was greatly pleased to hear this; thinking, no doubt, that I should be very liberal, and give him enough. But to offer what it would have been improper to accept, I confidered as offering nothing at all; and, therefore, I now defired, that they would not only affign the particular spot, but also the exact quantity of land, which they would allot for the fettlement. Upon this, some Chiefs. who had already left the affembly, were fent for; and, after a fhort confultation among themselves, my request was granted by general confent; and the ground immediately pitched upon, adjoining to the house where our meeting was held. The extent, along the shore of the harbour, was about two hundred yards; and its depth, to the foot of the hill, fomewhat more; but a proportional part of the hill was included in the grant.

This business being settled to the satisfaction of all parties, I set up a tent ashore, established a post, and erected the observatories. The carpenters of both ships were also set to work, to build a small house for Omai, in which he might secure the European commodities that were his property. At the same time, some hands were employed in making a garden for his use, planting shaddocks, vines, pine-apples, melons, and the seeds of several other vegetable articles; all of which I had the satisfaction of observing to be in a flourishing state before I left the island.

Omai now began feriously to attend to his own affairs, and repented heartily of his ill-judged prodigality while at Otaheite.

Otaheite. He found at Huaheine, a brother, a fister, and a brother-in-law; the fister being married. But these did not plunder him, as he had lately been by his other relations. I was forry, however, to discover, that, though they were too honest to do him any injury, they were of too little confequence in the island to do him any positive good. They had neither authority nor influence to protect his person, or his property; and, in that helpless situation, I had reason to apprehend, that he run great risk of being stripped of every thing he had got from us, as soon as he should cease to have us within his reach, to enforce the good behaviour of his countrymen, by an immediate appeal to our irressistible power.

A man who is richer than his neighbours is fure to be envied, by numbers who wish to see him brought down to their own level. But in countries where civilization, law, and religion, impose their restraints, the rich have a reasonable ground of fecurity. And, besides, there being, in all fuch communities, a diffusion of property, no single individual need fear, that the efforts of all the poorer fort can ever be united to injure him, exclusively of others who are equally the objects of envy. It was very different with Omai. He was to live amongst those who are strangers, in a great measure, to any other principle of action besides the immediate impulse of their natural feelings. But, what was his principal danger, he was to be placed in the very fingular fituation, of being the only rich man in the community to which he was to belong. And having, by a fortunate connection with us, got into his possession an accumulated quantity of a species of treasure which none of his countrymen could create by any art or industry of their own; while all coveted a share of this envied wealth, it VOL. II. was

was natural to apprehend, that all would be ready to join in attempting to strip its sole proprietor.

To prevent this, if possible, I advised him to make a proper distribution of some of his moveables, to two or three of the principal Chiefs; who, being thus gratified themfelves, might be induced to take him under their patronage, and protect him from the injuries of others. He promised to follow my advice; and I heard, with fatisfaction, before I failed, that this very prudent step had been taken. Not trufting, however, entirely to the operations of gratitude, I had recourse to the more forcible motive of intimidation. With this view, I took every opportunity of notifying to the inhabitants, that it was my intention to return to their island again, after being absent the usual time; and that, if I did not find Omai in the fame state of fecurity in which I was now to leave him, all those whom I should then difcover to have been his enemies, might expect to feel the weight of my refentment. This threatening declaration will, probably, have no inconfiderable effect. For our fucceffive vifits of late years have taught these people to believe, that our ships are to return at certain periods; and while they continue to be impressed with such a notion, which I thought it a fair stratagem to confirm, Omai has some prospect of being permitted to thrive upon his new plantation.

While we lay in this harbour, we carried ashore the bread, remaining in the bread-room, to clear it of vermin. The number of cock-roaches that infested the ship, at this time, is incredible. The damage they did us was very considerable; and every method devised by us to destroy them proved inessectual. These animals, which, at first, were a

nuisance, like all other insects, had now become a real pest; and so destructive, that few things were free from their ravages. If food of any kind was exposed, only for a few minutes, it was covered with them; and they foon pierced it full of holes, refembling a honeycomb. They were particularly destructive to birds, which had been stuffed and preferved as curiofities; and, what was worfe, were uncommonly fond of ink; fo that the writing on the labels, fastened to different articles, was quite eaten out; and the only thing that preferved books from them, was the closeness of the binding, which prevented these devourers getting between the leaves. According to Mr. Anderson's observations, they were of two forts, the blatta orientalis, and germanica. The first of these had been carried home in the thip from her former voyage, where they withflood the feverity of the hard winter in 1776, though she was in dock all the time. The others had only made their appearance fince our leaving New Zealand; but had increased so fast, that they now not only did all the mischief mentioned above, but had even got amongst the rigging; so that when a fail was loofened, thoufands of them fell upon the decks. The orientales, though in infinite numbers, fcarcely came out but in the night, when they made every thing in the cabins feem as if in motion, from the particular noise in crawling about. And, besides their disagreeable appearance, they did great mischief to our bread, which was so bespattered with their excrement, that it would have been badly relished by delicate feeders.

The intercourse of trade, and friendly offices, was carried on, between us and the natives, without being disturbed by any one accident; till the evening of the 22d, when a man Wednes. 22. found means to get into Mr. Bayly's observatory, and to

carry off a fextant, unobserved. As soon as I was made acquainted with the theft, I went ashore, and got Omai to apply to the Chiefs, to procure restitution. He did so; but they took no fleps toward it, being more attentive to a beeva, that was then acting, till I ordered the performers of the exhibition to defift. They were now convinced, that I was in earnest, and began to make some enquiry after the thief, who was fitting in the midst of them, quite unconcerned, infomuch that I was in great doubt of his being the guilty person; especially as he denied it. Omai, however, assuring me that he was the man, I fent him on board the ship, and there confined him. This raised a general ferment amongst the assembled natives; and the whole body fled, in fpite of all my endeavours to ftop them. Having employed Omai to examine the prisoner, with some difficulty he was brought to confess where he had hid the fextant; but, as it Thursday 23. was now dark, we could not find it till day-light the next morning, when it was brought back unhurt. After this, the natives recovered from their fright, and began to gather about us as usual. And, as to the thief, he appearing to be a hardened scoundrel, I punished him more severely than I had ever done any one culprit before. Befides having his head and beard shaved, I ordered both his ears to be cut off, and then difmiffed him.

Saturday 25.

This, however, did not deter him from giving us farther trouble; for, in the night between the 24th and 25th, a general alarm was spread, occasioned, as was said, by one of our goats being stolen by this very man. On examination, we found, that all was fafe in that quarter. Probably, the goats were fo well guarded, that he could not put his defign in execution. But his hostilities had succeeded against another object; and it appeared, that he had destroyed and carried

carried off feveral vines and cabbage-plants in Omai's grounds; and he publicly threatened to kill him, and to burn his house, as soon as we should leave the island. To prevent the fellow's doing me and Omai any more mischief, I had him feized, and confined again on board the ship, with a view of carrying him off the island; and it feemed to give general fatisfaction to the Chiefs, that I meant thus to dispose of him. He was from Bolabola; but there were too many of the natives here ready to affift him in any of his defigns, whenever he should think of executing them. I had always met with more troublesome people in Huaheine, than in any other of the neighbouring islands; and it was only fear, and the want of opportunities, that induced them to behave better now. Anarchy feemed to prevail amongst them. Their nominal fovereign the Earee rabie, as I have before obferved, was but a child; and I did not find, that there was any one man, or fet of men, who managed the government for him; fo that, whenever any mifunderstanding happened between us, I never knew, with fufficient precifion, where to make application, in order to bring about an accommodation, or to procure redrefs. The young Chief's mother would, indeed, fometimes exert herfelf; but I did not perceive that she had greater authority than many others.

Omai's house being nearly finished, many of his moveables were carried ashore on the 26th. Amongst a variety of Sunday 26. other useless articles was a box of toys, which, when exposed to public view, seemed greatly to please the gazing multitude. But, as to his pots, kettles, dishes, plates, drinking-mugs, glaffes, and the whole train of our domestic accomodations, hardly any one of his countrymen would fo much as look at them. Omai himfelf now began to think

that they were of no manner of use to him; that a baked hog was more savory food than a boiled one; that a plantain-leaf made as good a dish or plate as pewter; and that a cocoa-nut shell was as convenient a goblet as a black-jack. And, therefore, he very wisely disposed of as many of these articles of English furniture for the kitchen and pantry, as he could find purchasers for, amongst the people of the ships; receiving from them, in return, hatchets, and other iron tools, which had a more intrinsic value in this part of the world, and added more to his distinguishing superiority over those with whom he was to pass the remainder of his days.

Tuefday 28.

In the long lift of the prefents bestowed upon him in England, fire-works had not been forgot. Some of these we exhibited, in the evening of the 28th, before a great concourse of people, who beheld them with a mixture of pleasure and fear. What remained, after the evening's entertainment, were put in order, and left with Omai, agreeably to their original destination. Perhaps we need not lament it as a ferious misfortune, that the far greater share of this part of his cargo, had been already expended in exhibitions at other islands, or rendered useless by being kept so long.

Thursday 30.

Between midnight and four in the morning of the 30th, the Bolabola man, whom I had in confinement, found means to make his escape out of the ship. He carried with him the shackle of the bilboo-bolt that was about his leg, which was taken from him, as soon as he got on shore, by one of the Chiefs, and given to Omai; who came on board, very early in the morning, to acquaint me that his mortal enemy was again let loose upon him. Upon enquiry, it appeared, that not only the sentry placed over the prisoner, but the whole watch, upon the quarter deck where he was confined, had laid themselves down to sleep. He seized the opportu-

mity to take the key of the irons out of the binnacle-drawer, where he had feen it put, and fet himfelf at liberty. This escape convinced me, that my people had been very remiss in their night-duty; which made it necessary to punish those who were now in fault, and to establish some new regulations to prevent the like negligence for the future. I was not a little pleased to hear, afterward, that the fellow who escaped, had transported himself to Ulietea; in this, seconding my views of putting him a second time in irons.

As foon as Omai was fettled in his new habitation, I began to think of leaving the island; and got every thing off from the shore, this evening, except the horse and mare, and a goat big with kid; which were left in the possession of our friend, with whom we were now finally to part. I also gave him a boar and two sows of the English breed; and he had got a sow or two of his own. The horse covered the mare while we were at Otaheite; so that I consider the introduction of a breed of horses into these islands, as likely to have succeeded, by this valuable present.

The history of Omai will, perhaps, interest a very numerous class of readers, more than any other occurrence of a voyage, the objects of which do not, in general, promise much entertainment. Every circumstance, therefore, which may serve to convey a satisfactory account of the exact situation in which he was left, will be thought worth preferving; and the following particulars are added, to complete the view of his domestic establishment. He had picked up at Otaheite four or five Toutous; the two New Zealand youths remained with him; and his brother, and some others, joined him at Huaheine: so that his family consisted already of eight or ten persons; if that can be called a family, to which

which not a fingle female, as yet, belonged; nor, I doubt, was likely to belong, unless its master became less volatile. At present, Omai did not seem at all disposed to take unto himself a wife.

The house which we erected for him was twenty-four feet by eighteen; and ten feet high. It was composed of boards, the spoils of our military operations at Eimeo; and, in building it, as few nails, as possible, were used, that there might be no inducement, from the love of iron, to pull it down. It was settled, that immediately after our departure, he should begin to build a large house after the fashion of his country; one end of which was to be brought over that which we had erected, so as to enclose it entirely for greater security. In this work, some of the Chiefs promised to assist him; and, if the intended building should cover the ground which he marked out, it will be as large as most upon the island.

His European weapons confifled of a musket, bayonet, and cartouch-box; a fowling-piece; two pair of pistols; and two or three swords or cutlasses. The possession of these made him quite happy; which was my only view in giving him such presents. For I was always of opinion, that he would have been happier without fire-arms, and other European weapons, than with them; as such implements of war, in the hands of one, whose prudent use of them I had some grounds for mistrusting, would rather encrease his dangers than establish his superiority. After he had got on shore every thing that belonged to him, and was settled in his house, he had most of the officers of both ships, two or three times, to dinner; and his table was always well supplied with the very best provisions that the island produced.

Before

Before I failed, I had the following inscription cut upon the outside of his house:

October.

November. Sunday 2.

Georgius Tertius, Rex, 2 Novembris, 1777.

Naves { Refolution, Jac. Cook, Pr.

Discovery, Car. Clerke, Pr.

On the fecond of November, at four in the afternoon, I took the advantage of a breeze, which then fprung up at East, and failed out of the harbour. Most of our friends remained on board till the ships were under fail; when, to gratify their curiofity, I ordered five guns to be fired. They then all took their leave, except Omai, who remained till we were at fea. We had come to fail by a hawfer fastened to the shore. In casting the ship, it parted, being cut by the rocks, and the outer end was left behind; as those who cast it off, did not perceive that it was broken; so that it became necessary to fend a boat to bring it on board. In this boat, Omai went ashore, after taking a very affectionate farewel of all the officers. He fuffained himself with a manly resolution, till he came to me. Then his utmost efforts to conceal his tears failed; and Mr. King, who went in the boat, told me, that he wept all the time in going ashore.

It was no fmall fatisfaction to reflect, that we had brought him fafe back to the very fpot from which he was taken. And, yet, fuch is the strange nature of human affairs, that it is probable we left him in a less desirable situation, than he was in before his connexion with us. I do not, by this, mean, that, because he has tasted the sweets of civilized life, he must become more miserable from being obliged to abandon all thoughts of continuing them. I consine myself to this single disagreeable circumstance, that the advantages

VOL. II.

P

he

he received from us, have placed him in a more hazardous fituation, with respect to his personal safety. Omai, from being much careffed in England, loft fight of his original condition; and never confidered in what manner his acquifitions, either of knowledge or of riches, would be eftimated by his countrymen, at his return; which were the only things he could have to recommend him to them now, more than before, and on which he could build either his future greatness or happiness. He seemed even to have mistaken their genius in this respect; and, in some measure, to have forgotten their customs; otherwise he must have known the extreme difficulty there would be in getting himself admitted as a person of rank, where there is, perhaps, no instance of a man's being raised from an inferior station by the greatest merit. Rank feems to be the very foundation of all distinction here, and, of its attendant, power; and fo pertinaciously, or rather blindly adhered to, that, unless a person has some degree of it, he will certainly be despised and hated, if he assumes the appearance of exercifing any authority. This was really the case, in some measure, with Omai; though his countrymen were pretty cautious of expressing their sentiments while we remained amongst them. Had he made a proper use of the presents he brought with him from England, this, with the knowledge he had acquired by travelling fo far, might have enabled him to form the most useful connections. But we have given too many instances, in the course of our narrative, of his childish inattention to this obvious means of advancing his interest. His schemes feemed to be of a higher, though ridiculous nature; indeed, I might fay, meaner; for revenge, rather than a defire of becoming great, appeared to actuate him from the beginning.

beginning. This, however, may be excused, if we consider that it is common to his countrymen. His father was, doubtlefs, a man of confiderable property in Ulietea, when that island was conquered by those of Bolabola; and, with many others, fought refuge in Huaheine, where he died, and left Omai, with fome other children; who, by that means, became totally dependent. In this fituation he was taken up by Captain Furneaux, and carried to England. Whether he really expected, from his treatment there, that any affiftance would be given him against the enemies of his father and his country; or whether he imagined that his own perfonal courage, and superiority of knowledge, would be sufficient to disposses the conquerors of Ulietea, is uncertain; but from the beginning of the voyage, this was his constant theme. He would not listen to our remonstrances on fo wild a determination; but flew into a passion, if more moderate and reasonable counsels were proposed for his advantage. Nay, fo infatuated and attached to his favourite scheme was he, that he affected to believe these people would certainly quit the conquered island, as foon as they should hear of his arrival in Otaheite. As we advanced, however, on our voyage, he became more fensible of his error; and, by the time we reached the Friendly Islands, had even fuch apprehensions of his reception at home, that, as I have mentioned in my journal, he would fain have staid behind at Tongataboo, under Feenou's protection. At these islands, he squandered away much of his European treasure very unnecessarily; and he was equally imprudent, as I also took notice of above, at Tiaraboo, where he could have no view of making friends, as he had not any intention of remaining there. At Matavai, he continued the fame inconfiderate behaviour, till I absolutely put a stop to his profufion:

November.

fion; and he formed fuch improper connections there, that Otoo, who was, at first, much disposed to countenance him, afterward openly expressed his dislike of him, on account of his conduct. It was not, however, too late to recover his favour; and he might have fettled, to great advantage, in Otaheite, as he had formerly lived feveral years there, and was now a good deal noticed by Towha, whose valuable present, of a very large double canoe, we have seen above. The objection to admitting him to fome rank would have also been much lessened, if he had fixed at Otaheite; as a native will always find it more difficult to accomplish such a change of state amongst his countrymen, than a stranger, who naturally claims respect. But Omai remained undetermined to the last, and would not, I believe, have adopted my plan of fettlement in Huaheine, if I had not fo explicitly refused to employ force in restoring him to his father's possessions. Whether the remains of his European wealth, which, after all his improvident waste, was still considerable, will be more prudently administered by him, or whether the fleps I took, as already explained, to infure him protection in Huaheine, shall have proved effectual, must be left to the decision of future navigators of this Ocean; with whom it cannot but be a principal object of curiofity to trace the future fortunes of our traveller. At present, I can only conjecture, that his greatest danger will arise from the very impolitic declarations of his antipathy to the inhabitants of Bolabola. For these people, from a principle of jealousy, will, no doubt, endeavour to render him obnoxious to those of Huaheine; as they are at peace with that island at prefent, and may eafily effect their defigns, many of them living there. This is a circumstance, which, of all others, he might, the most easily, have avoided. For they were not only

only free from any aversion to him, but the person, mentioned before, whom we found at Tiaraboo as an ambasfador, priest, or God, absolutely offered to reinstate him in the property that was formerly his father's. But he resused this peremptorily; and, to the very last, continued determined to take the first opportunity that offered of satisfying his revenge in battle. To this, I guess, he is not a little spurred by the coat of mail he brought from England; clothed in which, and in possession of some fire-arms, he fancies that he shall be invincible.

Whatever faults belonged to Omai's character, they were more than overbalanced by his great good nature and docile disposition. During the whole time he was with me, I very feldom had reason to be seriously displeased with his general conduct. His grateful heart always retained the highest sense of the favours he had received in England; nor will he ever forget those who honoured him with their protection and friendship, during his stay there. He had a tolerable share of understanding, but wanted application and perfeverance to exert it; fo that his knowledge of things was very general, and, in many inflances, imperfect. He was not a man of much observation. There were many useful arts, as well as elegant amusements, amongst the people of the Friendly Islands, which he might have conveyed to his own; where they probably would have been readily adopted, as being so much in their own way. But I never found that he used the least endeavour to make himself master of any one. This kind of indisference is, indeed, the characteristic foible of his nation. Europeans have visited them, at times, for these ten years past; yet we could not discover the slightest trace of any attempt to profit by this intercourse; nor have they hitherto copied after

after us in any one thing. We are not, therefore, to expect that Omai will be able to introduce many of our arts and customs amongst them, or much improve those to which they have been long habituated. I am consident, however, that he will endeavour to bring to perfection the various fruits and vegetables we planted, which will be no small acquisition. But the greatest benefit these islands are likely to receive from Omai's travels, will be in the animals that have been left upon them; which, probably, they never would have got, had he not come to England. When these multiply, of which I think there is little doubt, Otaheite, and the Society Islands, will equal, if not exceed, any place in the known world, for provisions.

Omai's return, and the fubstantial proofs he brought back with him of our liberality, encouraged many to offer themfelves as volunteers to attend me to *Pretane*. I took every opportunity of expressing my determination to reject all such applications. But, notwithstanding this, Omai, who was very ambitious of remaining the only great traveller, being afraid lest I might be prevailed upon to put others in a situation of rivalling him, frequently put me in mind, that Lord Sandwich had told him, no others of his countrymen were to come to England.

If there had been the most distant probability of any ship being again sent to New Zealand, I would have brought the two youths of that country home with me; as both of them were very desirous of continuing with us. Tiarooa, the eldest, was an exceedingly well disposed young man, with strong natural sense, and capable of receiving any instruction. He seemed to be fully sensible of the inferiority of his own country to these islands, and resigned himself,

though perhaps with reluctance, to end his days, in ease and plenty, in Huaheine. But the other was so strongly attached to us, that he was taken out of the ship, and carried ashore by force. He was a witty, smart boy; and, on that account, much noticed on board.

to any one of any or habitante in the garding many

deres of patrolic flower and Children in

November.

dwags, perhaps with reinclance, to end his days, in cafe and pleases in the order was for fivengly afternet to us, the order was for fivengly afternet to us, that he was taken out of the filling, and carried

ch'mo bas gved C H A P. VII.

Arrival at Ulietea.—Astronomical Observations.—A Marine deserts, and is delivered up.—Intelligence from Omai.
—Instructions to Captain Clerke.—Another Desertion of a Midshipman and a Seaman.—Three of the chief Persons of the Island confined on that Account.—A Design to seize Captains Cook and Clerke, discovered.—The two Deserters brought back, and the Prisoners released.—The Ships sail.—Refreshments received at Ulietea.—Present and former State of that Island.—Account of its dethroned King, and of the late Regent of Huabeine.

November.

HE boat which carried Omai ashore, never to join us again, having returned to the ship, with the remainder of the hawser, we hoisted her in, and immediately stood over for Ulietea, where I intended to touch next. At ten o'clock at night, we brought to, till four the next morning, when we made sail round the South end of the island, for the harbour of Ohamaneno\*. We met with calms and light airs of wind, from different directions, by turns; so that, at noon, we were still a league from the entrance of the harbour. While we were thus detained, my old friend Oreo, Chief of the island, with his son, and Pootoe, his sonin-law, come off to visit us.

Being

<sup>\*</sup> See a plan of this harbour, in Hawkesworth's Collection, Vol. ii. p. 248.

Being resolved to push for the harbour, I ordered all the boats to be hoisted out, and fent them a-head to tow, being affifted by a flight breeze from the Southward. This breeze failed too foon, and being fucceeded by one from the Eaft, which blew right out of the harbour, we were obliged to come to an anchor, at its entrance, at two o'clock, and to warp in, which employed us till night fet in. As foon as we were within the harbour, the ships were surrounded with canoes filled with people, who brought hogs and fruit to barter with us for our commodities; fo that, wherever we went, we found plenty.

November.

Next morning, being the 4th, I moored the ship, head Tuosday 4. and stern, close to the North shore, at the head of the harbour; hauled up the cables on deck; and opened one of the ballast-ports. From this a slight stage was made to the land, being at the distance of about twenty feet, with a view to get clear of some of the rats that continued to infest us. The Discovery moored along-side the South shore for the fame purpose. While this work was going forward, I returned Oreo's visit. The present I made him, on the occafion, confifted of a linen gown, a shirt, a red-feathered cap from Tongataboo, and other things of less value. I then brought him, and some of his friends, on board to dinner.

On the 6th, we fet up the observatories, and got the neces- Thursday 6. fary instruments on shore. The two following days, we observed the fun's azimuths, both on board and ashore, with all the compasses, in order to find the variation; and in the night of the latter, observed an occultation of & Capricorni, by the moon's dark limb. Mr. Bayly and I agreed in fixing the time of its happening, at fix minutes and fifty-four feconds and a half, past ten o'clock. Mr. King made it half a fecond fooner. Mr. Bayly observed with the achromatic tele-

VOL. II.

fcope

fcope belonging to the Board of Longitude; Mr. King, with the reflector belonging also to the Board; and I made use of my own reflector, of eighteen inches. There was also an immersion of a Capricorni behind the moon's dark limb, some time before; but it was observed by Mr. Bayly alone. I attempted to trace it, with a small achromatic; but found its magnifying power not sufficient.

Wednes. 12. Thursday 13.

Priday 14.

Saturday Ir

Nothing worthy of note happened, till the night between the 12th and 13th, when John Harrison, a marine, who was fentinel at the observatory, deferted; carrying with him his musquet and accourrements. Having in the morning got intelligence which way he had moved off, a party was fent after him; but they returned in the evening, after an ineffectual enquiry and fearch. The next day, I applied to the Chief to interest himself in this matter. He promised to fend a party of his men after him, and gave me hopes that he should be brought back the same day. But this did not happen; and I had reason to suspect, that no steps had been taken by him. We had, at this time, a great number of the natives about the ships, and some thefts were committed: the confequence of which being dreaded by them, very few visiters came near us the next morning. The Chief himself joined in the alarm, and he and his whole family fled. I thought this a good opportunity to oblige them to deliver up the deferter; and having got intelligence that he was at a place called Hamoa, on the other fide of the island, I went thither with two armed boats, accompanied by one of the natives; and, in our way, we found the Chief, who also embarked with me. I landed about a mile and a half from the place, with a few people, and marched brifkly up to it, lest the fight of the boats should give the alarm, and allowthe man time to escape to the mountains. But this precaution

tion was unnecessary; for the natives there had got information of my coming, and were prepared to deliver him up.

November.

I found Harrison, with the musquet lying before him. fitting between two women, who, the moment that I entered the house, rose up to plead in his behalf. As it was highly proper to discourage such proceedings, I frowned upon them, and bid them begone. Upon this they burst into tears, and walked off. Paha, the Chief of the diffrict, now came with a plantain tree, and a fucking pig, which he would have prefented to me, as a peace-offering. I re-Jected it, and ordered him out of my fight; and having embarked, with the deferter, on board the first boat that arrived, returned to the ships. After this, harmony was again restored. The fellow had nothing to say in his defence, but that the natives had enticed him away; and this might in part be true, as it was certain, that Paha, and also the two women above-mentioned, had been at the ship the day before he deferted. As it appeared, that he had remained upon his post, till within a few minutes of the time when he was to have been relieved, the punishment that I inflicted upon him was not very fevere.

Though we had separated from Omai, we were still near enough to have intelligence of his proceedings; and I had defired to hear from him. Accordingly, about a fortnight after our arrival at Ulietea, he sent two of his people in a canoe; who brought me the satisfactory intelligence, that he remained undisturbed by the people of the island, and that every thing went well with him, except that his goat had died in kidding. He accompanied this intelligence, with a request, that I would send him another goat, and

Q 2 .

Tuefday 18.

Wednef. 19.

two axes. Being happy to have this additional opportunity of ferving him, the messengers were sent back to Huaheine, on the 18th, with the axes, and two kids, male and female, which were spared for him out of the Discovery.

The next day, I delivered to Captain Clerke instructions how to proceed, in case of being separated from me, after leaving these islands; and it may not be improper to give them a place here.

By Captain James Cook, Commander of his Majesty's Sloop the Resolution.

"WHEREAS the passage from the Society Islands, to the Northern coast of America, is of considerable length, both in distance and in time, and as a part of it must be performed in the very depth of winter, when gales of wind and bad weather must be expected, and may, possibly, occasion a separation, you are to take all imaginable care to prevent this. But if, notwithstanding all our endeavours to keep company, you should be separated from me, you are first to look for me where you last saw me. Not seeing me in sive days, you are to proceed (as directed by the instructions of their Lordships, a copy of which you have already received) for the coast of New Albion; endeavouring to fall in with it in the latitude of 45°.

In that latitude, and at a convenient distance from the land, you are to cruize for me ten days. Not seeing me in that time, you are to put into the first convenient port, in or to the North of that latitude, to recruit your wood and water, and to procure refreshments.

During your stay in port, you are constantly to keep a good look-out for me. It will be necessary, therefore, to make

make choice of a flation, fituated as near the fea-coast as is possible, the better to enable you to see me, when I shall appear in the offing.

November.

If I do not join you before the 1st of next April, you are to put to sea, and proceed Northward to the latitude 56°; in which latitude, and at a convenient distance from the coast, never exceeding sifteen leagues, you are to cruize for metall the 10th of May.

Not feeing me in that time, you are to proceed North-ward, and endeavour to find a passage into the Atlantic Ocean, through Hudson's or Bassin's Bays, as directed by the above-mentioned instructions.

But if you should fail in finding a passage through either of the said bays, or by any other way, as the season of the year may render it unsafe for you to remain in high latitudes, you are to repair to the harbour of St. Peter and St. Paul, in Kamtschatka, in order to refresh your people, and to pass the winter.

But, nevertheless, if you find, that you cannot procure the necessary refreshments at the said port, you are at liberty to go where you shall judge most proper; taking care, before you depart, to leave with the Governor an account of your intended destination, to be delivered to me upon my arrival: And in the spring of the ensuing year, 1779, you are to repair back to the above-mentioned port, endeavouring to be there by the 10th of May, or sooner.

If, on your arrival, you receive no orders from, or account of me, so as to justify your pursuing any other measures than what are pointed out in the before mentioned instructions, your future proceedings are to be governed by them.

You

You are also to comply with such parts of said instructions, as have not been executed, and are not contrary to these orders. And in case of your inability, by sickness or otherwise, to carry these, and the instructions of their Lordships, into execution, you are to be careful to leave them with the next officer in command, who is hereby required to execute them in the best manner he can.

Given under my hand, on board the Resolution, at Ulietea, the 18th Day of November 1777.

J. COOK."

" To Captain Charles Clerke, Commander of his Majesty's Sloop, the Discovery."

While we lay moored to the shore, we heeled, and scrubbed both sides of the bottoms of the ships. At the same time, we fixed some tin-plates under the binds; first taking off the old sheathing, and putting in a piece unfilled, over which the plates were nailed. These plates I had from the ingenious Mr. Pelham, Secretary to the Commissioners for Victualling his Majesty's Navy; with a view of trying whether tin would answer the same end as copper, on the bottoms of ships.

Monday 24.

On the 24th in the morning, I was informed that a midfhipman, and a feaman, both belonging to the Difcovery,
were missing. Soon after, we learnt from the natives, that
they went away in a canoe the preceding evening, and
were, at this time, at the other end of the island. As the
midshipman was known to have expressed a desire to remain
at these islands, it seemed pretty certain, that he and his
companion had gone off with this intention; and Captain
Clerke set out in quest of them with two armed boats, and
a party of marines. His expedition proved fruitless; for he
returned

returned in the evening, without having got any certain intelligence where they were. From the conduct of the natives, Captain Clerke feemed to think, that they intended to conceal the deferters; and, with that view, had amused him with false information the whole day, and directed him to fearch for them in places where they were not to be The Captain judged right; for, the next morning, we were told, that our runaways were at Otaha. As these two were not the only persons in the ships who wished to end their days at these favourite islands, in order to put a stop to any further desertion, it was necessary to get them back at all events; and that the natives might be convinced that I was in earnest, I resolved to go after them myself; having observed, from repeated instances, that they feldom offered to deceive me with false information.

Accordingly, I fet out, the next morning, with two arm- Tuefday 25: ed boats; being accompanied by the Chief himself. I proceeded, as he directed, without flopping any where, till we came to the middle of the East side of Otaha. There we put ashore; and Oreo dispatched a man before us, with orders to feize the deferters, and keep them till we should arrive with the boats. But when we got to the place where we expected to find them, we were told, that they had? quitted this ifland, and gone over to Bolabola the day before. I did not think proper to follow them thither; but returned to the ships; fully determined, however, to have recourse to a measure, which, I guessed, would oblige the natives to bring them back.

In the night, Mr. Bayly, Mr. King, and myfelf, observed an immersion of Jupiter's third fatellite. It happened, by the observation of

Wednef. 26.

Mr. Bayly and Mr. King observed, with Dollond's three and a half feet achromatic telescope, and with the greatest magnifying power. I observed, with a two-feer Gregorian reflector, made by Bird.

Soon after day-break, the Chief, his fon, daughter, and fon-in-law, came on board the Refolution. The three last I refolved to detain, till the two deferters should be brought back. With this view, Captain Clerke invited them to go on board his ship; and as soon as they arrived there, confined them in his cabin. The Chief was with me when the news reached him. He immediately acquainted me with it, supposing that this step had been taken without my knowledge, and confequently without my approbation. I inflantly undeceived him; and then he began to have apprehensions as to his own fituation, and his looks expressed the utmost perturbation of mind. But I foon made him easy as to this, by telling him, that he was at liberty to leave the Thip whenever he pleased, and to take such measures as he should judge best calculated to get our two men back; that, if he fucceeded, his friends on board the Discovery should be delivered up; if not, that I was determined to carry them away with me. I added, that his own conduct, as well as that of many of his people, in not only affifting thefe two

men to escape, but in being, even at this very time, assiduous in enticing others to follow them, would justify any step I could take to put a stop to such proceedings.

November.

This explanation of the motives upon which I acted, and which we found means to make Oreo and his people, who were present, fully comprehend, seemed to recover them, in a great measure, from that general consternation into which they were at first thrown. But, if relieved from apprehensions about their own safety, they continued under the deepest concern for those who were prisoners. Many of them went under the Discovery's stern in canoes, to bewail their captivity, which they did with long and loud exclamations. Poedooa! for so the Chief's daughter was called, resounded from every quarter; and the women seemed to vie with each other in mourning her fate, with more significant expressions of their grief than tears and cries; for there were many bloody heads upon the occasion.

Oreo himself did not give way to unavailing lamentations, but, instantly, began his exertions to recover our deserters, by dispatching a canoe to Bolabola, with a message to Opoony, the sovereign of that island, acquainting him with what had happened, and requesting him to seize the two fugitives, and send them back. The messenger, who was no less a man than the father of Pootoe, Oreo's son-in-law, before he set out, came to receive my commands. I strictly enjoined him not to return without the deserters; and to tell Opoony, from me, that, if they had lest Bolabola, he must send canoes to bring them back; for I suspected that they would not long remain in one place.

The confequence, however, of the prisoners was so great. that the natives did not think proper to truft to the return of our people for their release; or, at least, their impatience was fo great, that it hurried them to meditate an attempt which might have involved them in ftill greater diffress, had it not been fortunately prevented. Between five and fix o'clock in the evening, I observed that all their canoes, in and about the harbour, began to move off, as if fome fudden panic had feized them. I was ashore, abreast of the ship, at the time, and enquired, in vain, to find out the cause: till our people called to us from the Discovery, and told us, that a party of the natives had feized Captain Clerke and Mr. Gore, who had walked out a little way from the ships. Struck with the boldness of this plan of retaliation, which feemed to counteract me fo effectually in my own way, there was no time to deliberate. I inflantly ordered the people to arm; and, in less than five minutes, a strong party, under the command of Mr. King, was fent to refcue our two gentlemen. At the fame time, two armed boats, and a party under Mr. Williamson, went after the flying canoes, to cut off their retreat to the shore. These several detachments were hardly out of fight, before an account arrived that we had been misinformed; upon which I sent, and called them all in.

It was evident, however, from feveral corroborating circumstances, that the design of seizing Captain Clerke had really been in agitation amongst the natives. Nay, they made no secret in speaking of it the next day. But their first and great plan of operations was to have laid hold of me. It was my custom, every evening, to bathe in the fresh water. Very often I went alone; and always without arms. Ex-

pecting me to go, as usual, this evening, they had determined to feize me, and Captain Clerke too, if he had accompanied me. But I had, after confining Oreo's family, thought it prudent to avoid putting myfelf in their power; and had cautioned Captain Clerke, and the officers, not to go far from the ships. In the course of the afternoon, the Chief asked me, three several times, if I would not go to the bathing-place; and when he found, at last, that I could not be prevailed upon, he went off, with the rest of his people, in spite of all that I could do or say to stop him. But as I had no fuspicion, at this time, of their defign, I imagined that some sudden fright had seized them, which would, as usual, soon be over. Finding themselves disappointed as to me, they fixed on those who were more in their power. It was fortunate, for all parties, that they did not fucceed; and not less fortunate, that no mischief was done on the occasion. For not a musquet was fired, except two or three, to stop the canoes. To that firing, perhaps, Meffrs. Clerke and Gore owed their fafety \*; for, at that very instant, a party of the natives, armed with clubs, were advancing toward them; and on hearing the report of the musquets, they dispersed.

This conspiracy, as it may be called, was first discovered by a girl, whom one of the officers had brought from Huaheine. She, overhearing some of the Ulieteans say, that they would seize Captain Clerke and Mr. Gore, ran to acquaint the first of our people that she met with. Those who were charged with the execution of the design threat-

<sup>\*</sup> Perhaps they owed their fafety, principally, to Captain Clerke's walking with a pistol in his hand, which he once fired. This circumstance is omitted both in Captain Cook's and in Mr. Anderson's journal; but it is here mentioned on the authority of Captain King.

ened to kill her, as foon as we should leave the island, for disappointing them. Being aware of this, we contrived that her friends should come, some days after, and take her out of the ship, to convey her to a place of safety, where she might lie concealed, till they should have an opportunity of sending her back to Huaheine.

Thursday 27.

On the 27th, our observatories were taken down, and every thing we had ashore carried on board; the moorings of the ships were cast off; and we transported them a little way down the harbour, where they came to an anchor again. Toward the asternoon, the natives began to shake off their fears, gathering round, and on board, the ships, as usual; and the awkward transaction of the day before feemed to be forgotten on both sides.

Friday 28.

The following night, the wind blew in hard fqualls from South to East, attended with heavy showers of rain. In one of the squalls, the cable, by which the Resolution was riding, parted, just without the hawse. We had another anchor ready to let go; so that the ship was, presently, brought up again. In the afternoon, the wind became moderate; and we hooked the end of the best small bower cable, and got it again into the hawse.

Oreo, the Chief, being uneafy, as well as myfelf, that no account had been received from Bolabola, fet out, this evening, for that island, and defired me to follow down, the next day, with the ships. This was my intention; but the wind would not admit of our getting to sea. But the same wind which kept us in the harbour, brought Oreo back from Bolabola, with the two deferters. They had reached Oraha, the same night they deferted; but, sinding it impossible to get to any of the islands to the East-

ward (which was their intention), for want of wind, they had proceeded to Bolabola, and from thence to the small island Toobaee, where they were taken by the father of Pootoe, in consequence of the first message sent to Opoony. As soon as they were on board, the three prisoners were released. Thus ended an affair, which had given me much trouble and vexation. Nor would I have exerted myself so resolutely on the occasion, but for the reason before mentioned, and to save the son of a brother officer from being lost to his country.

November.

The wind continued constantly between the North and West, and confined us in the harbour, till eight o'clock in morning of the 7th of December; when we took the advantage of a light breeze which then sprung up at North East, and, with the assistance of all the boats, got out to sea with the Discovery in company.

December. Sunday 7.

During the last week, we had been visited by people from all parts of the island, who furnished us with a large stock of hogs and green plantains. So that the time we lay wind-bound in the harbour was not entirely lost; green plantains being an excellent substitute for bread, as they will keep good a fortnight, or three weeks. Besides this supply of provisions, we also completed our wood and water.

The inhabitants of Ulietea feemed, in general, smaller and blacker than those of the other neighbouring islands; and appeared also less orderly, which, perhaps, may be considered as the consequence of their having become subject to the natives of Bolabola. Oreo, their Chief, is only a fort of deputy of the sovereign of that island; and the conquest seems to have lessened the number of subordinate Chiefs resident among them; so that they are less immediately

under

under the infpection of those whose interest it is to enforce due obedience to authority. Ulietea, though now reduced to this humiliating state, was formerly, as we were told, the most eminent of this cluster of islands; and, probably, the first seat of government; for they say, that the present royal family of Otaheite is descended from that which reigned here, before the late revolution. Ooroo, the dethroned monarch of Ulietea, was still alive, when we were at Huaheine, where he resides, a royal wanderer, furnishing, in his person, an instance of the instability of power; but, what is more remarkable, of the respect paid by these people to particular families, and to the customs which have once conferred sovereignty; for they suffer Ooroo to preferve all the ensigns which they appropriate to majesty, though he has lost his dominions.

We faw a fimilar inflance of this while we were at Ulietea. One of the occasional visiters I now had, was my old friend Oree, the late Chief of Huaheine. He still preserved his consequence; came always at the head of a numerous body of attendants; and was always provided with such presents as were very acceptable. This Chief looked much better now than I had ever seen him, during either of my former voyages\*. I could account for his improving in health as he grew older, only from his drinking less copiously of the ava in his present station as a private gentleman, than he had been accustomed to do when he was regent.

<sup>\*</sup> Captain Cook had feen Oree in 1769, when he commanded the Endeavour; also twice, during his fecond voyage, in 1772.

## CHAP. VIII.

Arrival at Bolabola.— Interview with Opoony.—Reasons for purchasing Monsieur de Bougainville's Anchor.—Departure from the Society Islands.—Particulars about Bolabola—History of the Conquest of Otaba and Ulietea.—High Reputation of the Bolabola Men.—Animals left there, and at Ulietea.—Plentiful Supply of Provisions, and Manner of Salting Pork on board.—Various Reslections relative to Otabeite, and the Society Islands.—Astronomical and nautical Observations made there.

S foon as we had got clear of the harbour, we took our leave of Ulietea, and steered for Bolabola. The chief if not sole object I had in view, by visiting that island, was, to procure from its monarch, Opoony, one of the anchors which Monsieur de Bougainville had lost at Otaheite. This having afterward been taken up by the natives there, had, as they informed me, been fent by them as a present to that Chief. My desire to get possession of it did not arise from our being in want of anchors. But having expended all the hatchets, and other iron tools, which we had brought from England, in purchasing refreshments, we were now reduced to the necessity of creating a fresh assortment of trading articles, by fabricating them out of the spare iron.

1777. December-

we had on board; and, in such conversions, and in the occasional uses of the ships, great part of that had been already expended. I thought that Mr. de Bougainville's anchor would supply our want of this useful material; and I made no doubt that I should be able to tempt Opoony to part with it.

Oreo, and fix or eight men more from Ulietea, took a paffage with us to Bolabola. Indeed, most of the natives in general, except the Chief himself, would have gladly taken a passage with us to England. At sunset, being the length of the South point of Bolabola, we shortened fail, and spent the night making short boards. At day-break, on the 8th, we made fail for the harbour, which is on the West side of the island. The wind was scant, so that we had to ply up, and it was nine o'clock before we got near enough to send away a boat to sound the entrance. For I had thoughts of running the ships in, and anchoring for a day or two.

Monday 8.

When the boat returned, the Master, who was in her, reported, that though, at the entrance of the harbour the bottom was rocky, there was good ground within, and the depth of water twenty-seven and twenty-sive fathoms; and that there was room to turn the ships in, the channel being one third of a mile broad. In consequence of this report, we attempted to work the ships in. But the tide, as well as the wind, being against us, after making two or three trips, I found that it could not be done, till the tide should turn in our favour. Upon this, I gave up the design of carrying the ships into the harbour; and having ordered the boats to be got ready, I embarked in one of them, accompanied by Oreo and his companions; and was rowed in for the island.

We landed where the natives directed us; and, foon after, December. I was introduced to Opoony, in the midst of a great concourse of people. Having no time to lose, as soon as the necessary formality of compliments was over, I asked the Chief to give me the anchor, and produced the present I had prepared for him, confifting of a linen night-gown, a shirt, fome gauze handkerchiefs, a looking-glafs, fome beads, and other toys; and fix axes. At the fight of these last. there was a general outcry. I could only guess the cause, by Opoony's absolutely refusing to receive my present till I should get the anchor. He ordered three men to go and deliver it to me; and, as I underflood, I was to fend, by them, what I thought proper in return. With these messengers, we fet out in our boats for an island, lying at the North side of the entrance into the harbour, where the anchor had been deposited. I found it to be neither so large, nor so per-

While the boats were hoisting in, some of the natives came off, in three or four canoes, to see the ships, as they said. They brought with them a few cocoa-nuts, and one pig, which was the only one we got at the island. I make Vol. II.

North.

fect, as I expected. It had originally weighed seven hundred pounds, according to the mark that was upon it; but the ring, with part of the shank, and the two palms, were now wanting. I was no longer at a loss to guess the reason of Opoony's refusing my present. He, doubtless, thought that it so much exceeded the value of the anchor in its present state, that I should be displeased when I saw it. Be this as it may, I took the anchor as I found it, and sent him every article of the present that I at first intended. Having thus completed my negociation, I returned on board; and having hoisted in the boats, made sail from the island to the

no doubt, however, that, if we had flayed till the next day, we should have been plentifully supplied with provisions; and, I think, the natives would feel themselves disappointed, when they found that we were gone. But, as we had already a very good stock both of hogs and of fruit on board, and very little of any thing left to purchase more, I could have no inducement to defer, any longer, the prosecution of our voyage.

The harbour of Bolabola, called Oteavanooa, fituated on the West side of the island, is one of the most capacious that I ever met with; and though we did not enter it, it was a satisfaction to me, that I had an opportunity of employing my people to ascertain its being a very proper place for the reception of ships\*.

The high double-peaked mountain, which is in the middle of the island, appeared to be barren on the East side; but, on the West side, has trees or bushes on its most craggy parts. The lower grounds, all round, toward the sea, are covered with cocoa-palms and bread-fruit trees, like the other islands of this ocean; and the many little islots that surround it on the inside of the reef, add both to the amount of its vegetable productions, and to the number of its inhabitants.

But, still, when we consider its very small extent, being not more than eight leagues in compass, it is rather remarkable, that its people should have attempted, or have been able to atchieve the conquest of Ulietea and Otaha, the former of which islands is, of itself, at least double its size. In each of my three voyages, we had heard much of the

<sup>\*</sup> See a chart of the island of Bolabola, in Hawkefworth's Collection, Vol. ii. p. 249. Though we have no particular drawing of the harbour, its situation is there distinctly represented.

war that produced this great revolution. The refult of our inquiries, as to the circumflances attending it, may amuse the reader; and I give it as a specimen of the history of our friends, in this part of the world, as related to us\* by themselves.

Ulietea and Otaha, which adjoins it, lived long in friendship, or, as the natives express it, were considered as two brothers, inseparable by any interested views. They also admitted the island of Huaheine as their friend, though not so intimate. Otaha, however, like a traitor, leagued with Bolabola, and they refolved jointly to attack Ulietea; whose people called in their friends of Huaheine, to affift them against these two powers. The men of Bolabola were encouraged by a prieftefs, or rather prophetefs, who foretold, that they should be successful; and, as a proof of the certainty of her prediction, she defired, that a man might be fent to the sea, at a particular place, where, from a great depth, a ftone would afcend. He went, accordingly, in a canoe to the place mentioned; and was going to dive to fee where this stone lay, when, behold, it started up to the furface spontaneoufly into his hand! The people were aftonished at the fight; the stone was deposited as sacred in the house of the Eatooa; and is still preserved at Bolabola, as a proof of this woman's influence with the divinity. Their spirits being thus elevated with the hopes of victory, the canoes of Bolabola fet out to engage those of Ulietea and Huaheine, which being strongly fastened together with ropes, the encounter lasted long, and would probably, notwithstanding the prediction and the miracle, have ended in the overthrow of the Bolabola fleet, if that of Otaha had not, in the critical mo-

<sup>\*</sup> For this, as for many other particulars about these people, we are indebted to Mr. Anderson.

ment, arrived. This turned the fortune of the day, and their enemies were defeated with great flaughter. The men of Bolabola, profecuting their victory, invaded Huaheine two days after, which they knew must be weakly defended, as most of its warriors were absent. Accordingly, they made themselves masters of that island. But many of its fugitives having got to Otaheite, there told their lamentable flory; which fo grieved those of their countrymen, and of Ulietea, whom they met with in that island, that they obtained some assistance from them. They were equipped with only ten fighting canoes; but, though their force was fo inconfiderable, they conducted the expedition with fo much prudence, that they landed at Huaheine at night, when dark, and falling upon the Bolabola men by furprize, killed many of them, forcing the rest to fly. So that, by this means, they got possession of their island again, which now remains independent, under the government of its own Chiefs. Immediately after the defeat of the united fleets of Ulietea and Huaheine, a propofal was made to the Bolabola men by their allies of Otaha, to be admitted to an equal share of the conquests. The refusal of this broke the alliance; and in the course of the war. Otaha itself, as well as Ulietea, was conquered; and both now remain subject to Bolabola; the Chiefs who govern them, being only deputies of Opoony, the fovereign of that island. In the reduction of the two islands, five battles were fought, at different places, in which great numbers were flain on both fides.

Such was the account we received. I have more than once remarked, how very imperfectly these people recollect the exact dates of past events. And with regard to this war, though it happened not many years ago, we could only

guess

guess at the time of its commencement and its conclusion, from collateral circumstances, furnished by our own observation, as the natives could not fatisfy our inquiries with any precision. The final conquest of Ulietea, which closed the war, we know, had been made before I was there in the Endeavour, in 1769; but we may infer, that peace had not been very long restored, as we could then see marks of recent hostilities\* having been committed upon that island. Some additional light may be thrown upon this inquiry, by attending to the age of Teereetareea, the present Chief of Huaheine. His looks shewed, that he was not above ten or twelve years old; and we were informed, that his father had been killed in one of the battles. As to the time when the war began, we had no better rule for judging, than this, that the young people of about twenty years of age, of whom we made inquiries, could fearcely remember the first battles; and I have already mentioned, that Omai's countrymen, whom we found at Wateeoo, knew nothing of this war; fo that its commencement was subsequent to their voyage.

Ever fince the conquest of Ulietea and Otaha, the Bolabola men have been confidered, by their neighbours, as invincible; and fuch is the extent of their fame, that even at Otaheite, which is almost out of their reach, if they are not dreaded, they are, at least, respected for their valour. It is faid, that they never fly in battle, and that they always beat an equal number of the other islanders. But, besides these advantages, their neighbours feem to ascribe a great deal to the fuperiority of their god, who, they believed, detained us at Ulietea by contrary winds, as being unwilling that we should visit an island under his special protection.

<sup>\*</sup> These are taken notice of in Hawkesworth's Collection, Vol. ii. p. 256, &c. How

How high the Bolabola men are now in estimation at Otaheite, may be inferred from Monsieur de Bougainville's anchor having been conveyed to them. To the same cause we must ascribe the intention of transporting to their island the Spanish bull. And they had already got possession of a third European curiofity, the male of another animal, brought to Otaheite by the Spaniards. We had been much puzzled. by the imperfect description of the natives, to guess what this could be. But Captain Clerke's deserters, when brought back from Bolabola, told me, that the animal had been there shewn to them, and that it was a ram. It feldom happens, but that some good arises out of evil; and if our two men had not deferted, I should not have known this. In confequence of their information, at the fame time that I landed to meet Opoony, I carried ashore a ewe, which we had brought from the Cape of Good Hope; and I hope that, by this present, I have laid the foundation for a breed of Theep at Bolabola. I also left at Ulietea, under the care of Oreo, an English boar and fow, and two goats. So that, not only Otaheite, but all the neighbouring islands, will, in a few years, have their race of hogs confiderably improved; and, probably, be flocked with all the valuable animals which have been transported hither by their European vifiters.

When once this comes to pass, no part of the world will equal these islands, in variety and abundance of refreshments for navigators. Indeed, even in their present state, I know no place that excels them. After repeated trials, in the course of several voyages, we find, when they are not diffurbed by intestine broils, but live in amity with one another, which has been the case for some years past, that their productions are in the greatest plenty; and, particularly, the most valuable of all the articles, their hogs.

December.

If we had had a larger affortment of goods, and a sufficient quantity of salt on board, I make no doubt that we might have salted as much pork as would have served both ships near twelve months. But our visiting the Friendly Islands, and our long stay at Otaheite and the neighbourhood, quite exhausted our trading commodities; particularly our axes, with which alone hogs, in general, were to be purchased. And we had hardly salt enough to cure sisten puncheons of meat. Of these, sive were added to our stock of provisions, at the Friendly Islands, and the other ten at Otaheite. Captain Clerke also salted a proportionable quantity for his ship.

The process was the same that had been adopted by me in my last voyage; and it may be worth while to describe it again. The hogs were killed in the evening; as foon as they were cleaned, they were cut up, the bone taken out, and the meat falted when it was hot. It was then laid in fuch a polition as to permit the juices to drain from it, till the next morning, when it was again falted, packed into a cask, and covered with pickle. Here it remained for four or five days, or a week; after which it was taken out and examined, piece by piece, and if there was any found to be in the least tainted, as sometimes happened, it was separated from the rest, which was repacked into another cask, headed up, and filled with good pickle. In about eight or ten days time, it underwent a fecond examination; but this feemed unnecessary, as the whole was generally found to be perfeetly cured. A mixture of bay and of white falt, answers the best; but either of them will do alone. Great care should be taken, that none of the large blood-vessels remain in the meat; nor must too great a quantity be packed toge-

ther at the first falting, lest the pieces in the middle should heat, and, by that means, prevent the falt from penetrating them. This once happened to us, when we killed a larger quantity than usual. Rainy, sultry weather, is unfavourable for falting meat in tropical climates.

Perhaps, the frequent visits Europeans have lately made to these islanders, may be one great inducement to their keeping up a large stock of hogs, as they have had experience enough to know, that, whenever we come, they may be sure of getting from us what they esteem a valuable consideration for them. At Otaheite, they expect the return of the Spaniards every day; and they will look for the English, two of three years hence, not only there, but at the other islands. It is to no purpose to tell them, that you will not return. They think you must; though not one of them knows, or will give himself the trouble to inquire, the reason of your coming.

I own, I cannot avoid expressing it as my real opinion, that it would have been far better for these poor people, never to have known our fuperiority in the accommodations and arts that make life comfortable, than, after once knowing it, to be again left and abandoned to their original incapacity of improvement. Indeed, they cannot be reflored to that happy mediocrity in which they lived before we discovered them, if the intercourse between us should be discontinued. It feems to me, that it has become, in a manner, incumbent on the Europeans to visit them once in three or four years, in order to fupply them with those conveniencies which we have introduced among them, and have given them a predilection for. The want of fuch occasional fupplies will, probably, be felt very heavily by them, when it may be too late to go back to their old less perfect contrivances.

trivances, which they now despise, and have discontinued. fince the introduction of ours. For, by the time that the iron tools, of which they are now poffeffed, are worn out, they will have almost lost the knowledge of their own. A stone hatchet is, at prefent, as rare a thing amongst them, as an iron one was eight years ago; and a chiffel of bone, or stone, is not to be feen. Spike-nails have supplied the place of these last; and they are weak enough to fancy, that they have got an inexhaustible store of them; for these were not now at all fought after. Sometimes, however, nails, much fmaller than a fpike, would ftill be taken in exchange for fruit. Knives happened, at present, to be in great esteem at Ulietea; and axes and hatchets remained unrivalled by any other of our commodities, at all the islands. With refpect to articles of mere ornament, these people are as changeable as any of the polished nations of Europe; fo that what pleases their fancy, while a fashion is in vogue, may be rejected, when another whim has supplanted it. But our iron tools, are so strikingly useful, that they will, we may confidently pronounce, continue to prize them highly; and be completely miserable, if, neither possessing the materials, nor trained up to the art of fabricating them, they should cease to receive supplies of what may now be confidered as having become necessary to their comfortable existence.

Otaheite, though not comprehended in the number of what we have called the Society Islands, being inhabited by the fame race of men, agreeing in the fame leading features of character and manners, it was fortunate, that we happened to discover this principal island before the others; as the friendly and hospitable reception we there met with, of course, led us to make it the principal place of resort, in Vol. II. our

our successive visits to this part of the Pacific Ocean. By the frequency of this intercourse, we have had better opportunities of knowing something about it and its inhabitants, than about the other similar, but less considerable, islands in its vicinity. Of these, however, we have seen enough to satisfy us, that all that we observed and have related of Otaheite, may, with trisling variations, be applied to them.

Too much feems to have been already known, and published in our former relations, about some of the modes of life, that made Otaheite so agreeable an abode to many on board our ships; and if I could now add any finishing strokes to a picture, the outlines of which have been already drawn with sufficient accuracy, I should still have hesestated to make this journal the place for exhibiting a view of licentious manners, which could only serve to disgust those for whose information I write. There are, however, many parts of the domestic, political, and religious institutions of these people, which, after all our visits to them, are but imperfectly understood. The foregoing narrative of the incidents that happened during our stay, will, probably, be thought to throw some additional light; and, for farther satisfaction, I refer to Mr. Anderson's remarks.

Amidst our various subordinate employments, while at these islands, the great objects of our duty were always attended to. No opportunity was lost of making astronomical and nautical observations; from which the following table was drawn up:

Place.	Latitude.	Longitude. East.	Variation of the Compass.	Dip of the Needle.
Matavai Point, Otaheite	17° 291	210° 22′ 28″	5° 34' East	29° 12′
Owharre Harbour, Huaheine	16° 424	208° 52′ 24″	5° 13½ East	28° 28′
Ohamaneno Harbour, Ulietea	160 451	208° 25′ 22″	6° 19' East	29° 5′

The

139

The longitude of the three feveral places is deduced from the mean of 145 fets of observations made on shore; some at one place, and fome at another; and carried on to each of the flations, by the time-keeper. As the fituation of these places was very accurately fettled, during my former voyages, the above observations were now made chiefly with a view of determining how far a number of lunar obfervations might be depended upon, and how near they would agree with those made upon the same spot in 1769, which fixed Matavai Point to be in 210° 27' 30". The difference, it appears, is only of 5' 2"; and, perhaps, no other method could have produced a more perfect agreement. Without pretending to fay which of the two computations is the nearest the truth, the longitude of 210° 22' 28", or, which is the same thing, 208° 25' 22", will be the longitude we shall reckon from with the time-keeper, allowing it to be losing, on mean time, 1,"69 each day, as found by the mean of all the observations made at these islands, for that purpose,

On our arrival at Otaheite, the error of the time-keeper in longitude was,

Some observations were also made on the tide; particularly at Otaheite and Ulietea; with a view of ascertaining its greatest rise at the first place. When we were there, in my second voyage, Mr. Wales thought he had discovered, that it rose higher than I had observed it to do, when I first visited Otaheite in 1769. But the observations we now made, proved that it did not; that is, that it never rose higher than twelve or fourteen inches at most. And it was observed to be high-water nearly at noon, as well at the quadratures, as at the full, and change of the moon.

T 2

To

To verify this, the following observations were made at Ulietea:

Day of the Month.	Water at	100 to in the	Mean Time of High Water.	Perpendicular rife, Inches.
November 6.	11 <sup>h</sup> 15 <sup>m</sup>	to 12 <sup>h</sup> 20 <sup>m</sup>	11h 48m	5, 5
7.	11 40	1 00	12 20	5, 2
8, 10	11 35	12 50	12 12	5,0
of flow near the	11 40	1 16	12 28	5, 5
10.	11 25	1 10	12 18	6, 5
II.	12 00	1 40	12 20	5, 0
12.	11 00	1 05	12 02	5,7
13.	9 30	11 40	10 35	8,0
14.	11 10	12 50	12 00	8,0
15.	9 20	11 30	10 25	9, 2
16.	10 00	12 00	11 00	9,0
17.	10 45.	12 15	11 30	8, 5
18.	10 25	12 10	11 18	9,0
19.	11 00	1 00	12 00	8,0
20.	11 30	2 00	12 45	7,0
21.	11 00	1 00	12 00	8, 0
22.	11 30	1 07	12 18	8,0
23.	12 00	1 30	12 45	6, 5
24.4	11 30	1 40	12 35	5, 5
25.	11 40	1 50	12 45	4, 7
26.	11 00	1 30	12 15	5, 2

Having now finished all that occurs to me, with regard to these islands, which make so conspicuous a sigure in the list of our discoveries, the Reader will permit me to suspend the prosecution of my Journal, while he peruses the following Chapter, for which I am indebted to Mr. Anderson.

## CHAP. IX.

Accounts of Otaheite still imperfect.—The prevailing Winds.

—Beauty of the Country.—Cultivation.—Natural Curiosities.—The Persons of the Natives.—Diseases.—General Character.—Love of Pleasure.—Language.—

Surgery and Physic.—Articles of Food.—Effects of drinking Ava.—Times and Manner of Eating.—Connections with the Females.—Circumcision.—System of Religion.—Notions about the Soul and a future Life.—Various Superstitions.—Traditions about the Creation.—An historical Legend.—Honours paid to the King.—Distinction of Ranks.—Punishment of Crimes.—Peculiarities of the neighbouring Islands.—Names of their Gods.—Names of Islands they visit.—Extent of their Navigation.

"O what has been faid of Otaheile, in the accounts of the fuccessive voyages of Captain Wallis, Mons. de Bougainville, and Captain Cook, it would, at first fight, seem supersluous to add any thing; as it might be supposed, that little could be now produced, but a repetition of what has been told before. I am, however, far from being of that opinion; and will venture to affirm, though a very accurate description of the country, and of the most obvious customs of its inhabitants, has been already given, especially by Captain Cook, that much still remains untouched; that, in some instances, mistakes have been made, which

December.

later

later and repeated observation has been able to rectify; and that, even now, we are strangers to many of the most important inftitutions that prevail amongst these people. truth is, our visits, though frequent, have been but tranfient; many of us had no inclination to make inquiries; more of us were unable to direct our inquiries properly: and we all laboured, though not to the fame degree, under the difadvantages attending an imperfect knowledge of the language of those, from whom alone we could receive any information. The Spaniards had it more in their power to furmount this bar to inftruction; some of them having refided at Otaheite much longer than any other European visiters. As, with their superior advantages, they could not but have had an opportunity of obtaining the fullest information on most subjects relating to this island; their account of it would, probably, convey more authentic and accurate intelligence, than, with our best endeavours, any of us could possibly obtain. But, as I look upon it to be very uncertain, if not very unlikely, that we shall ever have any communication from that quarter, I have here put together what additional intelligence, about Otaheite, and its neighbouring islands, I was able to procure, either from Omai, while on board the ship, or by conversing with the other natives, while we remained amongst them.

The wind, for the greatest part of the year, blows from between East South East, and East North East. This is the true trade wind, or what the natives call Maaraee; and it fometimes blows with confiderable force. When this is the case, the weather is often cloudy, with showers of rain; but when the wind is more moderate, it is clear, fettled, and ferene. If the wind should veer farther to the

Southward, and become South East, or South South East, it then blows more gently, with a smooth sea, and is called Maoai. In those months, when the sun is nearly vertical, that is, in December and January, the winds and weather are both very variable; but it frequently blows from West North West, or North West. This wind is what they call Toerou; and is generally attended by dark, cloudy weather, and frequently by rain. It sometimes blows strong, though generally moderate; but seldom lasts longer than sive or six days without interruption; and is the only wind in which the people of the islands to leeward come to this, in their canoes. If it happens to be still more Northerly, it blows with less strength, and has the different appellation of Era-potaia; which they seign to be the wife of the Toerou; who, according to their mythology, is a male.

The wind from South West, and West South West, is still more frequent than the former; and though it is, in general, gentle, and interrupted by calms, or breezes from the Eastward, yet it sometimes blows in brisk squalls. The weather attending it is commonly dark, cloudy, and rainy, with a close, hot air; and often accompanied by a great deal of lightning and thunder. It is called *Etoa*, and often succeeds the *Toerou*; as does also the *Farooa*, which is still more Southerly; and, from its violence, blows down houses and trees, especially the cocoa-palms, from their loftiness; but it is only of a short duration.

The natives feem not to have a very accurate knowledge of these changes, and yet pretend to have drawn some general conclusions from their effects: for they say, when the sea has a hollow sound, and dashes slowly on the shore, or rather on the reef without, that it portends good weather; but,



if it has a sharp found, and the waves succeed each other fast, that the reverse will happen.

Perhaps, there is fcarcely a fpot in the universe that affords a more luxuriant prospect than the South East part of The hills are high and fleep; and, in many Otaheite. places, craggy. But they are covered to the very fummits with trees and shrubs, in such a manner, that the spectator can fearcely help thinking, that the very rocks poffers the property of producing and supporting their verdant clothing. The flat land which bounds those hills toward the fea, and the interjacent valleys also, teem with various productions that grow with the most exuberant vigour; and, at once, fill the mind of the beholder with the idea, that no place upon earth can outdo this, in the ftrength and beauty of vegetation. Nature has been no less liberal in distributing rivulets, which are found in every valley; and as they approach the fea, often divide into two or three branches, fertilizing the flat lands through which they run. The habitations of the natives are scattered, without order, upon these flats; and many of them appearing toward the shore, presented a delightful scene, viewed from our ships; especially as the fea, within the reef, which bounds the coaft, is perfectly fill, and affords a fafe navigation, at all times, for the inhabitants; who are often feen paddling in their canoes indolently along, in passing from place to place, or in going to fish. On viewing these charming scenes, I have often regretted my inability to transmit to those who have had no opportunity of feeing them, fuch a description as might, in fome measure, convey an impression similar to what must be felt by every one who has been fortunate enough to be upon the fpot. ther off the reef without, that it passens a voc

It is, doubtless, the natural fertility of the country, combined with the mildness and ferenity of the climate, that renders the natives so careless in their cultivation, that, in many places, though overflowing with the richest productions, the smallest traces of it cannot be observed. The cloth plant, which is raised by seeds brought from the mountains, and the ava, or intoxicating pepper, which they defend from the sun when very young, by covering them with leaves of the bread-fruit-tree, are almost the only things to which they seem to pay any attention; and these they keep very clean.

I have inquired very carefully into their manner of cultivating the bread-fruit-tree; but was always answered, that they never planted it. This, indeed, must be evident to every one who will examine the places where the young trees come up. It will be always observed, that they spring from the roots of the old ones; which run along near the furface of the ground. So that the bread-fruit-trees may be reckoned those that would naturally cover the plains, even fuppoling that the island was not inhabited; in the fame manner that the white-barked trees, found at Van Diemen's Land, constitute the forests there. And from this we may observe, that the inhabitant of Otaheite, instead of being obliged to plant his bread, will rather be under a necessity of preventing its progress; which, I suppose, is sometimes done, to give room for trees of another fort, to afford him fome variety in his food.

The chief of these are the cocoa-nut and plantain; the first of which can give no trouble, after it has raised itself a foot or two above the ground; but the plantain requires a little more care. For, after it is planted, it shoots up, and, Vol. II.

in about three months, begins to bear fruit; during which time it gives young shoots, which supply a succession of fruit. For the old stocks are cut down, as the fruit is taken off.

The products of the island, however, are not so remarkable for their variety, as great abundance; and curiofities of any kind are not numerous. Amongst these we may reckon a pond or lake of fresh water, at the top of one of the highest mountains, to go to, and to return from which, takes three or four days. It is remarkable for its depth; and has eels of an enormous fize in it; which are fometimes caught by the natives, who go upon this water in little floats of two or three wild plantain-trees fastened together. This is esteemed one of the greatest natural curiofities of the country; infomuch, that travellers, who come from the other islands, are commonly asked, amongst the first things, by their friends, at their return, if they have feen it? There is also a fort of water, of which there is only one fmall pond upon the island, as far distant as the lake, and to appearance very good, with a yellow fediment at the bottom: but it has a bad tafte, and proves fatal to those who drink any quantity; or makes them break out in blotches. if they bathe in it.

Nothing could make a stronger impression, at first sight, on our arrival here, than the remarkable contrast between the robust make and dark colour of the people of Tongataboo, and a fort of delicacy and whiteness, which distinguish the inhabitants of Otaheite. It was even some time before that difference could preponderate in favour of the Otaheiteans; and then only, perhaps, because we became accustomed to them, the marks which had recommended

the others began to be forgotten. Their women, however, ftruck us as superior in every respect; and as possessing all those delicate characteristics, which distinguish them from the other fex in many countries. The beard which the men here wear long, and the hair which is not cut fo short, as is the fashion at Tongataboo, made also a great difference; and we could not help thinking, that, on every occasion, they shewed a greater degree of timidity and fickleness. The muscular appearance, so common amongst the Friendly Islanders, and which feems a confequence of their being accustomed to much action, is lost here, where the superior fertility of their country enables the inhabitants to lead a more indolent life; and its place is supplied by a plumpness and smoothness of the skin; which, though, perhaps, more confonant with our ideas of beauty, is no real advantage; as it feems attended with a kind of languor in all their motions, not observable in the others. This observation is fully verified, in their boxing and wrestling, which may be called little better than the feeble efforts of children, if compared to the vigour with which these exercises are performed at the Friendly Islands.

Personal endowments being in great esteem amongst them, they have recourse to several methods of improving them, according to their notions of beauty. In particular, it is a practice, especially amongst the Erreces, or unmarried men of some consequence, to undergo a kind of physical operation to render them fair. This is done by remaining a month or two in the house; during which time they wear a great quantity of clothes, eat nothing but bread-fruit to which they ascribe a remarkable property in whitening them. They also speak, as if their corpulence and colour, at other times, depended upon their food; as they are obliged,

obliged, from the change of feafons, to use different forts at different times.

Their common diet is made up of, at least, nine-tenths of vegetable food; and, I believe, more particularly, the makee, or fermented bread-fruit, which enters almost every meal, has a remarkable effect upon them, preventing a costive habit, and producing a very sensible coolness about them, which could not be perceived in us who fed on animal food. And it is, perhaps, owing to this temperate course of life that they have so few diseases among them.

They only reckon five or fix, which might be called chronic, or national diforders; amongst which are the dropfy, and the fefai, or indolent fwellings before mentioned. as frequent at Tongataboo. But this was before the arrival of the Europeans; for we have added to this short catalogue, a difease which abundantly supplies the place of all the others; and is now almost universal. For this they feem to have no effectual remedy. The priests, indeed, fometimes give them a medley of fimples; but they own that it never cures them. And yet, they allow, that, in a few cases, nature, without the affistance of a physician, exterminates the poison of this fatal disease, and a perfect recovery is produced. They fay, that, if a man is infected with it, he will often communicate it to others in the fame house, by feeding out of the same utenfils, or handling them; and that, in this case, they frequently die, while he recovers; though we fee no reason why this should happen.

Their behaviour, on all occasions, seems to indicate a great openness and generosity of disposition. Omai, indeed, who, as their countryman, should be supposed rather willing

willing to conceal any of their defects, has often faid, that they are fometimes cruel in punishing their enemies. According to his representation, they torment them very deliberately; at one time, tearing out fmall pieces of flesh from different parts; at another, taking out the eyes; then cutting off the nose; and lastly, killing them by opening the belly. But this only happens on particular occasions. If cheerfulness argues a conscious innocence, one would suppose that their life is seldom fullied by crimes. This, however, I rather impute to their feelings, which, though lively, feem in no case permanent; for I never saw them, in any misfortune, labour under the appearance of anxiety, after the critical moment was past. Neither does care ever seem to wrinkle their brow. On the contrary, even the approach of death does not appear to alter their usual vivacity. I have feen them, when brought to the brink of the grave by difease, and when preparing to go to battle; but, in neither case, ever observed their countenances overclouded with melancholy, or ferious reflection.

Such a disposition, leads them to direct all their aims only to what can give them pleasure and ease. Their amusements all tend to excite and continue their amorous passions; and their songs, of which they are immoderately fond, answer the same purpose. But as a constant succession of sensual enjoyments must cloy, we found, that they frequently varied them to more refined subjects, and had much pleasure in chanting their triumphs in war, and their occupations in peace; their travels to other islands, and adventures there; and the peculiar beauties, and superior advantages of their own island over the rest, or of different parts of it over other less favourite districts. This marks, that they receive great delight from music; and though they rather ex-



pressed a dislike to our complicated compositions, yet were they always delighted with the more melodious sounds produced singly on our instruments, as approaching nearer to the simplicity of their own.

Neither are they strangers to the foothing effects produced by particular forts of motion; which, in fome cases, feem to allay any perturbation of mind, with as much fuccess as music. Of this, I met with a remarkable instance. For on walking, one day, about Matavai Point, where our tents were erected, I faw a man paddling, in a small canoe, fo quickly, and looking about with fuch eagerness, on each fide, as to command all my attention. At first, I imagined that he had stolen fomething from one of the ships, and was purfued; but, on waiting patiently, faw him repeat his amusement. He went out from the shore, till he was near the place where the fwell begins to take its rife; and, watching its first motion very attentively, paddled before it. with great quickness, till he found that it overtook him, and had acquired sufficient force to carry his canoe before it, without passing underneath. He then fat motionless, and was carried along, at the same swift rate as the wave, till it landed him upon the beach. Then he started out, emptied his canoe, and went in fearch of another swell. I could not help concluding, that this man felt the most supreme pleafure, while he was driven on, fo fast and so smoothly, by the fea; especially as, though the tents and ships were so near, he did not feem, in the leaft, to envy, or even to take any notice of, the crowds of his countrymen collected to view them as objects which were rare and curious. During my flay, two or three of the natives came up, who feemed to share his felicity, and always called out, when there was an appearance of a favourable swell, as he sometimes miss-

ed it, by his back being turned, and looking about for it. By them I underflood, that this exercise, which is called eborooe, was frequent amongst them; and they have probably more amusements of this sort, which afford them at least as much pleasure as skaiting, which is the only one of ours, with whose effects I could compare it.

The language of Otaheite, though doubtless radically the fame with that of New Zealand and the Friendly Islands, is destitute of that guttural pronunciation, and of some confonants, with which those latter dialects abound. The specimens we have already given, are fufficient to mark wherein the variation chiefly confifts, and to shew, that, like the manners of the inhabitants, it has become foft and foothing. During the former voyage, I had collected a copious vocabulary, which enabled me the better to compare this dialect with that of the other islands; and, during this voyage, I took every opportunity of improving my acquaintance with it, by conversing with Omai, before we arrived, and by my daily intercourse with the natives, while we now remained there \*. It abounds with beautiful and figurative expressions, which, were it perfectly known, would, I have no doubt, put it upon a level with many of the languages that are most in esteem for their warm and bold images. For inflance; the Otaheiteans express their notions of death very emphatically, by faying, "That the foul goes into darkness; or rather into night." And, if you feem to entertain any doubt, in asking the question, " if such a perfon is their mother?" they immediately reply, with fur-

<sup>\*</sup> See this vocabulary, at the end of the fecond volume of Captain Cook's fecond voyage. Many corrections, and additions to it, were now made by this indefatigable inquirer; but the specimens of the language of Otaheite, already in the hands of the Public, seem sufficient for every useful purpose.

prize, "Yes, the mother that bore me." They have one expression, that corresponds exactly with the phraseology of the scriptures, where we read of the " yearning of the bowels," They use it on all occasions, when the passions give them uneafiness; as they constantly refer pain from grief, anxious desire, and other affections, to the bowels, as its feat; where they likewife suppose all operations of the mind are performed. Their language admits of that inverted arrangement of words, which fo much distinguishes the Latin and Greek from most of our modern European tongues, whose imperfections require a more orderly construction, to prevent ambiguities. It is so copious, that for the bread-fruit alone, in its different flates, they have above twenty names; as many for the tare root; and about ten for the cocoa-nut. Add to this, that, besides the common dialect, they often exposulate, in a kind of stanza or recitative, which is answered in the same manner.

Their arts are few and fimple; yet, if we may credit them, they perform cures in furgery, which our extensive knowledge in that branch has not, as yet, enabled us to imitate. In simple fractures, they bind them up with splints; but if part of the substance of the bone be lost, they infert a piece of wood, between the fractured ends, made hollow like the deficient part. In five or fix days, the rapaco, or furgeon, inspects the wound, and finds the wood partly covered with the growing flesh. In as many more days, it is generally entirely covered; after which, when the patient has acquired fome strength, he bathes in the water, and recovers. We know that wounds will heal over leaden bullets; and fometimes, though rarely, over other extraneous bodies. But what makes me entertain some doubt of the truth of so extraordinary skill, as in the above instance is, that in other

other cases which fell under my own observation, they are far from being so dexterous. I have seen the stump of an arm, which was taken off, after being shattered by a fall from a tree, that bore no marks of skilful operation, though fome allowance be made for their defective inftruments. And I met with a man going about with a diflocated shoulder, some months after the accident, from their being ignorant of a method to reduce it; though this be confidered as one of the simplest operations of our furgery. They know that fractures or luxations of the spine are mortal, but not fractures of the skull; and they likewise know, from experience, in what parts of the body wounds prove fatal. They have fometimes pointed out those inflicted by spears, which, if made in the direction they mentioned, would certainly have been pronounced deadly by us; and yet these people have recovered.

Their physical knowledge seems more confined; and that, probably, because their diseases are fewer than their accidents. The priests, however, administer the juices of herbs in some cases; and women who are troubled with after-pains, or other disorders after child-bearing, use a remedy which one would think needless in a hot country. They first heat stones, as when they bake their food; then they lay a thick cloth over them, upon which is put a quantity of a small plant of the mustard kind; and these are covered with another cloth. Upon this they seat themselves, and sweat plentifully, to obtain a cure. The men have practised the same method for the venereal sues, but find it inessectual. They have no emetic medicines.

Notwithstanding the extreme fertility of the island, a famine frequently happens, in which, it is said, many perish. Whether this be owing to the failure of some seasons, to Vol. II.

over-population, which must fometimes almost necessarily happen, or to wars, I have not been able to determine; though the truth of the fact may fairly be inferred, from the great economy that they observe with respect to their food, even when there is plenty. In times of fcarcity, after their bread-fruit and yams are confumed, they have recourse to various roots, which grow, without cultivation, upon the mountains. The patarra, which is found in vast quantities, is what they use first. It is not unlike a very large potatoe or yam, and good when in its growing flate; but, when old, is full of hard flringy fibres. They then eat two other roots; one not unlike taro; and, lastly, the eboec, This is of two forts; one of them possessing deleterious qualities, which obliges them to flice and macerate it in water, a night before they bake and eat it. In this respect, it resembles the cassava root of the West-Indies; but it forms a very infipid, moist paste, in the manner they dress it. However, I have feen them eat it at times when no fuch fcarcity reigned. Both this and the patarra are creeping plants; the last, with ternate leaves.

Of animal food, a very small portion falls, at any time, to the share of the lower class of people; and then it is either sish, sea-eggs, or other marine productions; for they seldom or ever eat pork. The *Eree de boi\** alone, is able to furnish pork every day; and inferior Chiefs, according to their riches, once a week, fortnight, or month. Sometimes, they are not even allowed that; for, when the island is impoverished by war, or other causes, the Chief prohibits his subjects to kill any hogs; and this prohibition, we were told, is in force, sometimes, for several months, or even for a year or two. Dur-

<sup>\*</sup> Mr. Anderson invariably, in his manuscript, writes Eree de hoi. According to Captain Cook's mode, it is Eree rahie. This is one of the numerous instances that perpetually occur, of our people's representing the same word differently.

155

ing that restraint, the hogs multiply so fast, that there are inflances of their changing their domestic state, and turning wild. When it is thought proper to take off the prohibition, all the Chiefs affemble at the king's place of abode; and each brings with him a present of hogs. The king then orders some of them to be killed, on which they feast; and, after that, every one returns home with liberty to kill what he pleases for his own use. Such a prohibition was actually in force, on our last arrival here; at least, in all those districts of the island, that are immediately under the direction of Otoo. And, lest it should have prevented our going to Matavai after leaving Oheitepeha, he fent a message to affure us, that it should be taken off, as soon as the ships arrived there. With respect to us, we found it fo; but we made fuch a confumption of them, that, I have no doubt, it would be laid on again, as foon as we failed. A fimilar prohibition is also, sometimes, extended to fowls.

It is also amongst the better fort, that the ava is chiefly used. But this beverage is prepared somewhat differently, from that which we saw so much of at the Friendly Islands. For they pour a very small quantity of water upon the root here; and sometimes roast or bake, and bruise the stalks, without chewing it previously to its infusion. They also use the leaves of the plant here, which are bruised, and water poured upon them, as upon the root. Large companies do not assemble to drink it, in that sociable way which is practised at Tongataboo. But its pernicious effects are more obvious here; perhaps, owing to the manner of preparing it; as we often saw instances of its intoxicating, or rather stupisying powers. Some of us, who had been at these islands before, were surprized to find many people, who, when we saw them last, were remarkable for their

fize and corpulency, now almost reduced to skeletons; and, upon inquiring into the cause of this alteration, it was universally allowed to be the use of the ava. The skins of these people were rough, dry, and covered with scales; which, they say, every now and then, fall off, and their skin is, as it were, renewed. As an excuse for a practice so destructive, they allege, that it is adopted to prevent their growing too fat; but it evidently enervates them; and, in all probability, shortens their days. As its effects had not been so visible, during our former visits, it is not unlikely that this article of luxury had never been so much abused as at this time. If it continues to be so fashionable, it bids fair to destroy great numbers.

The times of eating, at Otaheite, are very frequent. Their first meal, or (as it may rather be called) their last, as they go to fleep after it, is about two o'clock in the morning; and the next is at eight. At eleven, they dine; and again, as Omai expressed it, at two, and at five; and sup at eight. In this article of domestic life, they have adopted fome customs which are exceedingly whimfical. The women, for instance, have not only the mortification of being obliged to eat by themselves, and in a different part of the house from the men; but, by a strange kind of policy, are excluded from a share of most of the better forts of food. They dare not tafte turtle, nor fish of the tunny kind, which is much esteemed; nor some particular forts of the best plantains; and it is very feldom that even those of the first rank are fuffered to eat pork. The children of each fex also eat apart; and the women, generally, ferve up their own victuals; for they would certainly flarve, before any grown man would do them fuch an office. In this, as well as in some other customs relative to their eating, there is a mysterious conduct, which we could never thoroughly compre-

hend. When we inquired into the reasons of it, we could December. get no other answer, but that it is right and necessary that it should be fo.

In other customs respecting the females, there seems to be no fuch obscurity; especially as to their connections with the men. If a young man and woman, from mutual choice, cohabit, the man gives the father of the girl fuch things as are necessary in common life; as hogs, cloth, or canoes, in proportion to the time they are together; and if he thinks that he has not been sufficiently paid for his daughter, he makes no scruple of forcing her to leave her friend, and to cohabit with another person who may be more liberal. The man, on his part, is always at liberty to make a new choice; but, should his confort become pregnant, he may kill the child; and, after that, either continue his connection with the mother, or leave her. But if he fhould adopt the child, and fuffer it to live, the parties are then confidered as in the married state, and they commonly live together ever after. However, it is thought no crime: in the man to join a more youthful partner to his first wife, and to live with both. The custom of changing their connections is, however, much more general than this last; and it is a thing so common, that they speak of it with great indifference. The Erreves are only those of the better fort, who, from their fickleness, and their possessing the means of purchasing a succession of fresh connections, are conflantly roaming about; and, from having no particular attachment, feldom adopt the more fettled method mentioned above. And so agreeable is this licentious plan of life to their disposition, that the most beautiful of both sexes thus commonly fpend their youthful days, habituated to the practice of enormities which would difgrace the most savage tribes; but are peculiarly shocking amongst a people whose general

general character, in other respects, has evident traces of the prevalence of humane and tender feelings \*. When an

Errege

\* That the Caroline Islands are inhabited by the same tribe or nation, whom Captain Cook found, at fuch immense distances, spread throughout the South Pacific Ocean, has been fatisfactorily established in some preceding notes. The fituation of the Ladrones, or Marianne Islands, still farther North than the Carolines, but at no creat distance from them, is favourable, at first fight, to the conjecture, that the fame race also peopled that cluster; and, on looking into Father le Gobien's History of them, this conjecture appears to be actually confirmed by direct evidence. One of the greatest fingularities of the Otaheite manners, is the existence of the fociety of young snen, called Erroes, of whom some account is given in the preceding paragraph. Now we learn from Father le Gobien, that such a society exists also amongst the inhabitants of the Ladrones. His words are; Les Urritoes font parmi eux les jeuns gens qui vivent avec des maitresses, sans vouloir s'engager dans les liens du mariage. That there should be young men in the Ladrones, as well as in Otaheite, who live with mistresses, without being inclined to enter into the married flate, would not, indeed, furnish the shadow of any peculiar refemblance between them. But that the young men in the Ladrones, and in Otaheite, whose manners are thus licentious, should be confidered as a diffinct confraternity, called by a particular name; and that this name should be the same in both places: this singular coincidence of custom, confirmed by that of language, feems to furnish an irrefragable proof of the inhabitants of both places being the same nation. We know, that it is the general property of the Otaheite dialect, to foften the pronunciation of its words. And, it is observable, that, by the omission of one fingle letter (the consonant t), our Arreoys (as spelled in Hawkesworth's Collection), or Erreves (according to Mr. Anderson's orthography), and the Urritoes of the Ladrones, are brought to fuch a fimilitude of found (the only rule of comparing two unwritten languages), that we may pronounce them to be the fame word, without exposing ourselves to the sneers of supercilious criticism.

One or two more such proofs, drawn from similarity of language, in very significant words, may be assigned. Le Gobien tells us, that the people of the Ladrones worship their dead, whom they call Anitis. Here, again, by dropping the consonant n, we have a word that bears a strong resemblance to that which so often occurs in Captain Cook's Voyages, when speaking of the Divinities of his islands, whom he calls Eatonas. And it may be matter of curiosity to remark, that what is called an Aniti, at the Ladrones, is, as we learn from Cantova [Lettres Edistantes & Curieuses, Tom. xv. p. 309, 310.], at the Caroline Islands, where dead Chies are also worshipped, called a Tahutup; and that, by softening or sinking the strong sounding letters, at the beginning and at the end of this latter word, the Ahutu of the Carolines, the Aiti of the Ladrones, and the Eatona of the South Pacific Islands, assume such a similarity in pronunciation (for we can have no other guide), as strongly marks one common original. Once more; we learn from Le Gobien, that the Marianne people call their Chies Chamorris, or Chamoris. And, by softening the aspirate Ch into T, and the harsh-

Errece woman is delivered of a child, a piece of cloth, dipped in water, is applied to the mouth and nose, which suffocates it.

December.

As

ness of r into 1 (of which the vocabularies of the different islands give us repeated instances), we have the *Tamole* of the Caroline Islands, and the *Tamolao*, or *Tamaha*; of the Friendly ones.

If these specimens of affinity of language should be thought too scanty, some very remarkable inftances of fimilarity of cuftoms and inftitutions will go far to remove every doubt. 1. A division into three classes, of nobles, a middle rank, and the common people, or fervants, was found, by Captain Cook, to prevail both at the Friendly and the Society Islands. Father le Gobien expressly tells us, that the same distinction prevails at the Ladrones: Il y a trois états, parmi les insulaires, la noblesse, le moyen, & le menu. 2. Numberless instances occur in Captain Cook's voyage to prove the great subjection under which the people of his islands are to their Chiefs. We learn from Le Gobien, that it is so also at the Ladrones - La noblesse est d'un fierté incroyable, & tien le peuple dans un abaisement qu'on ne pourroit imaginer en Europe, &c. 3. The diversions of the natives at Wateeoo, the Friendly, and the Society Islands, have been copiously described by Captain Cook. How similar are those which Le Gobien mentions in the following words, as prevailing at the Ladrones? Ils fe divertissent à danser, courir, sautir, lutter, pour s'exercer, & éprouver leur forces. Ils prennent grand plaisir à raconter les avantures de leurs ancêtres, & à reciter des vers de leurs poëtes. 4. The principal share sustained by the women, in the entertainments at Captain Cook's islands, appears fufficiently from a variety of instances in this work; and we cannot read what Le Gobien fays, of the practice at the Ladrones, without tracing the strongest resemblance. - Dans leurs affemblées elles se mettent doux ou trieze femmes en rond, debout, sans se remuer. Dans cette attitude elles chantent les vers fabuleux de leurs poëtes avec un agrément, & une justesse qui plairoit en Europe. L'accord de leur voix est admirable, & ne cede en rien à la musique concertée. Elles ont dans les mains de petits coquilles, dont elles se servent avec beaucoup de precision. Elles soutiennent leur voix, & animent leur chants avec une action si vive, & des gestes si expressives, qu'elles charment ceux qui les voient, & qui les entendent. 5. We read, in Hawkesworth's account of Captain Cook's first voyage, Vol. ii. p. 235. that garlands of the fruit of the palmtree and cocoa-leaves, with other things particularly confecrated to funeral folemnities, are deposited about the places where they lay their dead; and that provisions and water are also left at a little distance. How conformable to this is the practice at the Ladrones, as described by Le Gobien! Ils font quelques repas autour du tombeau; car on en eleve toujours un sur le lieu où le corps est enterré, ou dans le voisinage; on le charge de fleurs, de branches de palmiers, de coquillages, & de tout ce qu'ils ont de plus precieux 6. It is the custom at Otaheite [see Hawkesworth, Vol. ii. p. 236.] not to bury the faults of the Chiefs, with the rest of the bones, but to put them into boxes made for that purpose. Here again, we find the same strange custom prevailing at the Ladrones

As in such a life, their women must contribute a very large share of its happiness, it is rather surprizing, besides the humiliating restraints they are laid under with regard to food, to find them often treated with a degree of harshness, or rather brutality, which one would scarcely suppose a man would bestow, on an object for whom he had the least af-

drones; for Le Gobien expressly tells us, qu'ils gardent les cranes en leur maisons, that they put these sculls into little baskets (petites corbeilles); and that these dead Chiefs are the Anitis, to whom their priefts address their invocations. 7. The people of Otaheite, as we learn from Captain Cook, in his account of Tee's embalmed corpfe, make use of cocoa-nut oil, and other ingredients, in rubbing the dead bodies. The people of the Ladrones, Father Le Gobien tells us, fometimes do the fame—D'autres frottent les morts d'huile odoriferante. 8. The inhabitants of Otaheite [see Hawkesworth, Vol. ii. p. 239, 240.] believe the immortality of the foul; and that there are two fituations after death, fomewhat analogous to our heaven and hell; but they do not suppose, that their actions here in the least influence their future state. And in the account given in this voyage [Vol. i. p. 403.], of the religious opinions entertained at the Friendly Islands, we find there, exactly the same doctrine. It is very observable, how conformable to this is the belief of the inhabitants of the Ladrones-Ils font perfuadés (fays Le Gobien) de l'immortalité de l'âme. Ils reconnoissent même un Paradis & un Enfer, dont ils se forment des idées assez bizarres. Ce n'est point, selon eux, la vertu ni le crime, qui conduit dans ces lieux là; les bonnes ou les mauvaises actions n'y servent de rien. Q. One more very fingular instance of agreement, shall close this long lift. In Captain Cook's account of the New Zealanders [Vol. i. p. 138.], we find, that, according to them, the foul of the man who is killed, and whose flesh is devoured, is doomed to a perpetual fire; while the fouls of all who die a natural death, afcend to the habitations of the Gods. And, from Le Gobien, we learn, that this very notion is adopted by his islanders - Si on a le malheur de mourir de mort violente, on a l'enfer pour leur partage.

Surely, such a concurrence of very characteristic conformities cannot be the result of mere accident; and, when combined with the specimens of affinity of language mentioned at the beginning of this note, it should seem, that we are fully warranted, from premises thus unexceptionable, to draw a certain conclusion, that the inhabitants of the various islands discovered or visited by Captain Cook, in the South Pacific Ocean, and those whom the Spaniards found settled upon the Ladrones or Mariannes, in the Northern hemisphere, carried the same language, customs, and opinions, from one common center, from which they had emigrated; and that, therefore, they may be considered as scattered members of the same nation.

See Pere le Gobien's Histoire des Isles Mariannes, Book ii. or the summary of it in Histoire des Navigations aux Terres Australes, T. ii. p. 492-512, from which the materials for this note have been extracted.

fection.

fection. Nothing, however, is more common, than to fee the men beat them without mercy; and unless this treatment is the effect of jealoufy, which both fexes, at least, pretend to be sometimes infected with, it will be difficult to account for it. It will be less difficult to admit this as the motive, as I have seen several instances where the women have preferred personal beauty to interest; though, I must own, that, even in these cases, they seem scarcely susceptible of those delicate sentiments that are the result of mutual affection; and, I believe, that there is less Platonic love in Otaheite than in any other country.

Cutting or inciding the fore-skin should be mentioned here as a practice adopted amongst them, from a notion of cleanliness; and they have a reproachful epithet in their language, for those who do not observe that custom. When there are five or fix lads pretty well grown up in a neighbourhood, the father of one of them goes to a Taboua, or man of knowledge, and lets him know. He goes with the lads to the top of the hills, attended by a fervant; and, feating one of them properly, introduces a piece of wood underneath the foreskin, and desires him to look aside at fomething he pretends is coming. Having thus engaged the young man's attention to another object, he cuts through the skin upon the wood, with a shark's tooth, generally at one stroke. He then separates, or rather turns back the divided parts; and, having put on a bandage, proceeds to perform the same operation on the other lads. At the end of five days they bathe, and the bandages being taken off, the matter is cleaned away. At the end of five days more, they bathe again, and are well; but a thickness of the prepuce, where it was cut, remaining, they go again to the mountains with the Tahoua and servant; and a fire being prepared, VOL. II.

prepared, and some stones heated, the *Tahona* puts the prepared puce between two of them, and squeezes it gently, which removes the thickness. They then return home, having their heads, and other parts of their bodies, adorned with odoriferous flowers; and the *Tahona* is rewarded for his fervices by their fathers, in proportion to their several abilities, with presents of hogs and cloth; and if they be poor, their relations are liberal on the occasion.

Their religious fystem is extensive, and, in many instances, fingular; but few of the common people have a perfect knowledge of it; that being confined chiefly to their priefts, who are pretty numerous. They do not feem to pay respect to one God as possessing pre-eminence; but believe in a plurality of divinities, who are all very powerful; and, in this case, as different parts of the island, and the other islands in the neighbourhood, have different ones, the inhabitants of each, no doubt, think that they have chosen the most eminent, or, at least, one who is invested with power sufficient to protect them, and to supply all their wants. If he should not answer their expectations, they think it no impiety to change; as has very lately happened in Tiaraboo. where, in the room of the two divinities formerly honoured there, Oraa\*, God of Bolabola, has been adopted, I should suppose, because he is the protector of a people who have been victorious in war; and as, fince they have made this change, they have been very fuccefsful themselves against the inhabitants of Otaheite-nooe, they impute it entirely to Oraa, who, as they literally fay, fights their battles.

Their affiduity in ferving their Gods is remarkably confpicuous. Not only the whattas, or offering-places of the

<sup>\*</sup> We have here another instance of the same word being differently pronounced by our people. Captain Cook, as appears above, speaks of Olla, as the Bolabola God.

morais, are commonly loaded with fruits and animals; but there are few houses where you do not meet with a small place of the fame fort near them. Many of them are fo rigidly ferupulous, that they will not begin a meal, without first laying aside a morsel for the Eatooa; and we had an opportunity, during this voyage, of feeing their superstitious zeal carried to a most pernicious height, in the instance of human facrifices; the occasions of offering which, I doubt, are too frequent. Perhaps, they have recourse to them when misfortunes occur; for they asked, if one of our men. who happened to be confined, when we were detained by a contrary wind, was taboo? Their prayers are also very frequent, which they chant, much after the manner of the fongs in their festive entertainments. And the women, as in other cases, are also obliged to shew their inferiority in religious observances; for it is required of them, that they should partly uncover themselves, as they pass the morais: or take a confiderable circuit to avoid them. Though they have no notion, that their God must always be conferring benefits, without fometimes forgetting them, or fuffering evil to befall them, they feem to regard this less than the attempts of some more inauspicious being to hurt them. They tell us, that Etee is an evil spirit, who sometimes does them mischief; and to whom, as well as to their god, they make offerings. But the mischiefs they apprehend from any fuperior invisible beings, are confined to things merely temporal.

They fay, that it keeps fluttering about the lips during the pangs of death; and that then it afcends, and mixes with, or, as they express it, is eaten by the deity. In this state it remains

for fome time; after which, it departs to a certain place destined for the reception of the souls of men, where it exists in eternal night; or, as they sometimes say, in twilight, or dawn. They have no idea of any permanent punishment after death, for crimes that they have committed on earth; for the souls of good and of bad men are eat indiscriminately by God. But they certainly consider this coalition with the Deity as a kind of purisication necessary to be undergone, before they enter a state of bliss. For, according to their doctrine, if a man refrain from all connection with women some months before death, he passes immediately into his eternal mansion, without such a previous union, as if already, by this abstinence, he were pure enough to be exempted from the general lot.

They are, however, far from entertaining those sublime conceptions of happiness, which our religion, and, indeed, reason, gives us room to expect hereafter. The only great privilege they feem to think they shall acquire by death, is immortality; for they speak of spirits being, in some meafure, not totally divested of those passions which actuated them when combined with material vehicles. fouls, who were formerly enemies, should meet, they have many conflicts; though, it should feem, to no purpose, as they are accounted invulnerable in this invisible state. There is a fimilar reasoning with regard to the meeting of man and wife. If the husband dies first, the foul of his wife is known to him on its arrival in the land of spirits. They refume their former acquaintance, in a spacious house, called Tourooa, where the fouls of the deceafed affemble to recreate themselves with the Gods. She then retires with him to his feparate habitation, where they remain for ever, and have an offspring; which, however, is entirely fpiritual ; tual; as they are neither married, nor are their embraces supposed to be the same as with corporeal beings.

December.

Some of their notions about the deity, are extravagantly absurd. They believe, that he is subject to the power of those very spirits to whom he has given existence; and that, in their turn, they frequently eat or devour him, though he possess the power of re-creating himself. They, doubtless, use this mode of expression, as they seem incapable of converfing about immaterial things, without conflantly referring to material objects to convey their meaning. And in this manner they continue the account, by faying, that, in the tourooa, the deity inquires, if they intend, or not, to deftroy him? And that he is not able to alter their determination. This is known to the inhabitants on earth, as well as to the spirits; for when the moon is in its wane, it is faid, that they are then devouring their Eatooa; and that, as it increases, he is renewing himself. And to this accident, not only the inferior, but the most eminent gods are liable. They also believe, that there are other places for the reception of fouls at death. Thus, those who are drowned in the fea, remain there; where they think that there is a fine country, houses, and every thing that can make them happy. But what is more fingular, they maintain, that not only all other animals, but trees, fruit, and even stones, have fouls, which at death, or upon being confumed or broken, afcend to the divinity, with whom they first mix, and afterward pass into the mansion allotted to each.

They imagine, that their punctual performance of religious offices procures for them every temporal bleffing. And as they believe, that the animating and powerful influence of the divine spirit is every where diffused, it is no wonder.

wonder that they join to this many superstitious opinions about its operations. Accordingly, they believe that fudden deaths, and all other accidents, are effected by the immediate action of some divinity. If a man only stumble against a stone, and hurt his toe, they impute it to an Eatooa; fo that they may be literally faid, agreeably to their fystem, to tread enchanted ground. They are startled, in the night, on approaching a toopapaoo, where the dead are exposed, in the same manner that many of our ignorant and fuperstitious people are with the apprehensions of ghosts, and at the fight of a church-yard; and they have an equal confidence in dreams, which they suppose to be communications either from their God, or from the spirits of their departed friends, enabling those favoured with them to foretell future events; but this kind of knowledge is confined to particular people. Omai pretended to have this gift. He told us, that the foul of his father had intimated to him in a dream, on the 26th of July 1776, that he should go on shore, at some place, within three days; but he was unfortunate in this first attempt to persuade us, that he was a prophet; for it was the ist of August before we got into Teneriffe. Amongst them, however, the dreamers poffess a reputation little inferior to that of their inspired priests and priestesses, whose predictions they implicitly believe, and are determined by them in all undertakings of confequence. The priestess who perfuaded Opoony to invade Ulietea, is much respected by him; and he never goes to war, without confulting her. They also, in some degree, maintain our old doctrine of planetary influence; at leaft, they are fometimes regulated, in their public counfels, by certain appearances of the moon; particularly, when lying horizontally, or much inclined on the convex part, on its first

first appearance after the change, they are encouraged to engage in war, with confidence of success.

December.

They have traditions concerning the creation, which, as might be expected, are complex, and clouded with obfcurity. They fay, that a goddess, having a lump or mass of earth fuspended in a cord, gave it a swing, and scattered about pieces of land, thus conflituting Oraheite and the neighbouring islands, which were all peopled by a man and woman originally fixed at Otaheite. This, however, only respects their own immediate creation; for they have notions of an universal one before this; and of lands, of which they have now no other knowledge than what is mentioned in the tradition. Their most remote account reaches to Tatooma and Tapuppa, male and female stones or rocks, who support the congeries of land and water, or our globe underneath. These produced Totorro, who was killed, and divided into land; and, after him, Otaia and Oroo were begotten, who were afterward married, and produced, first land, and then a race of gods. Otaia is killed, and Oroo marries a god, her fon, called Teorraha, whom she orders to create more land, the animals, and all forts of food found upon the earth; as also the sky, which is supported by men called Teeferei. The fpots observed in the moon, are supposed to be groves of a fort of trees which once grew in Otaheite, and, being destroyed by some accident, their feeds were carried up thither by doves, where they now flourish.

They have also many legends, both religious and historical; one of which latter, relative to the practice of eating human slesh, I shall give the substance of, as a specimen of their method. A long time since, there lived in Otaheite

two men called Tabeeai; the only name they yet have for cannibals. None knew from whence they came, or in what manner they arrived at the island. Their habitation was in the mountains, from whence they used to issue, and kill many of the natives, whom they afterward devoured, and, by that means, prevented the progress of population. Two brothers, determined to rid their country of fuch a formidable enemy, used a stratagem for their destruction, with succefs. These still lived farther upward than the Tabeeai, and in fuch a firuation, that they could fpeak with them, without greatly hazarding their own fafety. They invited them to accept of an entertainment, that should be provided for them, to which these readily consented. The brothers then taking some stones, heated them in a fire, and thrusting them into pieces of mabee, defired one of the Tabeeai to open his mouth. On which, one of these pieces was dropped in. and fome water poured down, which made a boiling or hiffing noise, in quenching the stone, and killed him. They intreated the other to do the fame; but he declined it, reprefenting the confequences of his companion's eating. However, they affured him, that the food was excellent, and its effects only temporary; for that the other would foon recover. His credulity was fuch, that he fwallowed the bait. and shared the fate of the first. The natives then cut them in pieces, which they buried; and conferred the government of the island on the brothers, as a reward for delivering them from fuch monsters. Their residence was in the district called Whapaeenoo; and, to this day, there remains a bread-fruit tree, once the property of the Tabeeais. They had also a woman, who lived with them, and had two teeth of a prodigious fize. After they were killed, she lived at the ifland Otaha, and, when dead, was ranked amongst

their deities. She did not eat human flesh, as the men; but, from the fize of her teeth, the natives still call any animal that has a fierce appearance, or is represented with large tusks, Taheeai.

December.

Every one must allow, that this story is just as natural as that of Hercules destroying the Hydra, or the more modern one of Jack the giant-killer. But I do not find, that there is any moral couched under it, any more than under most old fables of the fame kind, which have been received as truths only during the prevalence of the same ignorance that marked the character of the ages in which they were invented. It, however, has not been improperly introduced, as ferving to express the horror and detestation entertained here, against those who feed upon human slesh. And yet, from some circumstances, I have been led to think, that the natives of these isles were formerly cannibals. Upon asking Omai, he denied it floutly; yet mentioned a fact, within his own knowledge, which almost confirms such an opinion. When the people of Bolabola, one time, defeated those of Huaheine, a great number of his kinfmen were flain. But one of his relations had, afterward, an opportunity of revenging himself, when the Bolabola men were worsted in their turn, and cutting a piece out of the thigh of one of his enemies, he broiled and eat it. I have, also, frequently confidered the offering of the person's eye, who is facrificed, to the Chief, as a veftige of a custom which once really exifted to a greater extent, and is ftill commemorated by this emblematical ceremony.

The being invested with the maro, and the presiding at human sacrifices, seem to be the peculiar characteristics of the sovereign. To these, perhaps, may be added the blow-Vol. H.

ing a conch-shell, which produces a very loud found. On hearing it, all his fubjects are obliged to bring food of every fort to his royal residence, in proportion to their abilities. On fome other occasions, they carry their veneration for his very name, to an extravagant and very destructive pitch. For if, on his accession to the maro, any words in their language be found to have a resemblance to it in found, they are changed for others; and if any man be bold enough not to comply, and continue to use those words, not only he, but all his relations, are immediately put to death. The fame feverity is exercifed toward those who shall presume to apply this facred name to any animal. And, agreeably to this cuftom of his countrymen, Omai used to express his indignation, that the English should give the names of prince or princess to their favourite horses or dogs. But while death is the punishment for making free with the name of their fovereign, if abuse be only levelled at his government, the offender escapes with the forfeiture of land and houses.

The king never enters the house of any of his subjects; but has, in every district, where he visits, houses belonging to himself. And if, at any time, he should be obliged by accident to deviate from this rule, the house thus honoured with his presence, and every part of its furniture, is burnt. His subjects not only uncover to him, when present, down to the waist; but if he be at any particular place, a pole, having a piece of cloth tied to it, is set up somewhere near, to which they pay the same honours. His brothers are also intitled to the first part of the ceremony; but the women only uncover to the semales of the royal family. In short, they seem even superstitious in their respect to him, and esteem his person little less than sacred. And it is, perhaps, to these circumstances, that he owes the quiet pos-

171

fession of his dominions. For even the people of Tiaraboo allow him the same honours as his right; though, at the same time, they look upon their own Chief as more powerful; and say, that he would succeed to the government of the whole island, should the present reigning family become extinct. This is the more likely, as Waheiadooa not only possesses. Tiaraboo, but many districts of Opooreanoo. His territories, therefore, are almost equal, in extent, to those of Otoo; and he has, besides, the advantage of a more populous and fertile part of the island. His subjects, also, have given proofs of their superiority, by frequent victories over those of Otaheite-nooe, whom they affect to speak of as contemptible warriors, easily to be worsted, if, at any time, their Chief should wish to put it to the test.

The ranks of people, besides the Eree de hoi, and his family, are the Erees, or powerful Chiefs; the Manaboone, or vaffals; and the Teou, or Toutou, fervants, or rather flaves. The men of each of these, according to the regular institution, form their connections with women of their respective ranks; but if with any inferior one, which frequently happens, and a child be born, it is preferved, and has the rank of the father, unless he happens to be an Eree, in which case it is killed. If a woman of condition should choose an inferior person to officiate as a husband, the children he has by her are killed. And if a Teou be caught in an intrigue with a woman of the blood-royal, he is put to death. The fon of the Eree de boi succeeds his father in title and honours, as foon as he is born; but if he should have no children, the brother assumes the government at his death. In other families, poffessions always descend to the eldest son; but he is obliged to maintain his brothers and fifters, who are allowed houses on his estates.



The boundaries of the feveral districts, into which Otaheite is divided, are, generally, either rivulets, or low hills, which, in many places, jut out into the fea. But the fubdivisions into particular property, are marked by large stones. which have remained from one generation to another. The removal of any of these gives rise to quarrels, which are decided by arms; each party bringing his friends into the field. But if any one complain to the Eree de hoi, he terminates the difference amicably. This is an offence, however, not common; and long custom seems to secure property here as effectually, as the most severe laws do in other countries. In conformity also to ancient practice established amongst them, crimes of a less general nature are left to be punished by the sufferer, without referring them to a superior. In this case, they seem to think, that the injured perfon will judge as equitably as those who are totally unconcerned; and as long custom has allotted certain punishments for crimes of different forts, he is allowed to inflict them, without being amenable to any other person. Thus, if any one be caught flealing, which is commonly done in the night, the proprietor of the goods may put the thief instantly to death; and if any one should inquire of him after the deceased, it is sufficient to acquit him, if he only inform them of the provocation he had to kill him. But fo fevere a punishment is seldom inflicted, unless the articles that are stolen be reckoned very valuable; such as breastplates, and plaited hair. If only cloth, or even hogs beflolen, and the thief escape, upon his being afterward difcovered, if he promife to return the fame number of pieces. of cloth, or of hogs, no farther punishment is inflicted. Sometimes, after keeping out of the way for a few days, he is forgiven, or, at most, gets a slight beating. If a person kill

173:

kill another in a quarrel, the friends of the deceased asfemble, and engage the furvivor and his adherents. If they conquer, they take possession of the house, lands, and goods of the other party; but if conquered, the reverse takes place. If a Manahoone kill the Touton, or flave of a Chief, the latter fends people to take possession of the lands and house of the former, who flies either to some other part of the island, or to some of the neighbouring islands. After fome months he returns, and finding his flock of hogs much increased, he offers a large present of these, with fome red feathers, and other valuable articles, to the Toutou's master, who generally accepts the compensation, and permits him to repossess his house and lands. This practice is the height of venality and injustice; and the slayer of the flave feems to be under no farther necessity of absconding, than to impose upon the lower class of people who are the fufferers. For it does not appear, that the Chief has the leaft power to punish this Manahoone; but the whole management marks a collusion between him and his fuperior, to gratify the revenge of the former, and the avarice of the latter. Indeed, we need not wonder that the killing of a manshould be considered as so venial an offence, amongst a people who do not consider it as any crime at all, to murder their own children. When, talking to them about fuch instances of unnatural cruelty, and asking, whether the Chiefs or principal people were not angry, and did not punish them? I was told, that the Chief neither could nor would interfere in fuch cases; and that every one had a right to do with his own child what he pleafed.

Though the productions, the people, and the customs and manners of all the islands in the neighbourhood, may, in general, be reckoned the same as at Otaheite, there are

a few

a few differences which should be mentioned; as this may lead to an inquiry about more material ones hereafter, if fuch there be, of which we are now ignorant.

With regard to the little island Mataia, or Ofnaburgh Island, which lies twenty leagues East of Otaheite, and belongs to a Chief of that place, who gets from thence a kind of tribute; a different dialect from that of Otaheite is there spoken. The men of Mataia also wear their hair very long; and, when they fight, cover their arms with a fubstance which is beset with sharks teeth, and their bodies with a fort of shagreen, being skin of fishes. At the same time, they are ornamented with polished pearl shells, which make a prodigious glittering in the fun; and they have a very large one, that covers them before, like a shield or breaft-plate.

The language of Otaheite has many words, and even phrases, quite unlike those of the islands to the Westward of it, which all agree; and it is remarkable for producing great quantities of that delicious fruit we called apples, which are found in none of the others, except Eimeo. It has also the advantage of producing an odoriferous wood, called eaboi, which is highly valued at the other isles where there is none; nor even in the South East peninfula, or Tiaraboo, though joining it. Huaheine and Eimeo, again, are remarkable for producing greater quantities of yams than the other islands. And at Mourooa, there is a particular bird, found upon the hills, much esteemed for its white feathers; at which place there is also said to be some of the apples, though it be the most remote of the Society Islands from Otaheite and Eimeo, where they are produced.

Though the religion of all the islands be the same, each of them has its particular, or tutelar God; whose names,

according to the best information I could receive, are set down in the following list:

December.

## Gods of the Isles.

Huaheine, Tanne. Ulietea. Ooro. Otaha, Tanne: Bolabola, Oraa. Mourooa, Otoo, ee weiahoo. Toobaee, Tamouee. Tabooymanoo, Saunders's Island, which is fubject to Huaheine, Eimeo, Otaheite, Otaheite ooroo.

Otaheite, Orooo, Orooo, and whom they have late-changed for Oraa, God of Bolabola. Mataia, or Ofna- Toaboo, toobaaai, Ry maraiva.

burgh Island,
The low isles, East- Tammaree. ward,

Besides the cluster of high islands from Mataia to Mourooa inclusive, the people of Otaheite are acquainted with a low uninhabited island, which they name Mopeeha, and seems to be Howe's Island, laid down to the Westward of Mourooa in our late charts of this ocean. To this the inhabitants of the most leeward islands sometimes go. There

are also several low islands, to the North Eastward of Otaheite, which they have sometimes visited, but not constantly; and are said to be only at the distance of two days sail with a fair wind. They were thus named to me:

Mataeeva,

Oanaa, { called Oannah in Dalrymple's Letter to Hawkesworth.

Taboohoe, Awehee, Kaoora, Orootooa,

Otavaoo, where are large pearls.

The inhabitants of these isles come more frequently to Otaheite, and the other neighbouring high islands, from whose natives they differ in being of a darker colour, with a fiercer aspect, and differently punctured. I was informed, that at Mataeeva, and others of them, it is a custom for the men to give their daughters to strangers who arrive amongst them; but the pairs must be five nights lying near each other, without prefuming to proceed farther. On the fixth evening, the father of the young woman treats his gueft with food, and informs his daughter, that she must, that night, receive him as her husband. The stranger, however, must not offer to express the least dislike, though the bed-fellow allotted to him should be ever so disagreeable; for this is confidered as an unpardonable affront, and is punished with death. Forty men of Bolabola, who, incited by curiofity, had roamed as far as Mataeeva in a canoe, were treated in this manner; one of them having incautiously mentioned his dislike of the woman who fell to his lot, in the hearing of a boy who informed her father.


ther. In consequence of this, the Mateevans fell upon them; but these warlike people killed three times their own number; though with the loss of all their party, except five. These hid themselves in the woods, and took an opportunity, when the others were burying their dead, to enter some houses, where, having provided themselves with victuals and water, they carried them on board a canoe, in which they made their escape; and, after passing Mataia, at which they would not touch, at last arrived safe at Eimeo. The Bolabolans, however, were sensible enough that their travellers had been to blame; for a canoe from Mateeva, arriving some time after at Bolabola, so far were they from retaliating upon them for the death of their countrymen, that they acknowledged they had deserved their fate, and treated their visiters kindly.

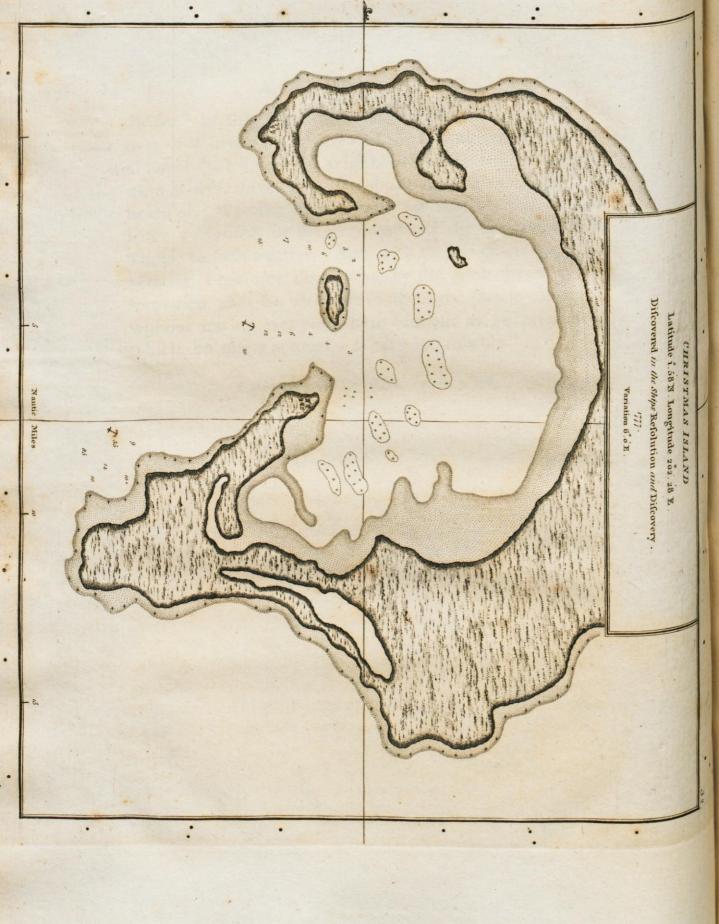
These low isles are, doubtless, the farthest navigation, which those of Otaheite, and the Society Islands, perform at present. It seems to be a groundless supposition, made by Mons. de Bougainville, that they made voyages of the prodigious extent\* he mentions; for I found, that it is reckoned a fort of a prodigy, that a canoe, once driven by a storm from Otaheite, should have fallen in with Mopeeha, or Howe's Island, though so near, and directly to leeward. The knowledge they have of other distant islands is, no doubt, traditional; and has been communicated to them by the natives of those islands, driven accidentally upon their coasts, who, besides giving them the names, could easily inform them of the direction in which the places lie from whence they came, and of the number of days they had been upon

<sup>\*</sup> See Bougainville's Voyage autour du Monde, p. 228. where we are told, that these people sometimes navigate at the distance of more than three hundred leagues.

the fea. In this manner, it may be supposed, that the natives of Wateeoo have increased their catalogue by the addition of Otaheite and its neighbouring isles, from the people we met with there, and also of the other islands these had heard of. We may thus account for that extensive knowledge attributed, by the gentlemen of the Endeavour\*, to Tupia, in such matters. And, with all due deference to his veracity, I presume that it was, by the same means of information, that he was able to direct the ship to Oheteroa, without having ever been there himself, as he pretended; which, on many accounts, is very improbable."

\* Hawkesworth's Collection, Vol. ii. p. 278,





## CHAP. X.

Progress of the Voyage, after leaving the Society Islands.—
Christmas Island discovered, and Station of the Ships there.—Boats sent ashore.—Great Success in catching Turtle.—An Eclipse of the Sun observed.—Distress of two Seamen who had lost their Way.—Inscription left in a Bottle.—Account of the Island.—Its Soil.—Trees and Plants.—Birds.—Its Size.—Form.—Situation.—Anchoring Ground.

FTER leaving Bolabola, I fleered to the Northward, close-hawled, with the wind between North East and East; hardly ever having it to the Southward of East, till after we had crossed the line, and had got into North latitudes. So that our course, made good, was always to the West of North, and, sometimes, no better than North West.

December.

Monday 8.

Though feventeen months had now elapsed since our departure from England, during which, we had not, upon the whole, been unprofitably employed, I was sensible that, with regard to the principal object of my instructions, our voyage was, at this time, only beginning; and, therefore, my attention to every circumstance that might contribute toward our safety, and our ultimate success, was now to be called forth anew. With this view I had examined into the state of our provisions at the last islands; and, as soon as I had left them, and got beyond the extent of my former dif-

coveries, I ordered a furvey to be taken of all the boatfwain's and carpenter's flores that were in the ships, that I might be fully informed of the quantity, state, and condition of every article; and, by that means, know how to use them to the greatest advantage.

Before I failed from the Society Islands, I lost no opportunity of inquiring of the inhabitants, if there were any islands in a North or a North West direction from them; but I did not find that they knew of any. Nor did we meet with any thing that indicated the vicinity of land, till we came to about the latitude of 8° South, where we began to see birds; such as boobies, tropic and men-of-war-birds, tern, and some other forts. At this time, our longitude was 205° East. Mendana, in his first voyage in 1568\*, discovered an island which he named Isla de Jesus, in latitude 6° 45' South, and 1450 leagues from Callao, which is 200° East longitude from Greenwich. We crossed this latitude near a hundred leagues to the Eastward of this longitude, and saw there many of the above-mentioned birds; which are seldom known to go very far from land.

Monday 22. Tuesday 23.

In the night, between the 22d and 23d, we croffed the line in the longitude of 203° 15' East. Here the variation of the compass was 6° 30' East nearly.

Wednes. 24.

On the 24th, about half an hour after day-break, land was discovered bearing North East by East, half East. Upon a nearer approach, it was found to be one of those low islands so common in this ocean; that is, a narrow bank of land inclosing the sea within. A few cocoa-nut trees were seen in two or three places; but, in general, the land had a very barren appearance. At noon, it extended from North East by East, to South by East, half East, about four miles

\* See Dalrymple's Collection, Vol. i. p. 45.

distant.

distant. The wind was at East South East; so that we were under a necessity of making a few boards, to get up to the lee, or West side; where we found from forty to twenty and fourteen fathoms water, over a bottom of fine fand; the least depth about half a mile from the breakers, and the greatest about one mile. The meeting with foundings determined me to anchor, with a view to try to get fome turtle; for the island seemed be a likely place to meet with them, and to be without inhabitants. Accordingly, we dropped anchor in thirty fathoms; and then a boat was dispatched to examine whether it was practicable to land; of which I had fome doubt, as the fea broke in a dreadful furf all along the shore. When the boat returned, the officer, whom I had intrufted with this examination, reported to me, that he could fee no place where a boat could land; but that there was great abundance of fish in the shoal water, without the breakers.

At day-break, the next morning, I fent two boats, one from Thursday 25. each ship, to fearch more accurately for a landing-place; and, at the same time, two others, to fish at a grappling near the shore. These last returned about eight o'clock, with upward of two hundred weight of fish. Encouraged by this fuccess, they were dispatched again after breakfast; and I then went in another boat, to take a view of the coaft, and attempt landing; but this I found to be wholly impracticable. Toward noon, the two boats, fent on the fame fearch, returned. The master, who was in that belonging to the Refolution, reported to me, that, about a league and a half to the North, was a break in the land, and a channel into the lagoon, consequently, that there was a fit place for landing; and that he had found the fame foundings off this entrance, as we had where we now lay. In confe-

quence

quence of this report the ships weighed anchor, and, after two or three trips, came to again in twenty fathoms water, over a bottom of fine dark sand, before a small island that lies at the entrance of the lagoon; and on each side of which there is a channel leading into it; but only sit for boats. The water in the lagoon itself is all very shallow.

Friday 26.

On the 26th, in the morning, I ordered Captain Clerke to fend a boat, with an officer, to the South East part of the lagoon, to look for turtle; and Mr. King and I went each in a boat to the North East part. I intended to have gone to the most Easterly extremity; but the wind blew too fresh to allow it, and obliged us to land more to leeward, on a fandy flat, where we caught one turtle; the only one that we faw in the lagoon. We walked, or rather waded, through the water, to an island; where finding nothing but a few birds. I left it, and proceeded to the land that bounds the fea to the North West, leaving Mr. King to observe the fun's meridian altitude. I found this land to be even more barren than the island I had been upon; but walking over to the sea-coast, I faw five turtles close to the shore. One of these we caught. and the rest made their escape. Not seeing any more, I returned on board, as did Mr. King foon after, without having feen one turtle. We, however, did not despair of getting a fupply; for fome of Captain Clerke's officers, who had been ashore on the land to the Southward of the channel leading into the lagoon, had been more fortunate, and caught feveral there.

Saturday 27.

In the morning of the 27th, the pinnace and cutter, under the command of Mr. King, were fent to the South East part of the island, within the lagoon; and the small cutter to the Northward, where I had been the day before;

both

both parties being ordered upon the fame fervice, to catch turtle. Captain Clerke having had fome of his people on shore all night, they had been so fortunate as to turn between forty and fifty on the fand, which were brought on board, with all expedition, this day. And in the afternoon, the party I had fent Northward returned with fix. They were fent back again, and remained there till we left the island; having in general pretty good fuccess.

On the 28th, I landed, in company with Mr. Bayly, on the Sunday 28. island which lies between the two channels into the lagoon, to prepare the telescopes for observing the approaching eclipse of the fun; which was one great inducement to my anchoring here. About noon, Mr. King returned with one boat, and eight turtles; leaving feven behind to be brought by the other boat, whose people were employed in catching more; and, in the evening, the fame boat was fent with water and provisions for them. Mr. Williamson now went to fuperintend this duty in the room of Mr. King, who remained on board, to attend the observation of the eclipse.

The next day, Mr. Williamson dispatched the two boats Monday 29. back to the ship, laden with turtle. At the same time, he fent me a meffage, defiring, that the boats might be ordered round by fea, as he had found a landing-place on the South East side of the island, where most of the turtle were caught; fo that, by fending the boats thither, the trouble would be faved of carrying them over the land to the infide of the lagoon, as had been hitherto done. The boats were, accordingly, dispatched to the place which he pointed out.

On the morning of the 30th, the day when the eclipse Tuesday 30. was to happen, Mr. King, Mr. Bayly, and myfelf, went ashore, on the small island above-mentioned, to attend the observation.

observation. The sky was over-cast, till past nine o'clock, when the clouds about the sun dispersed long enough to take its altitude, to rectify the time by the watch we made use of. After this, it was again obscured, till about thirty minutes past nine; and then we found, that the eclipse was begun. We now fixed the micrometers to the telescopes, and observed, or measured, the uneclipsed part of the sun's disk. At these observations, I continued about three-quarters of an hour before the end, when I left off; being, in fact, unable to continue them longer, on account of the great heat of the sun, increased by the restection from the sand.

The fun was clouded at times; but it was clear, when the eclipse ended, the time of which was observed as follows:

Mr. Bayly and I observed with the large achromatic telescopes; and Mr. King with a reflector. As Mr. Bayly's telescope and mine were of the same magnifying power, I ought not to have differed so much from him as I did. Perhaps, it was, in part, if not wholly, owing to a protuberance in the moon, which escaped my notice, but was seen by both the other gentlemen.

In the afternoon, the boats and turtling party, at the South East part of the island, all returned on board, except a seaman belonging to the Discovery, who had been missing two days. There were two of them at first, who had lost their way; but disagreeing about the most probable track to bring them back to their companions, they had separated;

and

and one of them joined the party, after having been abfent twenty-four hours, and been in great diffrefs. Not
a drop of fresh water could be had, for there is none upon
the whole island; nor was there a single cocoa-nut tree on
that part of it. In order to allay his thirst, he had recourse
to the singular expedient of killing turtle, and drinking
their blood. His mode of refreshing himself, when weary,
of which he said he felt the good effects, was equally whimfical. He undressed himself, and lay down for some time in
the shallow water upon the beach.

December.

It was a matter of furprize to every one, how these two men could contrive to lofe themselves. The land over which they had to travel, from the fea-coast to the lagoon, where the boats lay, was not more than three miles acros; nor was there any thing to obstruct their view; for the country was a flat, with a few shrubs scattered upon it; and, from many parts of it, the masts of the ships could easily be seen. But this was a rule of direction they never once thought of; nor did they recollect in what quarter of the island the ships had anchored; and they were as much at a lofs how to get back to them, or to the party they had straggled from, as if they had but just dropped from the clouds. Considering how firange a fet of beings the generality of feamen are, when on shore, instead of being surprized that these two men should thus lose their way, it is rather to be wondered at, that no more of the party were missing. Indeed, one of those who landed with me, was in a similar situation; but he had fagacity enough to know that the ships were to leeward, and got on board almost as soon as it was discovered that he had been left behind.

Wednef. 31.

As foon as Captain Clerke knew, that one of the stragglers was still in this awkward situation, he sent a party in search of him; but neither the man nor the party having come back, the next morning, I ordered two boats into the lagoon, to go different ways, in prosecution of the search. Not long after, Captain Clerke's party returned with their lost companion; and my boats having now no object left, I called them back by signal. This poor fellow must have suffered far greater distress than the other straggler; not only as having been lost a longer time, but as we found that he was too squeamish to drink turtle's blood.

Having some cocoa-nuts and yams on board, in a state of vegetation, I ordered them to be planted on the little island where we had observed the eclipse; and some melon-seeds were sown in another place. I also left, on the little island, a bottle containing this inscription:

Resolution, Jac. Cook, Pr. 1777. 1988 Discovery, Car. Clerke, Pr. 1777.

January. Thursday 1. On the ist of January 1778, I sent boats to bring on board all our parties from the land, and the turtle they had caught. Before this was completed, it was late in the afternoon; so that I did not think proper to fail till next morning. We got at this island, to both ships, about three hundred turtle, weighing, one with another, about ninety or a hundred pounds. They were all of the green kind; and perhaps as good as any in the world. We also caught, with hook and line, as much fish as we could consume, during our stay. They consisted principally of cavallies, of different sizes; large and small snappers; and a few of two

forts

forts of rock-fish; one with numerous spots of blue, and the other with whitish streaks scattered about. 1778. January.

The foil of this island, in some places, is light and black, evidently composed of decayed vegetables, the dung of birds, and fand. There are other places again, where nothing but marine productions, fuch as broken coral stones, and shells, are to be feen. These are deposited in long, narrow ridges, lying in a parallel direction with the fea-coaft, not unlike a ploughed field; and must have been thrown up by the waves, though, at this time, they do not reach within a mile of fome of these places. This seems to furnish an incontestable proof, that the island has been produced by accessions from the sea, and is in a state of increase; for not only the broken pieces of coral, but many of the shells, are too heavy and large to have been brought. by any birds, from the beach, to the places where they now lie. Not a drop of fresh water was any where found, though frequently dug for. We met with feveral ponds of falt water, which had no visible communication with the sea, and must, therefore, in all probability, be filled by the water filtrating through the fand, in high tides. One of the loft men found some falt on the South East part of the island. But, though this was an article of which we were in want. a man who could lose himself, as he did, and not know whether he was travelling East, West, North, or South, was not to be depended upon as a fit guide to conduct us to the place.

There were not the smallest traces of any human being having ever been here before us; and, indeed, should any one be so unfortunate as to be accidentally driven upon the island, or left there, it is hard to say, that he could be able January.

to prolong existence. There is, indeed, abundance of birds and fish; but no visible means of allaying thirst, nor any vegetable that could supply the place of bread, or correct the bad effects of an animal diet; which, in all probability, would soon prove fatal alone. On the few cocoa-trees upon the island, the number of which did not exceed thirty, very little fruit was found; and, in general, what was found, was either not fully grown, or had the juice falt, or brackish. So that a ship touching here, must expect nothing but fish and turtle; and of these an abundant supply may be depended upon.

On fome parts of the land were a few low trees. Mr. Anderson gave me an account, also, of two small shrubs, and of two or three small plants; all which we had seen on Palmerston's Island, and Otakootaia. There was also a species of sida, or Indian mallow; a fort of pursian; and another small plant, that seemed, from its leaves, a mesembryanthemum; with two species of grass. But each of these vegetable productions was in so small a quantity, and grew with so much languor, that one is almost surprized that the species do not become extinct.

Under the low trees above-mentioned, fat infinite numbers of a new species of tern, or egg-bird. These are black above, and white below, with a white arch on the fore-head; and are rather larger than the common noddy. Most of them had lately hatched their young; which lay under old ones, upon the bare ground. The rest had eggs; of which they only lay one, larger than that of a pigeon, bluish and speckled with black. There were also a good many common boobies; a fort that are almost like a gannet; and a sooty, or chocolate-coloured one, with a white

belly. To this lift we must add men-of-war-birds; tropicbirds; curlews; fand-pipers; a small land-bird like a hedge-sparrow; land-crabs; small lizards; and rats.

January.

As we kept our Christmas here, I called this discovery Christmas Island. I judge it to be about fifteen or twenty leagues in circumference. It seemed to be of a semicircular form; or like the moon in the last quarter, the two horns being the North and South points; which bear from each other nearly North by East, and South by West, four or five leagues distant. This West side, or the little isle at the entrance into the lagoon, upon which we observed the eclipse, lies in the latitude of 1° 59' North, and in the longitude of 202° 30' East, determined by a considerable number of lunar observations, which differed only 7' from the time-keeper; it being so much less. The variation of the compass was 6° 22½ East; and the dip of the North end of the needle 11° 54'.

Christmas Island, like most others in this ocean, is bounded by a reef of coral rocks, which extends but a little way from the shore. Farther out than this reef, on the West side, is a bank of sine sand, extending a mile into the sea. On this bank is good anchorage, in any depth between eighteen and thirty fathoms. In less than the first mentioned depth, the reef would be too near; and in more than the last, the edge of the bank would not be at a sufficient distance. During the time we lay here, the wind blew, constantly, a fresh gale at East, or East by South, except one or two days. We had, always, a great swell from the Northward, which broke upon the reef, in a prodigious surf. We had found this swell before we came to the island; and it continued for some days after we left it.

build from the course of the land the state of the delibert of the state of the sta

## CHAP. X. Deno last of A

Some Islands discovered.—Account of the Natives of Atooi, who come off to the Ships, and their Behaviour on going on board.—One of them killed.—Precautions used to prevent Intercourse with the Females.—A watering-place found.—Reception upon landing.—Excursion into the Country.—A Morai visited and described.—Graves of the Chiefs, and of the human Sacrifices, there buried.—Another Island, called Oneeheow visited.—Ceremonies performed by the Natives, who go off to the Ships.—Reasons for believing that they are Cannibals.—A Party sent ashore, who remain two Nights.—Account of what passed on landing.—The Ships leave the Islands, and proceed to the North.

January. Friday 2. On the 2d of January, at day-break, we weighed anchor, and refumed our course to the North; having sine weather, and a gentle breeze at East, and East South East, till we got into the latitude of 7° 45' North, and the longitude of 205° East, where we had one calm day. This was succeeded by a North East by East, and East North East wind. At first it blew faint, but freshened as we advanced to the North. We continued to see birds every day, of the forts last mentioned; sometimes in greater numbers than others; and between the latitude of 10° and 11°, we saw several turtle. All these are looked upon as signs of the vicinity of

land. However, we discovered none till day-break, in the morning of the 18th, when an island made its appearance, bearing North East by East; and, foon after, we faw more land bearing North, and entirely detached from the former. Both had the appearance of being high land. At noon, the first bore North East by East, half East, by estimation about eight or nine leagues diftant; and an elevated hill, near the East end of the other, bore North, half West. Our latitude, at this time, was 21° 12', North; and longitude 200° 41', East. We had now light airs and calms, by turns; fo that, at funfet, we were not less than nine or ten leagues from the peareft land.

On the 19th, at fun-rife, the island first seen, bore East, se- Monday 19veral leagues distant. This being directly to windward, which prevented our getting near it, I flood for the other, which we could reach; and, not long after, discovered a third island in the direction of West North West, as far distant as land could be feen. We had now a fine breeze at East by North; and I steered for the East end of the second island; which, at noon, extended from North, half East, to West North West, a quarter West, the nearest part being about two leagues distant. At this time, we were in some doubt whether or no the land before us was inhabited: but this doubt was foon cleared up, by feeing fome canoes coming off from the shore, toward the ships. I immediately brought to, to give them time to join us. They had from three to fix men each; and, on their approach, we were agreeably furprized to find, that they fooke the language of Otaheite, and of the other islands we had lately vifited. It required but very little address, to get them to come along-fide; but no intreaties could prevail upon any of them to come on board. I tied fome brass medals to a

January.

rope, and gave them to those in one of the canoes, who, in return, tied fome fmall mackerel to the rope, as an equivalent. This was repeated; and fome fmall nails, or bits of iron, which they valued more than any other article, were given them. For these they exchanged more fish, and a fweet potatoe; a fure fign that they had fome notion of bartering; or, at least, of returning one present for another. They had nothing else in their canoes, except some large gourd shells, and a kind of fishing-net; but one of them offered for fale the piece of stuff that he wore round his waist, after the manner of the other islands. These people were of a brown colour; and, though of the common fize, were floutly made. There was little difference in the casts of their colour, but a considerable variation in their features; fome of their vifages not being very unlike those of Europeans. The hair of most of them was cropt pretty Thort; others had it flowing loofe; and, with a few, it was tied in a bunch on the crown of the head. In all, it feemed to be naturally black; but most of them had stained it, as is the practice of the Friendly Islanders, with some stuff which gave it a brown or burnt colour. In general, they wore their beards. They had no ornaments about their persons, nor did we observe that their ears were perforated; but some were punctured on the hands, or near the groin, though in a small degree; and the bits of cloth, which they wore, were curiously stained with red, black, and white colours. They feemed very mild; and had no arms of any kind, if we except fome fmall flones, which they had evidently brought for their own defence; and these they threw overboard when they found that they were not wanted.

Seeing no figns of an anchoring-place at this Eastern extreme of the island, I bore away to leeward, and ranged along

1778. January.

along the South East side, at the distance of half a league from the shore. As soon as we made fail, the canoes left us; but others came off, as we proceeded along the coaft, bringing with them roafting-pigs, and fome very fine potatoes, which they exchanged, as the others had done, for whatever was offered to them. Several small pigs were purchased for a fixpenny nail; so that we again found ourfelves in a land of plenty; and just at the time when the turtle, which we had fo fortunately procured at Christmas Island, were nearly expended. We passed several villages; fome feated near the fea, and others farther up the country. The inhabitants of all of them crowded to the shore, and collected themselves on the elevated places to view the ships. The land upon this fide of the island rifes, in a gentle slope, from the fea to the foot of the mountains, which occupy the centre of the country, except at one place near the East end, where they rife directly from the fea, and feemed to be formed of nothing but stone, or rocks lying in horizontal frata. We faw no wood, but what was up in the interior part of the island, except a few trees about the villages; near which, also, we could observe several plantations of plantains and fugar-canes, and fpots that feemed cultivated for roots.

We continued to found, without striking ground with a line of fifty fathoms, till we came abreast of a low point, which is about the middle of this side of the island, or rather nearer the North West end. Here we met with twelve and fourteen fathoms, over a rocky bottom. Being past this point, from which the coast trended more Northerly, we had twenty, then sixteen, twelve, and, at last, sive fathoms over a fandy bottom. The last foundings were about a mile from the shore. Night now put a stop to any farther researches;

January.
Tuefday 20.

and we fpent it flanding off and on. The next morning, we flood in for the land, and were met with feveral canoes filled with people; fome of whom took courage, and ventured on board.

In the course of my several voyages, I never before met with the natives of any place fo much aftonished, as these people were, upon entering a ship. Their eyes were continually flying from object to object; the wildness of their looks and gestures fully expressing their entire ignorance about every thing they faw, and strongly marking to us, that, till now, they had never been visited by Europeans, nor been acquainted with any of our commodities, except iron; which, however, it was plain, they had only heard of, or had known it in some small quantity, brought to them at some distant period. They seemed only to underfland, that it was a substance, much better adapted to the purposes of cutting, or of boring of holes, than any thing their own country produced. They asked for it by the name of hamaite, probably referring to some instrument, in the making of which iron could be usefully employed; for they applied that name to the blade of a knife, though we could be certain that they had no idea of that particular infirument; nor could they, at all, handle it properly. For the fame reason, they frequently called iron by the name of toe, which, in their language, fignifies a hatchet, or rather a kind of adze. On asking them what iron was, they immediately answered, "We do not know; you know what it is, and we only understand it as toe, or bamaite." When we shewed them some beads, they asked first, " What they were; and then, whether they should eat them." But on their being told, that they were to be hung in their ears, they returned them as useless. They were equally indifferent

ferent as to a looking-glass, which was offered them, and returned it, for the fame reason; but sufficiently expressed their defire for bamaite and toe, which they wished might be very large. Plates of earthen-ware, china cups, and other fuch things, were fo new to them, that they asked if they were made of wood; but wished to have some, that they might carry them to be looked at on shore. They were, in fome respects, naturally well bred; or, at least, fearful of giving offence, asking, where they should fit down, whether they might spit upon the deck, and the like. Some of them repeated a long prayer before they came on board; and others, afterward, fung and made motions with their hands, fuch as we had been accustomed to see in the dances of the islands we had lately visited. There was another circumflance, in which they also perfectly resembled those other islanders. At first, on their entering the ship, they endeavoured to fleal every thing they came near; or rather to take it openly, as what we either should not resent, or not hinder. We foon convinced them of their mistake; and if they, after some time, became less active in appropriating to themselves whatever they took a fancy to, it was because they found that we kept a watchful eye over them.

At nine o'clock, being pretty near the shore, I sent three armed boats, under the command of Lieutenant William-son, to look for a landing-place, and for fresh water. I ordered him, that if he should find it necessary to land in search of the latter, not to suffer more than one man to go with him out of the boats. Just as they were putting off from the ship, one of the natives having stolen the butcher's cleaver, leaped overboard, got into his canoe, and hastened to the shore, the boats pursuing him in vain.

January.

The order not to permit the crews of the boats to go on shore was iffued, that I might do every thing in my power to prevent the importation of a fatal disease into this island, which I knew fome of our men now laboured under, and which, unfortunately, had been already communicated by us to other islands in these seas. With the same view, I ordered all female vifiters to be excluded from the ships. Many of them had come off in the canoes. Their fize, colour, and features did not differ much from those of the men; and though their countenances were remarkably open and agreeable, there were few traces of delicacy to be feen, either in their faces, or other proportions. The only difference in their drefs, was their having a piece of cloth about the body, reaching from near the middle, to half-way down the thighs, instead of the maro worn by the other fex. They would as readily have favoured us with their company on board as the men; but I wished to prevent all connection, which might, too probably, convey an irreparable injury to themfelves, and, through their means, to the whole nation. Another necessary precaution was taken, by strictly enjoining, that no person, known to be capable of propagating the infection, should be fent upon duty out of the ships.

Whether these regulations, dictated by humanity, had the desired effect, or no, time only can discover. I had been equally attentive to the same object, when I sirst visited the Friendly Islands; yet I afterward found, with real concern, that I had not succeeded. And I am much afraid, that this will always be the case, in such voyages as ours, whenever it is necessary to have a number of people on shore. The opportunities and inducements to an intercourse between the sexes are then too numerous to be guarded against;

1778. January.

against; and however confident we may be of the health of our men, we are often undeceived too late. It is even a matter of doubt with me, if it be always in the power of the most skilful of the faculty to pronounce, with any certainty, whether a person who has been under their care, in certain stages of this malady, is so effectually cured, as to leave no possibility of his being still capable of communicating the taint. I think I could mention fome inflances which justify my prefuming to hazard this opinion. It is, likewise, well known, that, amongst a number of men, there are, generally, to be found fome fo bashful as to endeavour to conceal their labouring under any fymptoms of this diforder. And there are others, again, fo profligate, as not to care to whom they communicate it. Of this last, we had an inflance at Tongataboo, in the gunner of the Discovery, who had been flationed on shore to manage the trade for that ship. After he knew that he had contracted this disease, he continued to have connections with different women, who were supposed not to have already contracted it. His companions exposulated with him without effect; till Captain Clerke, hearing of this dangerous irregularity of conduct, ordered him on board.

While the boats were occupied in examining the coast, we stood on and off with the ships, waiting for their return. About noon, Mr. Williamson came back, and reported, that he had seen a large pond behind a beach near one of the villages, which the natives told him contained fresh water; and that there was anchoring-ground before it. He also reported, that he had attempted to land in another place, but was prevented by the natives, who, coming down to the boats in great numbers, attempted to take away the oars, muskets, and, in short, every thing that they could

January.

lay hold of; and pressed so thick upon him, that he was obliged to fire, by which one man was killed. But this unhappy circumstance I did not know till after we had left the island; so that all my measures were directed as if nothing of the kind had happened. Mr. Williamson told me, that, after the man fell, his countrymen took him up, carried him off, and then retired from the boat; but still they made signals for our people to land, which he declined. It did not appear to Mr. Williamson, that the natives had any design to kill, or even to hurt, any of his party; but they seemed excited by mere curiosity, to get from them what they had, being, at the same time, ready to give, in return, any thing of their own.

After the boats were on board, I dispatched one of them to lie in the best anchoring-ground; and as soon as she had got to this flation, I bore down with the ships, and anchored in twenty-five fathoms water; the bottom a fine grey fand. The East point of the road, which was the low point before mentioned, bore South 51° East; the West point, North 65° West; and the village, behind which the water was faid to be, North East by East, distant one mile. But, little more than a quarter of a mile from us, there were breakers, which I did not fee till after the Resolution was placed. The Difcovery anchored to the Eastward of us, and farther from the land. The ships being thus stationed, between three and four o'clock, I went ashore with three armed boats, and twelve marines, to examine the water, and to try the difposition of the inhabitants, several hundred of whom were affembled on a fandy beach before the village; behind it was a narrow valley, the bottom of which was occupied by the piece of water.

The very inflant I leaped on shore, the collected body of the natives all fell flat upon their faces, and remained in that very humble posture, till, by expressive signs, I prevailed upon them to rife. They then brought a great many small pigs, which they prefented to me, with plantain-trees, using much the same ceremonies that we had seen practifed, on fuch occasions, at the Society and other islands; and a long prayer being spoken by a single person, in which others of the affembly fometims joined. I expressed my acceptance of their proffered friendship, by giving them, in return, fuch prefents as I had brought with me from the ship for that purpose. When this introductory business was finished, I stationed a guard upon the beach, and got some of the natives to conduct me to the water, which proved to be very good, and in a proper fituation for our purpose. It was fo confiderable, that it may be called a lake; and it extended farther up the country than we could fee. Having fatisfied myself about this very effential point, and about the peaceable disposition of the natives, I returned on board; and then gave orders that every thing should be in readiness for landing and filling our water-casks in the morning; Wednes. 232 when I went ashore with the people employed in that service, having a party of mariners with us for a guard, who were flationed on the beach.

As foon as we landed, a trade was fet on foot for hogs and potatoes, which the people of the island gave us in exchange for nails and pieces of iron, formed into fomething like chiffels. We met with no obstruction in watering; on the contrary, the natives affifted our men in rolling the casks to and from the pool; and readily performed whatever we required. Every thing thus going on to my fatisfaction, and confidering my prefence on the fpot as unneceffary, January.

ceffary, I left the command to Mr. Williamson, who had landed with me, and made an excursion into the country, up the valley, accompanied by Mr. Anderson and Mr. Webber; the former of whom was as well qualified to describe with the pen, as the latter was to represent with his pencil, every thing we might meet with worthy of observation. A numerous train of natives followed us; and one of them. whom I had diffinguished for his activity in keeping the rest in order, I made choice of as our guide. This man, from time to time, proclaimed our approach; and every one, whom we met, fell proftrate upon the ground, and remained in that position till we had passed. This, as I afterward understood, is the mode of paying their respect to their own great Chiefs. As we ranged down the coast from the East, in the ships, we had observed at every village one or more elevated white objects, like pyramids or rather obelifks; and one of these, which I guessed to be at least fifty feet high, was very conspicuous from the ship's anchoring station, and feemed to be at no great diffance up this valley. To have a nearer inspection of it, was the principal object of my walk. Our guide perfectly understood that we wished to be conducted to it. But it happened to be fo placed, that we could not get at it, being separated from us by the pool of water. However, there being another of the fame kind within our reach, about half a mile off, upon our fide of the valley, we fet out to visit that. The moment we got to it, we faw that it flood in a burying-ground, or morai; the refemblance of which, in many respects, to those we were fo well acquainted with at other islands in this ocean, and particularly Otaheite, could not but strike us; and we also foon found, that the feveral parts that compose it, were called by the fame names. It was an oblong space, of confiderable

confiderable extent, furrounded by a wall of stone, about four feet high. The space inclosed was loosely paved with smaller stones; and at one end of it, stood what I call the pyramid, but. in the language of the island, is named benananoo; which appeared evidently to be an exact model of the larger one, obferved by us from the ships. It was about four feet square at the base, and about twenty feet high. The four sides were composed of small poles interwoven with twigs and branches, thus forming an indifferent wicker-work, hollow or open within, from bottom to top. It feemed to be rather in a ruinous state; but there were sufficient remaining marks, to shew, that it had originally been covered with a thin, light, grey cloth; which these people, it should seem, consecrate to religious purposes; as we could see a good deal of it hanging in different parts of the morai; and some of it had been forced upon me when I first landed. On each side of the pyramid were long pieces of wicker-work, called bereance, in the fame ruinous condition; with two flender poles, inclining to each other, at one corner, where fome plantains were laid upon a board, fixed at the height of five or fix feet. This they called berairemy; and informed us, that the fruit was an offering to their God, which makes it agree exactly with the whatta of Otaheite. Before the henananoo were a few pieces of wood, carved into fomething like human figures, which, with a stone near two feer high, covered with pieces of cloth, called hoho, and confecrated to Tongarooa, who is the God of these people, still more and more reminded us of what we used to meet with in the morais of the islands we had lately left \*. Adjoining to these, on the outfide of the morai, was a fmall shed, no bigger than a dog-

<sup>\*</sup> See the description of the moral, in Otaheite, where the human sacrifice was offered, at which Captain Cook was present.

January.

kennel, which they called *bareepaboo*; and before it was a grave, where, as we were told, the remains of a woman lay.

On the farther fide of the area of the morai, stood a house or shed, about forty feet long, ten broad in the middle, each end being narrower, and about ten feet high. This, which, though much longer, was lower than their common dwelling-places, we were informed, was called hemanaa. entrance into it was at the middle of the fide, which was in the morai. On the farther fide of this house, opposite the entrance, flood two wooden images, cut out of one piece, with pedeftals, in all about three feet high; neither very indifferently defigned nor executed. These were said to be Eatooa no Veheina, or representations of goddesses. On the head of one of them was a carved helmet, not unlike those worn by the ancient warriors; and on that of the other, a cylindrical cap, refembling the head-dress at Otaheite, called tomou; and both of them had pieces of cloth, tied about the loins, and hanging a confiderable way down. At the fide of each, was also a piece of carved wood, with bits of the cloth hung on them, in the fame manner; and between, or before, the pedestals, lay a quantity of fern, in a heap. It was obvious, that this had been deposited there, piece by piece, and at different times; for there was of it, in all states, from what was quite decayed, to what was still fresh and green.

In the middle of the house, and before the two images, was an oblong space, inclosed by a low edging of stone, and covered with shreds of the cloth so often mentioned. This, on inquiry, we found, was the grave of seven Chiefs, whose names were enumerated, and the place was called Hensens. We had met already with so many striking instances of refemblance.

femblance, between the burying-place we were now visiting, and those of islands we had lately come from in the South Pacific, that we had little doubt in our minds, that the refemblance existed also, in the ceremonies practifed here, and particularly in the horrid one of offering human facrifices. Our fuspicions were too soon confirmed, by direct evidence. For, on coming out of the house, just on one side of the entrance, we faw a small square place, and another still less, near it; and on asking, what these were? Our guide immediately informed us, that in the one was buried a man who had been facrificed; a Taata (Tanata or Tangata, in this country) taboo (tafoo, as here pronounced); and in the other, a hog, which had also been made an offering to the divinity. At a little distance from these, near the middle of the morai, were three more of these square, inclosed places, with two pieces of carved wood at each, and upon them a heap of fern. These, we were told, were the graves of three Chiefs; and before them, was an oblong, inclosed space, to which our conductor also gave the name of Tangata-taboo; telling us, fo explicitly, that we could not mistake his meaning, that three human facrifices had been buried there; that is, one at the funeral of each Chief. It was with most fincere concern, that I could trace, on fuch undoubted evidence, the prevalence of these bloody rites, throughout this immense ocean, amongst people disjoined by such a distance, and even ignorant of each other's existence, though fo strongly marked as originally of the same nation. It was no small addition to this concern, to reflect, that every appearance led us to believe, that the barbarous practice was very general here. The island seemed to abound with fuch places of facrifice as this which we were now vifiting, and which appeared to be one of the most inconsiderable of

January.

1778. January. them; being far less conspicuous than several others which we had seen, as we sailed along the coast, and particularly than that on the opposite side of the water, in this valley; the white benananoo, or pyramid, of which, we were now almost sure, derived its colour only from pieces of the consecrated cloth laid over it. In several parts, within the inclosure of this burying-ground, were planted trees of the cordia sebestina; some of the morinda citrisolia; and several plants of the etee, or jejee, of Tongataboo, with the leaves of which the bemanaa was thatched; and, as I observed, that this plant was not made use of in thatching their dwelling-houses, probably it is reserved entirely for religious purposes.

Our road to and from the morai, which I have described, lay through the plantations. The greatest part of the ground was quite flat, with ditches full of water interfecting different parts, and roads that feemed artificially raifed to fome height. The interspaces were, in general, planted with taro, which grows here with great strength, as the fields are funk below the common level, fo as to contain the water necessary to nourish the roots. This water probably comes from the fame fource, which supplies the large pool from which we filled our casks. On the drier spaces were several fpots, where the cloth-mulberry was planted, in regular rows; also growing vigorously, and kept very clean. The cocoatrees were not in fo thriving a flate, and were all low; but the plantain-trees made a better appearance; though they were not large. In general, the trees round this village, and which were feen at many of those which we passed before we anchored, are the cordia sebestina; but of a more diminutive fize than the product of the Southern isles. greatest part of the village stands near the beach, and confifts

fifts of above fixty houses there; but, perhaps, about forty more stand scattered about, farther up the country, toward the burying-place.

January.

After we had examined, very carefully, every thing that was to be feen about the morai, and Mr. Webber had taken drawings of it, and of the adjoining country, we returned by a different route. I found a great crowd affembled at the beach; and a brifk trade for pigs, fowls, and roots, going on there, with the greatest good order; though I did not observe any particular person, who took the lead amongst the rest of his countrymen. At noon, I went on board todinner, and then fent Mr. King, to command the party ashore. He was to have gone upon that service in the morning, but was then detained in the ship, to make lunar observations. In the afternoon, I landed again, accompanied by Captain Clerke, with a view to make another excursion up the country. But, before this could be put in execution, the day was too far fpent; fo that I laid afide my intention for the prefent; and it so happened, that I had not another opportunity. At fun-fet, I brought every body on board; having procured, in the course of the day, nine tons of water; and, by exchanges, chiefly for nails and pieces of iron, about feventy or eighty pigs, a few fowls, a quantity of potatoes, and a few plantains, and tare roots. These people merited our best commendations, in this commercial intercourse, never once attempting to cheat us, either ashore, or along-side the ships. Some of them, indeed, as already mentioned, at first, betrayed a thievish difposition; or rather, they thought, that they had a right to every thing they could lay their hands upon; but they foon laid aside a conduct, which, we convinced them, they could? not perfevere in with impunity.

Amongst

January.

Amongst the articles which they brought to barter, this day, we could not help taking notice of a particular fort of cloak and cap, which, even in countries where drefs is more particularly attended to, might be reckoned elegant. The first, are nearly of the fize and shape of the short cloaks worn by the women in England, and by the men in Spain, reaching to the middle of the back, and tied loofely before. The ground of them is a net-work, upon which the most beautiful red and yellow feathers are fo closely fixed, that the furface might be compared to the thickest and richest velvet, which they resemble, both as to the feel, and the gloffy appearance. The manner of varying the mixture is very different; fome having triangular spaces of red and vellow, alternately; others, a kind of crescent; and some that were entirely red, had a broad yellow border, which made them appear, at some distance, exactly like a scarlet cloak edged with gold lace. The brilliant colours of the feathers, in those that happened to be new, added not a little to their fine appearance; and we found, that they were in high estimation with their owners; for they would not, at first, part with one of them, for any thing that we offered, asking no less a price than a musquet. However, some were afterward purchased for very large nails. Such of them as were of the best fort, were scarce; and it should feem, that they are only used on the occasion of some particular ceremony, or diversion; for the people who had them, always made some gesticulations, which we had seen used before by those who fung.

The cap is made almost exactly like a helmet, with the middle part, or crest, sometimes of a hand's breadth; and it sits very close upon the head, having notches to admit the ears. It is a frame of twigs and offers, covered with a net-

work,

work, into which are wrought feathers, in the fame manner as upon the cloaks, though rather closer, and less diverfified; the greater part being red, with some black, yellow,
or green stripes, on the sides, following the curve direction
of the crest. These, probably, complete the dress, with
the cloaks; for the natives, sometimes, appeared in both
together.

January.

We were at a lofs to guess from whence they could get fuch a quantity of these beautiful feathers; but were soon informed, as to one fort; for they afterward brought great numbers of skins of small red birds for sale, which were often tied up in bunches of twenty or more, or had a small wooden skewer run through their nostrils. At the first, those that were bought, consisted only of the skin from behind the wings forward; but we, afterward, got many with the hind part, including the tail and feet. The first, however, ftruck us, at once, with the origin of the fable formerly adopted, of the birds of paradife wanting legs; and fufficiently explained that circumstance. Probably the people of the islands East of the Moluccas, from whence the skins of the birds of paradife are brought, cut off their feet, for the very reason assigned by the people of Atooi, for the like practice; which was, that they hereby can preserve them with greater eafe, without losing any part which they reckon valuable. The red-bird of our island, was judged by Mr. Anderson to be a species of merops, about the size of a sparrow; of a beautiful scarlet colour, with a black tail and wings; and an arched bill, twice the length of the head, which, with the feet, was also of a reddish colour. The contents of the heads were taken out, as in the birds of paradife; but it did not appear, that they used any other method to preferve them, than by fimple drying; for the ikins,

January.

fkins, though moift, had neither a tafte nor fmell that could give room to suspect the use of antiputrescent sub-stances\*.

Thursday 22,

In the night, and all the morning, on the 22d, it rained almost continually. The wind was at South East, South South East, and South; which brought in a short, chopping sea; and as there were breakers little more than two cables length from the stern of our ship, her situation was none of the safest. The surf broke so high against the shore, that we could not land in our boats; but the day was not wholly lost; for the natives ventured in their canoes, to bring off to the ships hogs and roots, which they bartered as before. One of our visiters, on this occasion, who offered some sistendances, to sale, was observed to have a very small parcel, tied

\* It is matter of real curiofity to observe, how very extensively the predilection for red feathers is spread throughout all the islands of the Pacific Ocean: and the additional circumstance, mentioned in this paragraph, will, probably, be looked upon, by those who amuse themselves in tracing the wonderful migrations of the same family, or tribe, as a confirmation of that hypothesis (built indeed on other instances of resemblance), which considers New Guinea, and its neighbouring East India islands, from whence the Dutch bring their birds of paradise, as originally peopled by the same race, which Captain Cook sound at every island from New Zealand to this new group, to which Atooi belongs.

What Mr. Sonnerat tells us, about the bird of paradife, agrees perfectly with the account here given of the preserved red-birds. Speaking of the Papous, he proceeds thus: "Ils nous présenterent plusieurs especes d'oiseaux, aussi élégants par leur forme, que brillants par l'éclat de leur couleurs. La dépouille des oiseaux sert à la parure des Chess, qui la portent attachée à leurs bonnets en forme d'aigrettes. Mais en préparant les peaux, ils coupent les pieds. Les Hollandois, qui trassiquent sur ces cotes, y achetent de ces peaux ainsi préparées, les transportent en Perse, à Surate, dans les Indes, où ils les vendent fort chère aux habitans riches, qui en sont des aigrettes pour leurs turbans, & pour le casque des guerriers, & qui en parent leur chevaux. C'est de là qu'est venue l'opinion, qu'une de ces especes d'oiseaux (l'oiseau de paradis) n'a point de pattes. Les Hollandois ont accrédité ces fables, qui, en jetant du merveilleux sur l'objet dont ils trassiquoient, étoient propres à le rendre plus précieux, & à en rechausser la valeur."

Voyage à la Nouvelle Guinée, p. 154.

to the firing of one of them, which he separated with great

. 1778.

care, and referved for himself, when he parted with the hook. Being asked, what it was? He pointed to his belly, and fpoke fomething of its being dead; at the fame time faying, it was bad; as if he did not with to answer any more questions about it. On feeing him so anxious to conceal the contents of this parcel, he was requested to open it, which he did with great reluctance, and fome difficulty, as it was wrapped up in many folds of cloth. We found, that it contained a thin bit of flesh, about two inches long,

which, to appearance, had been dried, but was now wet with falt water. It fruck us, that it might be human flesh, and that these people might, perhaps, eat their enemies; as we knew, that this was the practice of fome of the natives of the South Sea islands. The question being put to the person who produced it, he answered, that the flesh was part of a man. Another of his countrymen, who flood by him, was then asked, whether it was their custom to eat those killed in battle? and he immediately answered in the affirmative. serious a harbour here winder of society affirmative.

There were some intervals of fair weather in the afternoon; and the wind then inclined to the East and North East; but, in the evening, it veered back again to South South East, and the rain also returned, and continued all night. Very luckily, it was not attended with much wind. We had, however, prepared for the worft, by dropping the fmall bower anchor; and firiking our top-gallant-yards.

At feven o'clock, the next morning, a breeze of wind Friday 234 fpringing up at North East, I took up the anchors, with a view of removing the ship farther out. The moment that the last anchor was up, the wind veered to the East, which o of boill eaw direct VOL. II. made

1778. January.

made it necessary to fet all the fail we could, in order to clear the shore; fo that, before we had tolerable fea-room. we were driven fome distance to leeward. We made a stretch off, with a view to regain the road; but having very little wind, and a strong current against us, I found, that this was not to be effected. I therefore dispatched Messrs. King and Williamson ashore, with three boats, for water, and to trade for refreshments. At the same time, I sent an order to Captain Clerke, to put to fea after me, if he should fee that I could not recover the road. Being in hopes of finding one, or perhaps a harbour, at the West end of the island, I was the less anxious about getting back to my former station. But as I had fent the boats thither, we kept to windward as much as possible; notwithstanding which, at noon, we were three leagues to leeward. As we drew near the West end of the island, we found the coast to round gradually to the North Eaft, without forming a creek, or cove, to shelter a veffel from the force of the fwell, which rolled in from the North, and broke upon the shore in a prodigious surf; so that all hopes of finding a harbour here vanished.

Several canoes came off in the morning, and followed us as we flood out to fea, bartering their roots and other articles. Being very averse to believe these people to be cannibals, notwithstanding the suspicious circumstance which had happened the day before, we took occasion now to make fome more inquiries about this. A fmall wooden inftrument, befet with sharks teeth, had been purchased; and from its refemblance to the faw or knife used by the New Zealanders, to diffect the bodies of their enemies, it was fuspected to have the same use here. One of the natives being asked about this, immediately gave the name of the instrument, and told us, that it was used to cut out the fleshy

1778.

fleshy part of the belly, when any person was killed. This explained and confirmed the circumstance above-mentioned, of the person pointing to his belly. The man, however, from whom we now had this information, being asked, if his countrymen eat the part thus cut out? denied it frongly; but, upon the question being repeated, shewed some degree of fear, and fwam to his canoe. Just before he reached it, he made figns, as he had done before, expressive of the use of the instrument. And an old man, who sat foremost in the canoe, being then asked, whether they eat the flesh? answered in the affirmative, and laughed, seemingly at the simplicity of such a question. He affirmed the fact, on being asked again; and also said, it was excellent food, or, as he expressed it, " favoury eating."

At feven o'clock in the evening, the boats returned, with two tons of water, a few hogs, a quantity of plantains, and fome roots. Mr. King informed me, that a great number of the inhabitants were at the watering or landing place. He fupposed, that they had come from all parts of the island. They had brought with them a great many fine fat hogs, to barter; but my people had not commodities with them equal to the purchase. This, however, was no great lofs; for we had already got as many on board, as we could well manage for immediate use; and, wanting the materials, we could not have falted them. Mr. King also told me, that a great deal of rain had fallen ashore, whereas, out at sea, we had only a few showers; and that the surf had run fo high, that it was with great difficulty our men landed, and got back into the boats.

We had light airs and calms, by turns, with showers of rain, all night; and at day-break, in the morning of the 24th, we found, that the currents had carried the ship to Saturday 24.

January.

the North West and North; so that the West end of the island, upon which we had been, called Atooi by the natives, bore East, one league distant; another island, called Oreehoua, West by South; and the high land of a third island, called Oneeheow, from South West by West, to West South West. Soon after, a breeze sprung up at North; and, as I expected that this would bring the Difcovery to fea, I fleered for Oneeheow, in order to take a nearer view of it, and to anchor there, if I should find a convenient place. I continued to fleer for it, till past eleven o'clock, at which time we were about two leagues from it. But not feeing the Difcovery, and being doubtful whether they could fee us, I was fearful lest some ill consequence might attend our separating fo far. I, therefore, gave up the defign of vifiting Oneeheow for the prefent, and flood back to Atooi, with an intent to anchor again in the road, to complete our water. At two o'clock in the afternoon, the Northerly wind died away, and was fucceeded by variable light airs and calms, that continued till eleven at night, with which we stretched to the South East, till day-break in the morning of the 25th, when we tacked and flood in for Atooi road, which bore about North from us; and, foon after, we were joined by the Difcovery.

Sunday 25.

We fetched in with the land about two leagues to leeward of the road, which, though fo near, we never could recover; for what we gained at one time, we lost at another; so that, by the morning of the 29th, the currents had carried us Westward, within three leagues of Oneeheow. Being tired with plying so unsuccessfully, I gave up all thoughts of getting back to Atooi, and came to the resolution of trying, whether we could not procure what we wanted at the other island, which was within our reach. With this view, I sent

Thursday 29.

the:

1778. January.

the Master in a boat, to sound the coast; to look out for a landing-place; and, if he should find one, to examine if fresh water could be conveniently got in its neighbourhood. To give him time to execute his commission, we followed, under an easy fail, with the ships. As soon as we were abreast, or to the Westward of the South Point of Onecheow, we found thirty, twenty-sive, and twenty fathoms water, over a bottom of coral sand, a mile from the shore.

At ten o'clock, the Master returned, and reported, that he had landed in one place, but could find no fresh water; and that there was anchorage all along the coast. Seeing a village a little farther to leeward; and some of the islanders, who had come off to the ships, informing us, that fresh water might be got there, I ran down, and came to an anchor before it, in twenty-six fathoms water, about three quarters of a mile from the shore. The South East point of the island bore South, 65° East, three miles distant; the other extreme of the island bore North by East, about two or three miles distant; a peaked hill, inland, North East, a quarter East; and another island, called Tahoora, which was discovered the preceding evening, bore South, 61° West, distant seven leagues.

Six or feven canoes had come off to us, before we anehored, bringing fome small pigs and potatoes, and a good many yams and mats. The people in them resembled those of Atooi; and seemed to be equally well acquainted with the use of iron, which they asked for also by the names of bamaite and toe; parting readily with all their commodities for pieces of this precious metal. Several more canoes soon reached the ships, after they had anchored; but the natives in these seemed to have no other object, than to pay 1778. January. crouching down upon the deck, and not quitting that humble pofture, till they were defired to get up. They had brought feveral females with them, who remained along fide in the canoes, behaving with far less modefly than their countrywomen of Atooi; and, at times, all joining in a song, not remarkable for its melody, though performed in very exact concert, by beating time upon their breafts with their hands. The men who had come on board did not stay long; and before they departed, some of them requested our permission to lay down, on the deck, locks of their hair.

These visiters furnished us with an opportunity of agitating again, this day, the curious inquiry, whether they were cannibals; and the subject did not take its rife from any questions of ours, but from a circumstance that seemed to remove all ambiguity. One of the islanders, who wanted to get in at the gun-room port, was refused; and, at the same time, asked, whether, if he should come in, we would kill and eat him? accompanying this question with figns fo expreffive, that there could be no doubt about his meaning. This gave a proper opening to retort the question as to this practice; and a person behind the other, in the canoe, who paid great attention to what was paffing, immediately anfwered, that if we were killed on shore, they would certainly eat us. He spoke with so little emotion, that it appeared plainly to be his meaning, that they would not deftroy us for that purpose; but that their eating us would be the confequence of our being at enmity with them. I have availed myself of Mr. Anderson's collections for the decision of this matter; and am forry to fay, that I cannot fee the least reason to hesitate in pronouncing it to be cer-

tain.

tain, that the horrid banquet of human flesh, is as much relished here, amidst plenty, as it is in New Zealand.

1778.

In the afternoon, I fent Lieutenant Gore, with three armed boats, to look for the most convenient landing-place; and, when on shore, to fearch for fresh water. evening he returned, having landed at the village above mentioned, and acquainted me, that he had been conducted to a well half a mile up the country; but, by his account, the quantity of water it contained was too inconfiderable for our purpose, and the road leading to it exceedingly bad.

On the 30th, I fent Mr. Gore ashore again, with a guard Friday 20. of mariners, and a party to trade with the natives for refreshments. I intended to have followed soon after, and went from the ship with that design. But the furf had increafed fo much, by this time, that I was fearful, if I got ashore, I should not be able to get off again. This really happened to our people who had landed with Mr. Gore, the communication between them and the ships, by our own boats, being foon flopped. In the evening, they made a fignal for the boats, which were fent accordingly; and, not long after, they returned with a few yams and some falt. A tolerable quantity of both had been procured in the course of the day; but the furf was fo great, that the greatest part of both these articles had been lost in conveying them to the boats. The officer and twenty men, deterred by the danger of coming off, were left ashore all night; and, by this unfortunate circumstance, the very thing happened, which, as I have already mentioned, I wished so heartily to prevent, and vainly imagined I had effectually guarded against. The violence of the furf, which our own boats could not act against, did not hinder the natives from coming off to

1778. January. the ships in their canoes. They brought refreshments with them, which were purchased, in exchange for nails, and pieces of iron hoops; and I distributed a good many pieces of ribbon, and some buttons, as bracelets, amongst the women in the canoes. One of the men had the figure of a lizard punctured upon his breast, and upon those of others were the figures of men badly imitated. These visiters informed us, that there was no Chief, or Hairee, of this island; but that it was subject to Teneooneoo, a Chief of Atooi; which island, they said, was not governed by a single Chief, but that there were many to whom they paid the honour of moe, or prostration; and, amongst others, they named Otaeaio and Terarotoa. Among other things, which these people now brought off, was a small drum, almost like those of Otaheite.

About ten or eleven o'clock at night, the wind veered to the South, and the sky seemed to forebode a storm. With such appearances, thinking that we were rather too near the shore, I ordered the anchors to be taken up, and, having carried the ships into forty-two fathoms, came to again in that safer station. The precaution, however, proved to be unnecessary; for the wind, soon after, veered to North North East, from which quarter it blew a fresh gale, with squalls, attended with very heavy showers of rain.

Laturday 31.

This weather continued all the next day; and the sea ran so high, that we had no manner of communication with our party on shore; and even the natives themselves durst not venture out to the ships in their canoes. In the evening, I sent the master in a boat up to the South East head, or point of the island, to try if he could land under it. He returned with a favourable report; but it was too late, now, to

fend

fend for our party till the next morning; and thus they had another night to improve their intercourse with the natives.

1778. January.

February. Sunday 1.

Encouraged by the master's report, I sent a boat to the South East point, as soon as day-light returned, with an order to Mr. Gore, that, if he could not embark his people from the fpot where they now were, to march them up to the point. As the boat could not get to the beach, one of the crew swam ashore, and carried the order. On the return of the boat, I went myfelf with the pinnace and launch up to the point, to bring the party on board; taking with me a ram-goat and two ewes, a boar and fow pig of the English breed; and the feeds of melons, pumpkins, and onions; being very defirous of benefiting these poor people, by furnishing them with some additional articles of food. I landed with the greatest ease, under the West side of the point, and found my party already there, with fome of the natives in company. To one of them, whom Mr. Gore had observed assuming some command over the rest, I gave the goats, pigs, and feeds. I should have left these well-intended presents at Atooi, had we not been so unexpectedly driven from it.

While the people were engaged in filling four water-cafks, from a fmall stream occasioned by the late rain, I walked a little way up the country, attended by the man above-mentioned, and followed by two others carrying the two pigs. As foon as we got upon a rifing ground, I flopped to look round me; and observed a woman, on the opposite side of the valley where I landed, calling to her countrymen who attended me. Upon this, the Chief began to mutter fomething which I fupposed was a prayer; and the two men, who carried the pigs, continued to walk round me all the time, making, at leaft, VOL. II.

Ff

a dozen

a dozen circuits before the other had finished his oraison. This ceremony being performed, we proceeded; and, prefently, met people coming from all parts, who, on being called to by my attendants, threw themselves prostrate on their faces, till I was out of fight. The ground, through which I passed, was in a state of nature, very stony, and the foil feemed poor. It was, however, covered with shrubs and plants, some of which perfumed the air, with a more delicious fragrancy than I had met with at any other of the islands visited by us in this ocean. Our people, who had been obliged to remain fo long on shore, gave me the same account of those parts of the island which they had traversed. They met with feveral falt ponds, some of which had a little water remaining, but others had none; and the falt that was left in them was fo thin, that no great quantity could have been procured. There was no appearance of any running ftream; and though they found some small wells, in which the fresh water was tolerably good, it seemed scarce. The habitations of the natives were thinly fcattered about: and it was supposed, that there could not be more than five hundred people upon the island, as the greatest part were feen at the marketing-place of our party, and few found about the houses by those who walked up the country. They had an opportunity of observing the method of living amongst the natives, and it appeared to be decent and cleanly. They did not, however, fee any instance of the men and women eating together; and the latter feemed generally affociated in companies by themselves. It was found, that they burnt here the oily nuts of the dooe dooe for lights in the night, as at Otaheite; and that they baked their hogs in ovens; but, contrary to the practice of the Society and Friendly Islands, split the carcases through their whole

1778.

whole length. They met with a politive proof of the existence of the taboo (or as they pronounce it the tafoo), for one woman fed another who was under that interdiction. They also obferved some other mysterious ceremonies; one of which was performed by a woman, who took a fmall pig, and threw it into the furf, till it was drowned, and then tied up a bundle of wood, which she also disposed of in the same manner. The fame woman, at another time, beat with a flick upon a man's shoulders, who sat down for that purpose. A particular veneration seemed to be paid here to owls, which they have very tame; and it was observed to be a pretty general practice, amongst them, to pull out one of their teeth \*; for which odd custom, when asked the reafon, the only answer that could be got was, that it was techa, which was also the reason assigned for another of their practices, the giving a lock of their hair.

After the water-casks had been filled and conveyed into the boat, and we had purchased from the natives a few roots, a little falt, and some falted fish, I returned on board with all the people, intending to visit the island the next day. But, about feven o'clock in the evening, the anchor of the Resolution started, and she drove off the bank. As we had a whole cable out, it was some time before the anchor was at the bows; and then we had the launch to hoift up along-fide, before we could make fail. By this unlucky accident, we found ourselves, at day-break next morning, three leagues to the leeward of our last station; Monday 2; and forefeeing that it would require more time to recover

<sup>\*</sup> It is very remarkable, that, in this custom, which one would think is so unnatural. as not to be adopted by two different tribes, originally unconnected, the people of this island, and Dampier's natives on the West side of New Holland, at such an immense distance, should be found to agree.

it than I chose to spend, I made the signal for the Discovery to weigh and join us. This was done about noon; and we immediately flood away to the Northward, in profecution of our voyage. Thus, after spending more time about these islands, than was necessary to have answered all our purposes, we were obliged to leave them before we had completed our water, and got from them fuch a quantity of refreshments as their inhabitants were both able and willing to have supplied us with. But, as it was, our ship procured from them provisions, sufficient for three weeks at least; and Captain Clerke, more fortunate than us, got, of their vegetable productions, a supply that lasted his people upward of two months. The observations I was enabled to make, combined with those of Mr. Anderson, who was a very useful affistant on all such occasions, will furnish materials for the next chapter.

\* in a contract the close to color of the miletare which colors are a second of the colors of the co

granding was the strong and under a sold of the data in which

## CHAP. XI.

The Situation of the Islands now discovered.—Their Names.

—Called the Sandwich Islands.—Atooi described.—The Soil.—Climate.—Vegetable Productions.—Birds.—Fish.

—Domestic Animals.—Persons of the Inhabitants.—Their Disposition.—Dress.—Ornaments.—Habitations.—Food.

—Cookery.—Amusements.—Manufactures.—Workingtools.—Knowledge of Iron accounted for.—Canoes.—Agriculture.—Account of one of their Chiefs.—Weapons.—Customs agreeing with those of Tongataboo and Otaheite.—Their Language the same.—Extent of this Nation throughout the Pacific Ocean.—Reslections on the useful Situation of the Sandwich Islands.

T is worthy of observation, that the islands in the Pacific Ocean, which our late voyages have added to the geography of the globe, have been generally found lying in groups or clusters; the single intermediate islands, as yet discovered, being few in proportion to the others; though, probably, there are many more of them still unknown, which serve as steps between the several clusters. Of what number this newly-discovered Archipelago consists, must be left for future investigation. We saw sive of them, whose names, as given to us by the natives, are Woahoo, Atooi, Oneeheow, Oreehoua, and Tahoora. The last is a small elevated island, lying four or sive leagues from the South East point of Oneeheow,

February.

heow, in the direction of South, 69° West. We were told, that it abounds with birds, which are its only inhabitants. We also got some information of the existence of a low uninhabited island in the neighbourhood, whose name is Tammata pappa. Besides these six, which we can distinguish by their names, it appeared, that the inhabitants of those with whom we had intercourse, were acquainted with some other islands both to the Eastward and Westward. I named the whole group the Sandwich Islands, in honour of the Earl of Sandwich. Those that I saw, are situated between the latitude of 21° 30′, and 22° 15′ North, and between the longitude of 199° 20′, and 201° 30′ East.

Of Woahoo, the most Easterly of these islands, seen by us, which lies in the latitude of 21° 36′, we could get no other intelligence, but that it is high land, and is inhabited.

We had opportunities of knowing some particulars about Oneeheow, which have been mentioned already. It lies seven leagues to the Westward of our anchoring-place at Atooi; and is not above fifteen leagues in circuit. Its chief vegetable produce is yams; if we may judge from what was brought to us by the natives. They have falt, which they call patai; and is produced in falt ponds. With it they cure both fish and pork; and some falt fish, which we got from them, kept very well, and were found to be very good. This island is mostly low land, except the part facing Atooi, which rifes directly from the sea to a good height; as does also the South East point of it, which terminates in a round hill. It was on the West side of this point where our ships anchored.

Of Oreehoua we know nothing more than that it is a small elevated island, lying close to the North side of Oneeheow.

Atooi,

Atooi, which is the largest, being the principal scene of our operations, I shall now proceed to lay before my readers what information I was able to collect about it, either from actual observation, while on shore, or from conversation with its inhabitants, who were perpetually on board the ships while we lay at anchor; and who, in general, could be tolerably well understood, by those of us who had acquired an acquaintance with the dialects of the South Pacific Islands. It is, however, to be regretted, that we should have been obliged, so soon, to leave a place, which, as far as our opportunities of knowing reached, seemed to be highly worthy of a more accurate examination.

Atooi, from what we faw of it, is, at least, ten leagues in length from East to West; from whence its circuit may nearly be gueffed, though it appears to be much broader at the East than at the West point, if we may judge from the double range of hills which appeared there. The road, or anchoring-place, which we occupied, is on the South West side of the island, about six miles from the West end, before a village which has the name of Wymoa. As far as we founded, we found, that the bank has a fine grey fand at the bottom, and is free from rocks; except a little to the Eastward of the village, where there spits out a shoal, on which are fome rocks and breakers; but they are not far from the shore. This road would be entirely sheltered from the trade wind, if the height of the land, over which it blows, did not alter its direction, and make it follow that of the coast; so that it blows at North East, on one side of the island, and at East South East, or South East, on the other, falling obliquely upon the shore. Thus the road, though fituated on the lee fide of the island, is a little exposed to the trade wind; but, notwithstanding this defect, is far from being

being a bad station, and much superior to those which necessity obliges ships daily to use, in regions where the winds are both more variable and more boisterous; as at Tenerisse, Madeira, the Azores, and elsewhere. The landing too is more easy than at most of those places; and, unless in very bad weather, always practicable. The water to be got in the neighbourhood is excellent, and easy to be conveyed to the boats. But no wood can be cut at any distance, convenient enough to bring it from, unless the natives could be prevailed upon to part with the sew etopa trees (for so they call the cordia sebastina), that grow about their villages, or a sort called dooe dooe, that grow farther up the country.

The land, as to its general appearance, does not, in the least, resemble any of the islands we have hitherto visited within the tropic, on the south side of the equator; if we except its hills near the centre, which are high, but slope gently to the sea, or lower lands. Though it be destitute of the delightful borders of Otaheite, and of the luxuriant plains of Tongataboo, covered with trees, which at once afford a friendly shelter from the scorching sun, and an enchanting prospect to the eye, and food for the natives, which may be truly said to drop from the trees into their mouths, without the laborious task of rearing; though, I say, Atooi be destitute of these advantages, its possessing a greater quantity of gently-rising land, renders it, in some measure, superior to the above favourite islands, as being more capable of improvement.

The height of the land within, the quantity of clouds which we faw, during the whole time we staid, hanging over it, and frequently on the other parts, seems to put it beyond all doubt, that there is a sufficient supply of water; and

that there are fome running streams which we did not see, especially in the deep valleys, at the entrance of which the villages commonly stand. From the wooded part to the sea, the ground is covered with an excellent fort of grass, about two feet high, which grows sometimes in tusts, and, though not very thick at the place where we were, seemed capable of being converted into plentiful crops of sine hay. But not even a shrub grows naturally on this extensive space.

In the break, or narrow valley, through which we had our road to the morai, the foil is of a brownish black colour, somewhat loose; but as we advanced upon the high ground, it changed to a reddish brown, more stiff and clayey, though, at this time, brittle from its dryness. It is most probably the same all over the cultivated parts; for what adhered to most of the potatoes, bought by us, which, no doubt, came from very different spots, was of this fort. Its quality, however, may be better understood from its products, than from its appearance. For the vale, or moist ground, produces taro, of a much larger size than any we had ever seen; and the higher ground furnishes sweet potatoes, that often weigh ten, and sometimes twelve or fourteen pounds; very few being under two or three.

The temperature of the climate may be easily guessed from the situation of the island. Were we to judge of it from our experience, it might be said to be very variable; for, according to the generally received opinion, it was now the season of the year, when the weather is supposed to be most settled, the sun being at his greatest annual distance. The heat was, at this time, very moderate; and sew of those inconveniences, which many tropical countries are subject to, either from heat or moisture, seem to be Vol. II.

G g expe-

experienced here, as the habitations of the natives are quite close; and they salt both fish and pork, which keep well, contrary to what has usually been observed to be the case, when this operation is attempted in hot countries. Neither did we find any dews of consequence, which may, in some measure, be accounted for, by the lower part of the country being destitute of trees.

The rock that forms the fides of the valley, and which feems to be the fame with that feen by us at different parts of the coaft, is a greyish black, ponderous stone; but honey-combed, with fome very minute shining particles, and some spots of a rufty colour interspersed. The last gives it often a reddish cast, when at a distance. It is of an immenfe depth, but feems divided into frata, though nothing is interposed. For the large pieces always broke off to a determinate thickness, without appearing to have adhered to those below them. Other stones are probably much more various, than in the Southern islands. For, during our short stay, besides the lapis lydius, which seems common all over the South Sea, we found a species of creamcoloured whetstone, sometimes variegated with blacker or whiter veins, as marble; or in pieces, as breccie; and common writing flate, as well as a coarfer fort; but we faw none of them in their natural state; and the natives brought some pieces of a coarse whitish pumice-stone. We got also a brown fort of bamatites, which, from being strongly attracted by the magnet, discovered the quantity of metal that it contained, and feems to belong to the fecond species of Cronfledt, though Linnæus has placed it amongst his intractabilia. But its variety could not be discovered; for what we faw of it, as well as the flates and whetstones, was cut artificially.

Besides

Besides the vegetable articles, bought by us as refreshments, amongst which were, at least, five or fix varieties of plantains, the island produces bread-fruit; though it feems to be fcarce, as we faw only one tree, which was large, and had fome fruit upon it. There are also a few cocoa-palms; yams, as we were told, for we faw none; the kappe of the Friendly Islands, or Virginian arum; the etopa tree, and sweet fmelling gardenia, or cape jasmine. We saw several trees of the dooe dooe, fo useful at Otaheite, as bearing the oily nuts, which are fluck upon a kind of skewer, and burnt as candles. Our people faw them used, in the same manner, at Oneeheow. We were not on shore at Atooi but in the day time, and then we faw the natives wearing these nuts, hung on strings, round the neck. There is a species of sida, or Indian mallow, fomewhat altered, by the climate, from what we faw at Christmas Island; the morinda citrifolia, which is called none; a species of convolvulus; the ava, or intoxicating pepper; and great numbers of gourds. These last grow to a very large fize, and are of a vast variety of shapes, which probably is effected by art. Upon the dry fand, about the village, grew a plant, that we had never feen in these seas, of the fize of a common thistle, and prickly, like that; but bearing a fine flower, almost resembling a white poppy. This, with another fmall one, were the only uncommon plants, which our fhort excursion gave us an opportunity of observing.

The scarlet birds, already described, which were brought for sale, were never met with alive; but we saw a single small one, about the size of a canary-bird, of a deep crimson colour; a large owl; two large brown hawks, or kites; and a wild duck. The natives mentioned the names of several other birds; amongst which we knew the otoo, or blueish heron;

and the torata, a fort of whimbrel, which are known by the fame names at Otaheite; and it is probable, that there are a great many forts, judging by the quantity of fine yellow, green, and very fmall, velvet-like, black feathers used upon the cloaks, and other ornaments, worn by the inhabitants.

Fish, and other marine productions were, to appearance; not various; as, besides the small mackerel, we only saw common mullets; a fort of a dead white, or chalky colour; a small, brownish rock-sish, spotted with blue; a turtle, which was penned up in a pond; and three or four sorts of sish salted. The few shell-sish, that we saw, were chiefly converted into ornaments, though they neither had beauty nor novelty to recommend them.

The hogs, dogs, and fowls, which were the only tame or domestic animals that we found here, were all of the same kind that we met with at the South Pacific islands. There were also small lizards; and some rats, resembling those seen at every island at which we had, as yet, touched.

The inhabitants are of a middling stature, sirmly made, with some exceptions, neither remarkable for a beautiful shape, nor for striking features, which rather express an openness and good-nature, than a keen, intelligent disposition. Their visage, especially amongst the women, is sometimes round; but others have it long; nor can we say, that they are distinguished, as a nation, by any general cast of countenance. Their colour is nearly of a nut brown; and it may be difficult to make a nearer comparison, if we take in all the different hues of that colour; but some individuals are darker. The women have been already mentioned, as being little more delicate than the men, in their formation;

and

and I may fay, that, with a very few exceptions, they have little claim to those peculiarities that distinguish the fex, in other countries. There is, indeed, a more remarkable equality in the fize, colour, and figure of both fexes, than in most places I have visited. However, upon the whole, they are far from being ugly, and appear to have few natural deformities of any kind. Their skin is not very soft, nor shining; perhaps for want of oiling, which is practifed at the Southern islands; but their eyes and teeth are, in general, very tolerable. The hair, for the greatest part, is ftraight, though, in some, frizzling; and though its natural colour be, commonly, black, it is stained, as at the Friendly and other islands. We faw but few instances of corpulence; and these oftener amongst the women than the men; but it was chiefly amongst the latter that personal defects were observed, though, if any of them can claim a share of beauty, it was most conspicuous amongst the young men.

They are vigorous, active, and most expert swimmers; leaving their canoes upon the most trisling occasion; diving under them; and swimming to others though at a great distance. It was very common to see women, with infants at the breast, when the furf was so high, that they could not land in the canoes, leap overboard, and without endangering their little ones, swim to the shore, through a sea that looked dreadful.

They feem to be bleft with a frank, cheerful disposition; and were I to draw any comparisons, should say, that they are equally free from the sickle levity which distinguishes the natives of Otaheite, and the sedate cast observable amongst many of those of Tongataboo. They seem to live very sociably in their intercourse with one another; and,

except

except the propenfity to thieving, which feems innate in most of the people we have visited in this ocean, they were exceedingly friendly to us. And it does their fenfibility no little credit, without flattering ourselves, that when they faw the various articles of our European manufacture, they could not help expressing their surprize, by a mixture of joy and concern, that feemed to apply the cafe, as a leffon of humility to themselves; and, on all occasions, they appeared deeply impreffed with a confcioufness of their own inferiority; a behaviour which equally exempts their national character from the preposterous pride of the more polished Japanese, and of the ruder Greenlander. It was a pleafure to observe with how much affection the women managed their infants, and how readily the men lent their affiftance to fuch a tender office; thus fufficiently diffinguishing themselves from those savages, who esteem a wife and child as things rather necessary, than defirable, or worthy of their notice.

From the numbers which we faw collected at every village, as we failed past, it may be supposed, that the inhabitants of this island are pretty numerous. Any computation, that we make, can be only conjectural. But, that some notion may be formed, which shall not greatly err on either side, I would suppose, that, including the straggling houses, there might be, upon the whole island, sixty such villages, as that before which we anchored; and that, allowing sive persons to each house, there would be, in every village, sive hundred; or thirty thousand upon the island. This number is, certainly, not exaggerated; for we had sometimes three thousand persons, at least, upon the beach; when it could not be supposed, that above a tenth part of the inhabitants were present.

The common drefs, both of the women and of the men, has been already described. The first have often much larger pieces of cloth wrapped round them, reaching from just below the breasts to the hams, or lower; and several were feen with pieces thrown loofely about the shoulders, which covered the greatest part of the body; but the children, when very young, are quite naked. They wear nothing upon the head; but the hair, in both fexes, is cut in different forms; and the general fashion, especially among the women, is, to have it long before, and short behind. The men often had it cut, or shaved, on each side, in such a manner, that the remaining part, in some measure, refembles the crest of their caps or helmets, formerly defcribed. Both fexes, however, feem very careless about their hair, and have nothing like combs to drefs it with. Inflances of wearing it, in a fingular manner, were fometimes met with among the men, who twift it into a number of feparate parcels, like the tails of a wig, each about the thickness of a finger; though the greatest part of these, which are so long that they reach far down the back, we observed, were artificially fixed upon the head, over their own hair\*.

It is remarkable, that, contrary to the general practice of the islands we had hitherto discovered in the Pacific Ocean, the people of the Sandwich Islands have not their ears perforated; nor have they the least idea of wearing ornaments in them. Both fexes, nevertheless, adorn themselves with necklaces made of bunches of small black cord, like our

<sup>\*</sup> The print of Horn Island, which we meet with in Mr. Dalrymple's account of Le Maire and Schouten's voyage, represents some of the natives of that island with such long tails, hanging from their heads, as are here described. See Dalrymple's Voyages to the South Pacific, Vol. ii. p. 58.

hat-string, often above a hundred-fold; exactly like those of Wateeoo; only, that, instead of the two little balls, on the middle before, they fix a small bit of wood, stone, or shell, about two inches long, with a broad hook, turning forward at its lower part, well polished. They have, likewife, necklaces of many strings of very small shells, or of the dried flowers of the Indian mallow. And, fometimes, a small human image of bone, about three inches long, neatly polished, is hung round the neck. The women also wear bracelets of a fingle shell, pieces of black wood, with bits of ivory interspersed, and well polished, fixed by a string drawn very closely through them; or others of hogs teeth, laid parallel to each other, with the concave part outward, and the points cut off, fastened together as the former; fome of which, made only of large boars' tulks, are very elegant\*. The men, fometimes, wear plumes of the tropic birds feathers, fluck in their heads; or those of cocks, fastened round neat polifhed flicks, two feet long, commonly decorated, at the lower part, with oora; and, for the fame purpose, the skin of a white dog's tail is sewed over a stick, with its tuft at the end. They also, frequently, wear on the head a kind of ornament, of a finger's thickness, or more, covered with red and yellow feathers, curioufly varied, and tied behind; and on the arm, above the elbow, a a kind of broad shell-work, grounded upon net-work.

The men are frequently punctured, though not in any particular part, as the Otaheiteans, and those of Tongataboo. Sometimes there are a few marks upon their hands, or arms, and near the groin; but frequently we could observe none at all; though a few individuals had more of this fort

of ornament, than we had usually seen at other places, and ingeniously executed in a great variety of lines and sigures, on the arms and fore-part of the body; on which latter, some of them had the sigure of the taame, or breast-plate, of Otaheite, though we did not meet with the thing itself amongst them. Contrary to the custom of the Society and Friendly Islands, they do not slit, or cut off, part of the prepuce; but have it, universally, drawn over the glans, and tied with a string, as practifed by some of the natives of New Zealand.

Though they feem to have adopted the mode of living in villages, there is no appearance of defence, or fortification, near any of them; and the houses are scattered about, without any order, either with respect to their distances from each other, or their polition in any particular direction. Neither is there any proportion as to their fize; fome being large and commodious, from forty to fifty feet long, and twenty or thirty broad, while others of them are mere hovels. Their figure is not unlike oblong corn, or hay-flacks; or, perhaps, a better idea may be conceived of them, if we fuppose the roof of a barn placed on the ground, in such a manner, as to form a high, acute ridge, with two very low fides, hardly difcernible at a distance. The gable, at each end, corresponding to the fides, makes these habitations perfeetly close all round; and they are well thatched with long grafs, which is laid on flender poles, disposed with fome regularity. The entrance is made indifferently in the end or fide, and is an oblong hole, fo low, that one must rather creep than walk in; and is often shut up by a board of planks, fastened together, which serves as a door, but having no hinges, must be removed occasionally. No light enters the house, but by this opening; and though fuch VOL. II. Hh close

close habitations may afford a comfortable retreat in bad weather, they feem but ill-adapted to the warmth of the climate. They are, however, kept remarkably clean; and their floors are covered with a large quantity of dried grass, over which they fpread mats to fit and fleep upon. At one end flands a kind of bench, about three feet high, on which their household utenfils are placed. The catalogue is not long. It confifts of gourd-shells, which they convert into vessels that ferve as bottles to hold water, and as baskets to contain their victuals, and other things, with covers of the same; and of a few wooden bowls and trenchers, of different fizes. Judging from what we faw growing, and from what was brought to market, there can be no doubt, that the greatest part of their vegetable food confifts of fweet potatoes, taro, and plantains; and that bread-fruit and yams are rather to be esteemed rarities. Of animal food, they can be in no want; as they have abundance of hogs, which run, without reftraint, about the houses; and if they eat dogs, which is not improbable, their flock of these seemed to be very considerable. The great number of fishing-hooks found amongst them, shewed, that they derive no inconsiderable supply of animal food from the fea. But it should feem, from their practice of falting fish, that the openness of their coast often interrupts the bufiness of catching them; as it may be naturally fupposed, that no set of people would ever think of preserving quantities of food artificially, if they could depend upon a daily, regular supply of it, in its fresh state. This fort of reasoning, however, will not account for their custom of falting their pork, as well as their fish, which are preserved in gourd-shells. The salt, of which they use a great quantity for this purpose, is of a red colour, not very coarse, and feems to be much the same with what our stragglers found

at Christmas Island. It has its colour, doubtless, from a mixture of the mud, at the bottom of the part where it is formed; for some of it, that had adhered in lumps, was of a fufficient whiteness and purity.

They bake their vegetable food with heated stones, as at the Southern Islands; and, from the vast quantity which we faw dreffed at one time, we fuspected, that the whole village, or, at least, a confiderable number of people, joined in the use of a common oven. We did not see them dress any animal food at this island; but Mr. Gore's party, as already mentioned, had an opportunity of fatisfying themfelves, that it was dreffed in Oneeheow in the fame fort of ovens; which leaves no doubt of this being also the practice in Atooi; especially as we met with no utenfil there, that could be applied to the purpose of stewing or boiling. The only artificial dish we met with, was a tare pudding; which, though a difagreeable mess from its sourness, was greedily devoured by the natives. They eat off a kind of wooden plates, or trenchers; and the women, as far as we could judge from one instance, if restrained from feeding at the fame dish with the men, as at Otaheite, are, at least, permitted to eat in the fame place near them.

Their amusements seem pretty various; for, during our short flay, several were discovered. The dances, at which they use the feathered cloaks and caps, were not seen; but from the motions which they made with their hands, on other occasions, when they fung, we could form some judgment that they are, in some degree at least, similar to those we had met with at the Southern Islands, though not executed fo skilfully. Neither had they, amongst them, either flutes or reeds; and the only two musical instruments

which we observed, were of an exceedingly rude kind. One of them does not produce a melody exceeding that of a child's rattle. It confifts of what may be called a conic cap inverted, but fcarcely hollowed at the base above a foot high, made of a coarse, sedge-like plant; the upper part of which, and the edges, are ornamented with beautiful red feathers; and to the point, or lower part, is fixed a gourdshell, larger than the fift. Into this is put something to rattle; which is done by holding the inftrument by the fmall part, and shaking, or rather moving it, from place to place brifkly, either to different fides, or backward and forward, just before the face, striking the breast with the other hand at the fame time\*. The other mufical instrument (if either of them deferve that name) was a hollow yessel of wood, like a platter, combined with the use of two sticks, on which one of our gentlemen faw a man performing. He held one of the flicks, about two feet long, as we do a fiddle, with one hand, and ftruck it with the other, which was fmaller, and resembled a drum-stick, in a quicker or flower measure; at the same time beating with his foot upon the hollow veffel, that lay inverted upon the ground, and thus producing a tune, that was by no means difagreeable. This music was accompanied by the vocal performance of fome women, whose fong had a pleasing and tender effect.

We observed great numbers of small polished rods, about four or five feet long, somewhat thicker than the rammer of a musquet, with a tust of long, white dog's hair fixed on the small end. These are, probably, used in their diversions. We saw a person take one of them in his hand, and,

<sup>\*</sup> See Plate, No LXVII.

holding it up, give a smart stroke, till he brought it into an horizontal position, striking with the soot, on the same side, upon the ground, and, with his other hand, beating his breast at the same time. They play at bowls, with pieces of the whetstone mentioned before, of about a pound weight, shaped somewhat like a small cheese, but rounded at the sides and edges, which are very nicely polished; and they have other bowls of the same fort, made of a heavy, reddish brown clay, neatly glazed over with a composition of the same colour, or of a coarse, dark grey slate. They also use, in the manner that we throw quoits, small, slat, rounded pieces of the writing slate, of the diameter of the bowls, but scarcely a quarter of an inch thick, also well polished. From these circumstances, one would be induced to think, that their games are rather trials of skill than of strength.

In every thing manufactured by these people, there appears to be an uncommon degree of neatness and ingenuity. Their cloth, which is the principal manufacture, is made from the morus papyrifera; and, doubtless, in the same manner as at Otaheite and Tongataboo; for we bought fome of the grooved flicks, with which it is beaten. Its texture, however, though thicker, is rather inferior to that of the cloth of either of the other places; but, in colouring or flaining it, the people of Atooi display a superiority of taste, by the endless variation of figures which they execute. One would fuppose, on seeing a number of their pieces, that they had borrowed their patterns from fome mercer's shop, in which the most elegant productions of China and Europe are collected; belides fome original patterns of their own. Their colours, indeed, except the red, are not very bright; but the regularity of the figures and stripes is truly suprizing; for, as faras we knew, they have nothing like stamps or prints, to make

make the impressions. In what manner they produce their colours, we had not opportunities of learning; but besides the party-coloured forts, they have some pieces of plain white cloth, and others of a single colour, particularly dark brown and light blue. In general, the pieces which they brought to us, were about two feet broad, and sour or sive yards long, being the form and quantity that they use for their common dress, or maro; and even these we sometimes found were composed of pieces sewed together; an art which we did not find to the Southward, but is strongly, though not very neatly, performed here. There is also a particular fort that is thin, much resembling oil-cloth; and which is actually either oiled or soaked in some kind of varnish, and seems to resist the action of water pretty well.

They fabricate a great many white mats, which are strong, with many red stripes, rhombuses, and other sigures interwoven on one side; and often pretty large. These, probably, make a part of their dress occasionally; for they put them on their backs when they offered them to sale. But they make others coarser, plain and strong, which they spread over their floors to sleep upon.

They stain their gourd-shells prettily with undulated lines, triangles, and other sigures of a black colour; instances of which we saw practised at New Zealand. And they seem to possess the art of varnishing; for some of these stained gourd-shells are covered with a kind of lacker; and on other occasions, they use a strong size, or gluey substance, to fasten their things together. Their wooden dishes and bowls, out of which they drink their ava, are of the etonatree, or cordia, as neat, as if made in our turning-lathe, and perhaps

perhaps better polished. And amongst their articles of handifcraft, may be reckoned fmall fquare fans of mat or wicker-work, with handles tapering from them of the fame, or of wood; which are neatly wrought with small cords of hair, and fibres of the cocoa-nut coir, intermixed. The great variety of fishing-hooks are ingeniously made; fome of bone, others of wood pointed with bone, and many of pearl shell. Of the last, some are like a fort that we faw at Tongataboo; and others fimply curved, as the common fort at Otaheite, as well as the wooden ones. The bones are mostly small, and composed of two pieces; and all the different forts have a barb, either on the infide, like ours, or on the outfide, opposite the same part; but others have both, the outer one being farthest from the point. Of this last fort, one was procured, nine inches long, of a fingle piece of bone, which, doubtless, belonged to some large fish. The elegant form and polish of this could not, certainly, be outdone by any European artist, even if he should add all his knowledge in defign, to the number and convenience of his tools. They polish their stones, by constant friction, with pumice-stone in water; and such of their working inflruments, or tools, as I faw, refembled those of the Southern Islands. Their hatchets, or rather adzes, were exactly of the fame pattern, and either made of the fame fort of blackish stone, or of a clay-coloured one. They have also little instruments made of a single shark's tooth, fome of which are fixed to the forepart of a dog's jawbone, and others to a thin wooden handle of the fame shape; and at the other end there is a bit of string fastened through a small perforation. These serve as knives occasionally, and are, perhaps, used in carving.

The only iron tools, or rather bits of iron, feen amongst them, and which they had before our arrival, were a piece of iron hoop, about two inches long, fitted into a wooden handle \*; and another edge-tool, which our people gueffed to be made of the point of a broad-fword. Their having the actual possession of these, and their so generally knowing the use of this metal, inclined some on board to think, that we had not been the first European visiters of these iflands. But, it feems to me, that the very great furprize expressed by them, on seeing our ships, and their total ignorance of the use of fire-arms, cannot be reconciled with fuch a notion. There are many ways, by which fuch people may get pieces of iron, or acquire the knowledge of the exiftence of fuch a metal, without having ever had an immediate connection with nations that use it. It can hardly be doubted, that it was unknown to all the inhabitants of this fea, before Magellan led the way into it; for no difcoverer, immediately after his yoyage, ever found any of this metal in their possession; though, in the course of our late voyages, it has been observed, that the use of it was known at several islands, to which no former European ships had ever, as far as we know, found their way. At all the places where Mendana touched, in his two voyages, it must have been feen and left; and this would extend the knowledge of it, no doubt, to all the various islands with which those, whom he had visited, had any immediate intercourse. It might even be carried farther; and where specimens of this favourite article could not be procured, descriptions might, in fome meafure, ferve to make it known, when afterward feen. The next voyage to the Southward of the line, in

which

<sup>\*</sup> Captain King purchased this, and has it now in his possession.

which any intercourse was had with the natives of this ocean, was that of Quiros, who landed at Sagittaria, the Island of Handsome People, and at Tierra del Espiritu Santo; at all which places, and at those with whom they had any communication, it must, of consequence, have been made known. To him fucceeded, in this navigation, Le Maire and Schouten, whose connections with the natives commenced much farther to the Eastward, and ended at Cocos and Horn Islands. It was not furprising, that, when I visited Tongataboo in 1773, I should find a bit of iron there, as we knew that 'Tafman had vifited it before me; but, let us suppose, that he had never discovered the Friendly Islands, our finding iron amongst them would have occafioned much speculation; though we have mentioned before \*, the method by which they had gained a renewal of their knowledge of this metal, which confirms my hypothefis. For Necootaboo taboo, or Boscawen's Island, where Captain Wallis's ships left it, and from whence Poulaho received it, lies some degrees to the North West of Tongataboo. It is well known, that Roggewein lost one of his thips on the Pernicious Islands; which, from their situation, are, probably, not unknown to, though not frequently vifited by, the inhabitants of Otaheite and the Society Islands. It is equally certain, that these last people had a knowledge of iron, and purchased it with the greatest avidity, when Captain Wallis discovered Otaheite; and this knowledge could only have been acquired, through the mediation of those neighbouring islands where it had been originally left. Indeed they acknowledge, that this was actually the case; and they have told us since, that they held it in such

\* See Vol. i. p. 370.

estimation, before Captain Wallis's arrival, that a Chief of Otaheite, who had got two nails into his possession, received no small emolument, by letting out the use of these to his neighbours, for the purpose of boring holes, when their own methods failed, or were thought too tedious\*. The men of the Society Islands, whom we found at Wateeoo, had been driven thither, long after the knowledge and use of iron had thus been introduced amongst their countrymen; and though, probably, they had no specimen of it with them, they would naturally, and with ease, communicate at that island their knowledge of this valuable material, by description. From the people of Wateeoo again, those of Hervey's Island might derive that desire to possess some of it, of which we had proofs during our short intercourse with them.

The confideration of these facts sufficiently explains how the knowledge of iron has been conveyed throughout this ocean, to islands which never have had an immediate intercourse with Europeans; and it may easily be conceived, that wherever the history of it only has been reported, or a very small quantity of it has been left, the greater eagerness will be shewn by the natives to get copious supplies of it. The application of these particulars, to the instance now under consideration, is obvious. The people of Atooi and Onee-heow, without having ever been visited by Europeans before us, might have received it from intermediate islands,

<sup>\*</sup> A similar instance of profitable revenue, drawn from the use of nails by the Chiefs of the Caroline Islands, is mentioned by father Cantova: "Si, par hazard, un vaisseau étranger laisse dans leurs isles quelques vieux morceaux de fer, ils appar-

<sup>&</sup>quot;tiennent de droit aux Tamoles, qui en font faire des outils, le mieux qu'il est posfible. Ces outils sont un fond dont le Tamole tire un revenu considerable, car il

<sup>44</sup> les donne à louage, & ce louage se paye assez chere," p. 314.

lying between them and the Ladrones, which have been frequented by the Spaniards, almost ever fince the date of Magellan's voyage. Or, if the distant Western situation of the Ladrones should render this folution less probable, is there not the extensive continent of America to windward, where the Spaniards have been fettled for more than two hundred years; during which long period of time, shipwrecks must have frequently happened on its coasts? It cannot be thought at all extraordinary, that part of fuch wrecks, containing iron, should, by the Easterly trade wind. be, from time to time, cast upon islands scattered about this vast ocean. The distance of Atooi from America, is no argument against this supposition. But even if it were, it would not destroy it. This ocean is traversed every year by Spanish ships; and it is obvious, that, besides the accident of lofing a maft, and its appendages, casks with iron hoops, and many other things containing iron, may be thrown, or may fall overboard, during fo long a paffage, and thus find their way to land. But these are not mere conjectures and possibilities; for one of my people actually did fee some wood in one of the houses at Wymoa, which he judged to be fir. It was worm-eaten, and the natives gave him to understand, that it had been driven ashore by the waves of the fea; and we had their own express testimony, that they had got the inconfiderable specimens of iron found amongst them, from some place to the Eastward.

From this digression (if it can be called so), I return to the observations made during our stay at Atooi; and some account must now be given of their canoes. These, in general, are about twenty-four feet long, and have the bottom, for the most part, formed of a single piece or log of wood, hollowed out to the thickness of an inch, or an inch and an

1778. Pebruary. half, and brought to a point at each end. The fides confift of three boards, each about an inch thick, and neatly fitted and lashed to the bottom part. The extremities, both at head and stern, are a little raised, and both are made sharp, fomewhat like a wedge; but they flatten more abruptly; fo that the two fide-boards join each other, fide by fide, for more than a foot. But Mr. Webber's drawing will explain their construction more accurately than my description in words. As they are not more than fifteen or eighteen inches broad, those that go fingle (for they sometimes join them as at the other islands), have out-riggers, which are shaped and fitted with more judgment than any I had before feen. They are rowed by paddles, fuch as we had generally met. with; and fome of them have a light triangular fail, like those of the Friendly Islands, extended to a mast and boom. The ropes used for their boats, and the smaller cords for their fishing-tackle, are strong and well made.

What we saw of their agriculture, furnished sufficient proofs that they are not novices in that art. The vale ground has already been mentioned as one continued plantation of taro, and a few other things, which have all the appearance of being well attended to. The potatoe fields, and spots of sugar-cane, or plantains, on the higher grounds, are planted with the same regularity; and always in some determinate sigure; generally as a square or oblong; but neither these, nor the others, are inclosed with any kind of sence, unless we reckon the ditches in the low grounds such; which, it is more probable, are intended to convey water to the taro. The great quantity and goodness of these articles may also, perhaps, be as much attributed to skilful culture, as to natural fertility of soil, which seems better adapted

adapted to them than to bread-fruit and cocoa-nut trees; the few which we faw of these latter not being in a thriving state, which will sufficiently account for the preference given to the culture of the other articles, though more labour be required to produce them. But notwithstanding this skill in agriculture, the general appearance of the island shewed, that it was capable of much more extensive improvement, and of maintaining, at least, three times the number of the inhabitants that are at present upon it; for the far greater part of it, that now lies quite waste, seemed to be as good a foil as those parts of it that are in cultivation. We must therefore conclude, that these people, from fome cause, which we were not long enough amongst them to be able to trace, do not increase in that proportion, which would make it necessary to avail themselves of the extent of their island, toward raising a greater quantity of its vegetable productions for their fubfiltence.

Though I did not fee a Chief of any note, there were, however, feveral, as the natives informed us, who refide upon Atooi, and to whom they proftrate themselves as a mark of fubmission; which seems equivalent to the moe, moea, paid to the Chiefs of the Friendly Islands, and is called here bamoea or moe. Whether they were, at first, afraid to shew themselves, or happened to be absent, I cannot say; but after I had left the island, one of these great men made his appearance, and paid a vifit to Captain Clerke on board the Discovery. He came off in a double canoe; and, like the king of the Friendly Islands, paid no regard to the small canoes that happened to lie in his way, but ran against, or over them, without endeavouring, in the least, to avoid them. And it was not possible for these poor people to avoid him, for they could not manage their canoes; it being a necessary mark

mark of their fubmission, that they should lie down till he had paffed. His attendants helped him into the ship, and placed him on the gang-way. Their care of him did not cease then; for they stood round him, holding each other by the hands; nor would they fuffer any one to come near him but Captain Clerke himself. He was a young man, clothed from head to foot; and accompanied by a young woman, supposed to be his wife. His name was faid to be Tamahano. Captain Clerke made him fome fuitable prefents; and received from him, in return, a large bowl, supported by two figures of men, the carving of which, both as to the defign and the execution, shewed some degree of skill. This bowl, as our people were told, used to be filled with the kava, or ava (as it is called at Otaheite). which liquor they prepare and drink here, as at the other islands in this ocean. Captain Clerke could not prevail upon this great man to go below, nor to move from the place where his attendants had first fixed him. After staying some time in the ship, he was carried again into his canoe, and returned to the island, receiving the same honours from all the natives, as when he came on board. The next day, feveral meffages were fent to Captain Clerke, inviting him to return the visit ashore, and acquainting him, that the Chief had prepared a large prefent on that occasion. But being anxious to get to fea, and join the Refolution, the Captain did not think it adviseable to accept of the invitation.

The very short and imperfect intercourse which we had with the natives, put it out of our power to form any accurate judgment of the mode of government established amongst them; but, from the general resemblance of customs, and particularly from what we observed of the honours paid to their Chiefs, it seems reasonable to believe,

that it is of the same nature with that which prevails throughout all the islands we had hitherto visited; and, probably, their wars amongst themselves are equally frequent. This, indeed, might be inferred from the number of weapons which we found them possessed of, and from the excellent order these were kept in. But we had direct proof of the fact from their own confession; and, as we understood, these wars are between the different districts of their own island, as well as between it and their neighbours of Onecheow and Orrehoua. We need scarcely assign any other cause besides this, to account for the appearance, already mentioned, of their population bearing no proportion to the extent of their ground capable of cultivation.

Besides their spears or lances, made of a fine chesnutcoloured wood, beautifully polished, some of which are barbed at one end, and flattened to a point at the other, they have a fort of weapon which we had never feen before, and not mentioned by any navigator, as used by the natives of the South Sea. It is fomewhat like a dagger; in general, about a foot and a half long, sharpened at one or both ends, and fecured to the hand by a ftring. Its use is to flab in close fight; and it feems well adapted to the purpose. Some of these may be called double daggers, having a handle in the middle, with which they are better enabled to firike different ways. They have also bows and arrows; but, both from their apparent fcarcity, and their flender make, it may almost be prefumed that they never use them in battle. The knife or faw, formerly mentioned, with which they diffect the dead bodies, may also be ranked amongst their weapons, as they both strike and cut with it, when closely engaged. It is a small flat wooden instrument, of an oblong shape, about a foot long, rounded at the

corners.

corners, with a handle, almost like one fort of the patoos of New Zealand; but its edges are entirely furrounded with fharks' teeth strongly fixed to it, and pointing outward; having commonly a hole in the handle, through which passes a long string, which is wrapped several times round the wrift. We also suspected that they use slings on some occasions; for we got some pieces of the hamatites, or bloodstone, artificially made of an oval shape, divided longitudinally, with a narrow groove in the middle of the convex part. To this the person, who had one of them, applied a cord of no great thickness, but would not part with it, though he had no objection to part with the stone, which must prove fatal when thrown with any force, as it weighed a pound. We likewise saw some oval pieces of whetstone well polished, but somewhat pointed toward each end, nearly refembling in shape fome stones which we had feen at New Caledonia in 1774, and used there in their slings.

What we could learn of their religious institutions, and the manner of disposing of their dead, which may, properly, be confidered as closely connected, has been already mentioned. And as nothing more strongly points out the affinity between the manners of these people and of the Friendly and Society Islands, I must just mention some other circumstances to place this in a strong point of view; and, at the same time, to shew how a few of the infinite modifications of which a few leading principles are capable, may distinguish any particular nation. The people of Tongataboo inter their dead in a very decent manner, and they also inter their human facrifices; but they do not offer, or expose any other animal, or even vegetable, to their Gods, as far as we know. Those of Otaheite do not inter their dead, but expose them to waste by time and putrefaction, though

though the bones are afterward buried; and, as this is the case, it is very remarkable, that they should inter the entire bodies of their human sacrifices. They also offer other animals, and vegetables, to their gods; but are, by no means, attentive to the state of the sacred places, where those solemn rites are performed; most of their Morais being in a ruinous condition, and bearing evident marks of neglect. The people of Atooi, again, inter both their common dead, and human sacrifices, as at Tongataboo; but they resemble those of Otaheite, in the slovenly state of their religious places, and in offering vegetables and animals to their gods.

The taboo also prevails in Atooi, in its full extent, and feemingly with much more rigour than even at Tongataboo. For the people here always asked, with great eagerness and figns of fear to offend, whether any particular thing, which they defired to fee, or we were unwilling to shew, was taboo, or, as they pronounced the word, tafoo? The maia, raä, or forbidden articles at the Society Islands, though, doubtless, the fame thing, did not feem to be fo firictly observed by them, except with respect to the dead, about whom we thought them more fuperflitious than any of the others were. But these are circumstances with which we are not, as yet, fufficiently acquainted, to be decifive about; and I shall only just observe, to shew the similitude in other matters, connected with religion, that the priests, or tabounas, here, are as numerous as at the other islands; if we may judge, from our being able, during our short stay, to distinguish several, saying their poore, or prayer.

But whatever resemblance we might discover, in the general manners of the people of Atooi, to those of Otaheite, these,

of course, were less striking than the coincidence of language. Indeed, the languages of both places may be faid to be almost, word for word, the same. It is true, that we fometimes remarked particular words to be pronounced exactly as we had found at New Zealand, and the Friendly Islands; but though all the four dialects are indifputably the fame, these people, in general, have neither the strong guttural pronunciation of the former, nor a less degree of it, which also distinguishes the latter; and they have not only adopted the foft mode of the Otaheiteans, in avoiding harsh founds, but the whole idiom of their language; using not only the fame affixes and fuffixes to their words, but the fame meafure and cadence in their fongs; though in a manner fomewhat less agreeable. There feems, indeed, at first hearing, fome disagreement, to the ear of a stranger; but it ought be confidered, that the people of Otaheite, from their frequent connections with the English, had learnt, in fome measure, to adapt themselves to our scanty knowledge of their language, by using not only the most common, but even corrupted expressions, in conversation with us; whereas, when they converfed among themselves, and used the feveral parts necessary to propriety of speech, they were fcarcely at all understood by those amongst us, who had made the greatest proficiency in their vocabulary. A catalogue of words was collected at Atooi, by Mr. Anderson, who loft no opportunity of making our voyage ufeful to those, who amuse themselves in tracing the migrations of the various tribes, or families, that have peopled the globe, by the most convincing of all arguments, that drawn from affinity of language.

How shall we account for this nation's having spread itfelf, in so many detached islands, so widely disjoined from

each other, in every quarter of the Pacific Ocean! We find it, from New Zealand, in the South, as far as the Sandwich Islands, to the North! And, in another direction, from Easter Island, to the Hebrides! That is, over an extent of fixty degrees of latitude, or twelve hundred leagues, North and South! And eighty-three degrees of longitude, or fixteen hundred and fixty leagues, East and West! How much farther, in either direction, its colonies reach, is not known; but what we know already, in consequence of this and our former voyage, warrants our pronouncing it to be, though perhaps not the most numerous, certainly, by far, the most extensive nation upon earth\*.

Had the Sandwich Islands been discovered at an early period, by the Spaniards, there is little doubt that they would have taken advantage of fo excellent a fituation, and have made use of Atooi, or some other of the islands, as a refreshing place to the ships, that fail annually from Acapulco for Manilla. They lie almost midway between the first place and Guam one of the Ladrones, which is at prefent their only port in traverling this vast ocean; and it would not have been a week's fail out of their common route, to have touched at them; which could have been done, without running the least hazard of losing the passage, as they are fufficiently within the verge of the Eafterly trade-wind. An acquaintance with the Sandwich Islands would have been equally favourable to our Buccaneers; who used sometimes to pass from the coast of America to the Ladrones, with a stock of food and water fcarcely fufficient to preferve life. Here they might always have found plenty, and have been within a month's fure fail of the very part of California, which the

<sup>\*</sup> See more about the great extent of the colonies of this nation, in the Introductory Preface.



Manilla ship is obliged to make, or else have returned to the coast of America, thoroughly resitted, after an absence of two months. How happy would Lord Anson have been, and what hardships would he have avoided, if he had known that there was a group of islands, half way between America and Tinian, where all his wants could have been essectually supplied; and in describing which, the elegant historian of that voyage, would have presented his reader with a more agreeable picture, than I have been able to draw in this chapter?

to pais from the coaffer Aine) of the Ladistate, with a thors

## CHAP. XIII.

Objervations made at the Sandwich Islands, on the Longitude, Variation of the Compass, and Tides.—Prosecution of the Voyage.—Remarks on the Mildness of the Weather, as far as the Latitude 44° North.—Paucity of Sea Birds, in the Northern Hemisphere.—Small Sea Animals described.—Arrival on the Coast of America.

—Appearance of the Country.—Unfavourable Winds, and boisterous Weather.—Remarks on Martin de Aguilar's River, and Juan de Fuca's pretended Strait.—An Inlet discovered, where the Ships anchor.—Behaviour of the Natives.

A FTER the Discovery had joined us, we stood away to the Northward, close hauled, with a gentle gale from the East; and nothing occurring, in this situation, worthy of a place in my narrative, the reader will permit me to insert here the nautical observations which I had opportunities of making, relative to the islands we had left; and which we had been fortunate enough to add to the geography of this part of the Pacific Ocean.

The longitude of the Sandwich Islands, was determined by feventy-two fets of lunar observations; some of which were made while we were at anchor, in the road of Wymoa; others, before we arrived, and after we left it, and reduced to it, by the watch, or time-keeper. By the

February. Monday 2.

mean

mean refult of these observations, the longitude of the road is — 200° 13′ 0″ East.

Time-keeper { Greenwich rate, 202° 0' 0''
Ulietea rate H 200° 21' 0''

The latitude of the road, by the mean of two meridian observations of the sun \ 21° 56' 15" North.

The observations for the variation of the compass, did not agree very well among themselves. It is true, they were not all made exactly in the same spot. The different situations, however, could make very little difference. But the whole will be best seen by casting an eye on the following table.

The tides, at the Sandwich Islands, are so inconsiderable, that, with the great surf which broke against the shore, it was hardly possible to tell, at any time, whether we had high or low water, or whether it ebbed or slowed. On the South side of Atooi, we generally found a current setting to the

the Westward, or North Westward. But when we were at anchor off Onceheow, the current fet nearly North West and South East, fix hours one way, and fix the other, and fo flrong as to make the ships tend, though the wind blew fresh. This was certainly a regular tide; and, as far as I could judge, the flood came from the North West.

1778.

I now return to the progress of our voyage. On the 7th, Saturday 7. being in the latitude of 29° North, and in the longitude of 200° East, the wind veered to South East. This enabled us to fleer North East and East; which course we continued till the 12th, when the wind had veered round by the South and Thursday 12. West, to North East and East North East. I then tacked, and flood to the Northward, our latitude being 30° North, and our longitude 206° 15' East. Notwithstanding our advanced latitude, and its being the winter feafon, we had only begun, for a few days past, to feel a sensation of cold in the mornings and evenings. This is a fign of the equal and lasting influence of the fun's heat, at all feafons, to 30° on each fide the line. The disproportion is known to become very great after that. This must be attributed, almost entirely, to the direction of the rays of the fun, independent of the bare distance, which is, by no means, equal to the effect.

On the 19th, being now in the latitude of 37° North, and Thursday 19. in the longitude of 206° East, the wind veered to South East; and I was enabled again to fleer to the East, inclining to the North. We had, on the 25th, reached the latitude of 42° 30', and the longitude of 210°; and then we began to meet with the rock-weed, mentioned by the writer of Lord Anfon's voyage, under the name of fea-leek, which the Manilla ships generally fall in with. Now and then, a piece of wood also appeared. But, if we had not known, that the continent

of North America was not far distant, we might, from the few signs of the vicinity of land hitherto met with, have concluded, that there was none within some thousand leagues of us. We had hardly seen a bird, or any other oceanic animal, since we left Sandwich Islands.

March. Sunday 1.

On the 1st of March, our latitude being now 44° 49' North, and our longitude 228° East, we had one calm day. This was fucceeded by a wind from the North, with which I flood to the East close hauled, in order to make the land. According to the charts, it ought not to have been far from us. It was remarkable, that we should still carry with us fuch moderate and mild weather, so far to the Northward, and so near the coast of an extensive continent, at this time of the year. The present season either must be uncommon for its mildness, or we can affign no reason, why Sir Francis Drake should have met with such severe cold, about this latitude, in the month of June\*. Viscaino, indeed, who was near the same place, in the depth of winter, says little of the cold, and speaks of a ridge of snowy mountains, somewhere on the coast, as a thing rather remarkable t. Our feeing fo few birds, in comparison of what we met with in the fame latitudes, to the South of the line, is another fingular circumstance, which must either proceed from a scarcity of the different forts, or from a deficiency of places to reft upon. From hence we may conclude, that beyond 40° in the Southern hemisphere, the species are much more numerous, and the isles where they inhabit also more plenti-

<sup>\*</sup> See the account of Sir Francis's voyage, in Campbell's edition of Harris, Vol. i. p. 18. and other Collections.

<sup>†</sup> See Torquemada's Narrative of Viscaino's Expedition, in 1602 and 1603, in the second volume of Vanegas's History of California, English translation, from p. 229. to p. 308.

fully scattered about, than any where between the coast of California and Japan, in or near that latitude.

1778. March.

During a calm, on the morning of the 2d, some parts of Monday 2. the fea feemed covered with a kind of flime; and fome fmall fea animals were fwimming about. The most conspicuous of which, were of the gelatinous, or medufa kind, almost globular; and another fort fmaller, that had a white, or fhining appearance, and were very numerous. Some of these last were taken up, and put into a glass cup, with some falt water, in which they appeared like fmall fcales, or bits of filver, when at rest, in a prone situation. When they began to fwim about, which they did, with equal eafe, upon their back, fides, or belly, they emitted the brightest colours of the most precious gems, according to their position with refpect to the light. Sometimes they appeared quite pellucid, at other times affuming various tints of blue, from a pale fapphirine, to a deep violet colour; which were frequently mixed with a ruby, or opaline redness; and glowed with a firength fufficient to illuminate the veffel and water. These colours appeared most vivid, when the glass was held to a strong light; and mostly vanished, on the fubfiding of the animals to the bottom, when they had a brownish cast. But, with candle light, the colour was, chiefly, a beautiful, pale green, tinged with a burnished gloss; and, in the dark, it had a faint appearance of glowing fire. They proved to be a new species of onifeus, and, from their properties, were, by Mr. Anderson (to whom we owe this account of them), called onifcus fulgens; being, probably, an animal which has a fhare in producing fome forts of that lucid appearance, often observed near ships at sea, in the night. On the fame day, two large birds fettled on the water, near the ship. One of these was the procellaria L 1 maxima

Vol. II.

1778 March. maxima (the quebrantabuessos), and the other, which was little more than half the fize, seemed to be of the albatross kind. The upper part of the wings, and tip of the tail, were black, with the rest white; the bill yellowish; upon the whole, not unlike the sea-gull, though larger.

Friday 6.

Saturday 7.

On the 6th, at noon, being in the latitude of 44° 10' North, and the longitude of 234 2° East, we saw two seals, and several whales; and at day-break, the next morning, the longlooked for coast of New Albion\* was seen, extending from North East to South East, distant ten or twelve leagues. At noon, our latitude was 44° 33' North, and our longitude 235° 20' East; and the land extended from North East half North, to South East by South, about eight leagues distant. In this fituation, we had feventy-three fathoms water, over a muddy bottom, and about a league farther off found ninety fathoms. The land appeared to be of a moderate height, diverfified with hills and vallies, and, almost every where, covered with wood. There was, however, no very firiking object on any part of it, except one hill, whose elevated fummit was flat. This bore East from us, at noon. At the Northern extreme, the land formed a point, which I called Cape Foulweather, from the very bad weather that we, foon after, met with. I judge it to lie in the latitude of 44° 55' North, and in the longitude of 235° 54' East.

Sunday 8.

We had variable light airs and calms, till eight o'clock in the evening, when a breeze fprung up at South West. With it, I stood to the North West, under an easy fail, waiting for day-light to range along the coast. But at four, next morning, the wind shifted to North West, and blew in squalls, with rain. Our course was North East, till near ten o'clock,


when,

<sup>\*</sup> This part of the West side of North America, was so named by Sir Francis Drake.

## Views on the West Coast of AMERICA.

View when Mount Edgcumbe bore N. W. b N. 8 lear dist. View when Table Hill bore E. b. N. & N. View of Mount Edgeumbe when the Cape bears N. 1/2 W. 4 lea! dis. View of the Entrance of NOOTKA Sound, when the N-point of the Entrance Fore E. dis. 4 Miles. View of Kaye's Island the S. End bearing W. S.W. 8 or 9 leas View when Mount StElias bore N. W. b W. 20 lea! View of Kaye's Island, bearing from S.W.b W.to N. W. & W. distant from the nearest part 3'2 lea! View of Kaye's Island when the S. End bore N. 2 miles dis. View of the Land in PRINCE WILLIAM'S Sound, taken from the first Anchoring to the Northward of Cape Hinchingbrook.

B. a in the three last Views, is the fame Land.



1778.

when, finding that I could make no progress on this tack, and feeing nothing like a harbour, I tacked, and flood off South West. At this time, Cape Foulweather bore North East by North, about eight leagues distant. Toward noon, the wind veered more to the Westward, and the weather became fair and clear; fo that we were enabled to make lunar observations. Having reduced all those that we had made fince the 19th of last month to the present ones, by the time-keeper, amounting, in the whole, to feventy-two fets; their mean refult determined the longitude to be 235° 15' 26" East, which was 14' 11" less than what the time-keeper gave. This longitude is made use of for settling that of the coast; and I have not a doubt of its being within a very few miles of the truth.

Our difficulties now began to increase. In the evening, the wind came to the North West, blowing in squalls with hail and fleet; and the weather being thick and hazy, I flood out to fea till near noon the next day, when I tacked and Monday co flood in again for the land, which made its appearance at two in the afternoon, bearing East North East. The wind and weather continued the same; but, in the evening, the former veered more to the West, and the latter grew worse; which made it necessary to tack and stand off till four the next morning, when I ventured to fland in again.

At four in the afternoon, we faw the land, which, at fix, Tuefday 10. extended from North East half East, to South East by South, about eight leagues dislant. In this situation, we tacked and founded; but a line of a hundred and fixty fathoms did not reach the ground. I flood off till midnight, then flood in Wednes. 11. again; and, at half past fix, we were within three leagues of the land, which extended from North by East, half East,

1778. March. to South, half East; each extreme about seven leagues distant. Seeing no signs of a harbour, and the weather being still unsettled, I tacked and stretched off South West, having then sifty-sive fathoms water over a muddy bottom.

That part of the land, which we were fo near when we tacked, is of a moderate height, though, in some places, it rifes higher within. It was diverlified with a great many rifing grounds and fmall hills; many of which were entirely covered with tall, straight trees; and others, which were lower, and grew in fpots like coppices; but the interspaces, and fides of many of the rifing grounds, were clear. whole, though it might make an agreeable fummer profpect, had now an uncomfortable appearance; as the bare grounds toward the coast were all covered with snow, which feemed to be of a confiderable depth between the little hills and rifing grounds; and, in feveral places toward the fea, might eafily have been mistaken, at a distance, for white cliffs. The fnow on the rifing grounds was thinner spread; and farther inland, there was no appearance of any; from whence we might, perhaps, conclude, that what we faw toward the fea, had fallen during the night; which was colder than any we had experienced fince our arrival on the coaft; and we had fometimes a kind of fleet. The coaft feemed every where almost straight, without any opening or inlet; and it appeared to terminate in a kind of white fandy beach; though fome on board thought that appearance was owing to the fnow. Each extreme of the land that was now before us, feemed to shoot out into a point. The Northern one was the fame which we had first feen on the 7th; and, on that account, I called it Cape Perpetua. It lies in the latitude of 44° 6' North, and in the longitude of 235° 52' East. The Southern extreme before us, I named

Cape Gregory \*. Its latitude is 43° 30', and its longitude 235° 57' East. It is a remarkable point; the land of it rising almost directly from the sea, to a tolerable height, while that on each side of it is low.

March.

I continued flanding off till one in the afternoon. Then I tacked, and flood in, hoping to have the wind off from the land in the night. But in this I was mistaken; for at five o'clock it began to veer to the West and South West: which obliged me, once more, to fland out to fea. At this time, Cape Perpetua bore North East by North; and the farthest land we could see to the South of Cape Gregory, bore South by East, perhaps ten or twelve leagues distant. If I am right in this estimation, its latitude will be 43° 10', and its longitude 235° 55' East, which is nearly the situation of Cape Blanco, discovered or seen by Martin d'Aguilar, on the 19th of January, 1603. It is worth observing, that, in the very latitude where we now were, geographers have been pleased to place a large entrance or strait, the discovery of which they take upon them to ascribe to the same navigator; whereas nothing more is mentioned in the account of his voyage, than his having feen, in this fituation, a large river, which he would have entered, but was prevented by the currents †.

The wind, as I have observed, had veered to South West in the evening; but it was very unsettled, and blew in squalls with snow showers. In one of these, at midnight, it shifted at once to West North West, and soon increased to a very hard gale, with heavy squalls, attended with sleet or snow. There was no choice now; and we were obliged:

<sup>\*</sup> In our calendar, the 7th of March is distinguished by the name of Perpetua M, and the 12th by that of Gregory B.

<sup>†</sup> See the History of California. Eng. trans. Vol. ii. p. 292.

1778. March.

Friday 13.

to firetch to the Southward, in order to get clear of the coaft. This was done under courses, and two close-reefed topfails; being rather more fail than the ships could fafely bear; but it was necessary to carry it to avoid the more prefling danger of being forced on shore. This gale continued till eight o'clock in the morning of the 13th; when it abated, and I flood in again for the land. We had been forced a confiderable way backward; for at the time of our tacking, we were in the latitude of 42° 45', and in the longitude of 233° 30'.

The wind continued at West, and North West; storms, moderate weather, and calms, fucceeding each other by Saturday 21. turns, till the morning of the 21st; when, after a few hours calm, a breeze fprung up at South West. This bringing with it fair weather, I fleered North Eafterly, in order to fall in with the land, beyond that part of it where we had already fo unprofitably been toffed about for the last fortnight. In the evening, the wind veered to the Westward; and, at eight o'clock, the next morning, we faw the land, extending from North East to East, nine leagues distant. At this time we were in the latitude of 47° 5' North, and in the longitude of 235° 10' East.

Sunday 22.

I continued to fland to the North with a fine breeze at West, and West North West, till near seven o'clock in the evening, when I tacked to wait for day-light. At this time, we were in forty-eight fathoms water, and about four leagues from the land, which extended from North to South East half East, and a small round hill, which had the appearance of being an island, bore North three quarters East, distant fix or seven leagues, as I guessed; it appears to be of a tolerable height, and was but just to be seen from the

deck.

1778.

deck. Between this island or rock, and the Northern extreme of the land, there appeared to be a small opening, which flattered us with the hopes of finding an harbour. These hopes lessened as we drew nearer; and, at last, we had some reason to think, that the opening was closed by low land. On this account I called the point of land to the North of it Cape Flattery. It lies in the latitude of 48° 15' North, and in the longitude of 235° 3' East. There is a round hill of a moderate height over it; and all the land upon this part of the coast is of a moderate and pretty equal height, well covered with wood, and had a very pleafant and fertile appearance. It is in this very latitude where we now were, that geographers have placed the pretended ftrait of Juan de Fuca. But we faw nothing like it; nor is there the least probability that ever any fuch thing exifted \*.

I flood off to the Southward till midnight, when I tacked, and steered to the North West, with a gentle breeze at South West, intending to stand in for the land as soon as day-light should appear. But, by that time, we were re- Monday 224 duced to two courses and close-reefed top-fails, having a very hard gale, with rain, right on shore; so that, instead of running in for the land, I was glad to get an offing, or to keep that which we had already got. The South West wind was, however, but of fhort continuance; for, in the evening, it veered again to the West. Thus had we perpetually ftrong West and North West winds to encounter. Sometimes, in an evening, the wind would become moderate, and veer to the Southward; but this was always a fure prelude to a

\* See Michael Locke's apocryphal account of Juan de Fuca, and his pretended farait, in Purchas, Vol. iii. p. 849-852. and many later Collections.

florm,

1778. March. florm, which blew the hardest at South South East, and was attended with rain and sleet. It seldom lasted above four or six hours, before it was succeeded by another gale from the North West, which, generally, brought with it fair weather. It was, by the means of these Southerly blasts, that we were enabled to get to the North West at all.

Sunday 29.

At length, at nine o'clock in the morning of the 29th, as we were flanding to the North East, we again faw the land, which, at noon, extended from North West by West, to East South East, the nearest part about fix leagues distant. Our latitude was now 49° 29' North, and our longitude 232° 29' East. The appearance of the country differed much from that of the parts which we had before feen; being full of high mountains, whose fummits were covered with snow. But the valleys between them, and the grounds on the fea. coaft, high as well as low, were covered to a confiderable breadth with high, flraight trees, that formed a beautiful prospect, as of one vast forest. The South East extreme of the land formed a low point, off which are many breakers, occasioned by funken rocks. On this account it was called Point Breakers. It lies in the latitude of 49° 15' North, and in the longitude of 233° 20' East; and the other extreme, in about the latitude of 50°, and the longitude of 232°. I named this last Woody Point. It projects pretty much out to the South West, and is high land. Between these two points. the shore forms a large bay, which I called Hope Bay; hoping, from the appearance of the land, to find in it a good harbour. The event proved, that we were not miftaken.

As we drew nearer the coast, we perceived the appearance of two inlets; one in the North West, and the other in

1778. March.

the North East corner of the bay. As I could not fetch the former, I bore up for the latter; and passed some breakers, or funken rocks, that lay a league or more from the shore. We had nineteen and twenty fathoms water half a league without them; but as foon as we had paffed them, the depth increased to thiry, forty, and fifty fathoms, with a fandy bottom; and farther in we found no ground with the greatest length of line. Notwithstanding appearances. we were not yet fure that there were any inlets; but, as we were in a deep bay, I had refolved to anchor, with a view to endeavour to get some water, of which, by this time, we were in great want. At length, as we advanced, the existence of the inlet was no longer doubtful. At five o'clock we reached the West point of it, where we were becalmed for fome time. While in this fituation, I ordered all the boats to be hoisted out to tow the ships in. But this was hardly done, before a fresh breeze sprung up again at North West, with which we were enabled to stretch up into an arm of the inlet, that was observed by us to run in to the North East. There we were again becalmed, and obliged to anchor in eighty-five fathoms water, and fo near the shore as to reach it with a hawfer. The wind failed the Discovery before the got within the arm, where the anchored, and found only feventy fathoms.

We no fooner drew near the inlet than we found the coast to be inhabited; and at the place where we were first becalmed, three canoes came off to the ship. In one of these were two men, in another fix, and in the third ten. Having come pretty near us, a person in one of the two last stood up, and made a long harangue, inviting us to land, as we gueffed, by his gestures. At the same time, he VOL. II. Mm kept

1778. March.

kept strewing handfuls of feathers toward us\*; and some of his companions threw handfuls of a red duft or powder in the fame manner. The person who played the orator, wore the skin of some animal, and held, in each hand, fomething which rattled as he kept shaking it. After tiring himself with his repeated exhortations, of which we did not understand a word, he was quiet; and then others took it, by turns, to fay fomething, though they acted their part neither fo long, nor with fo much vehemence as the other. We observed that two or three had their hair quite strewed over with fmall white feathers; and others had large ones fluck into different parts of the head. After the tumultuous noise had ceased, they lay at a little distance from the fhip, and converfed with each other in a very eafy manner; nor did they feem to shew the least surprize or distrust. Some of them, now and then, got up, and faid fomething after the manner of their first harangues; and one fung a very agreeable air, with a degree of foftness and melody which we could not have expected; the word baela, being often repeated as the burden of the fong. The breeze which foon after fprung up, bringing us nearer to the shore, the canoes began to come off in greater numbers; and we had, at one time, thirty-two of them near the ship, carrying from three to feven or eight persons each, both men and women. Several of these stood up in their canoes haranguing, and making gestures after the manner of our first visiters. One canoe was remarkable for a fingular head, which had a bird's eye and bill, of an enormous fize, painted on it; and a person who was in it, who seemed to be a Chief, was no

<sup>\*</sup> The natives of this coast, twelve degrees farther South, also brought feathers as presents to Sir Francis Drake on his arrival. See an account of his voyage in Campbell's edit. of Harris, Vol. i. p. 18.

less remarkable for his uncommon appearance; having many feathers hanging from his head, and being painted in an extraordinary manner\*. He held in his hand a carved bird of wood, as large as a pigeon, with which he rattled as the person first-mentioned had done; and was no less vociferous in his harangue, which was attended with some expressive gestures.

Though our visiters behaved very peaceably, and could not be suspected of any hostile intention, we could not prevail upon any of them to come on board. They shewed great readiness, however, to part with any thing they had, and took from us whatever we offered them in exchange; but were more desirous of iron, than of any other of our articles of commerce; appearing to be perfectly acquainted with the use of that metal. Many of the canoes followed us to our anchoring-place; and a group of about ten or a dozen of them remained along-side the Resolution most part of the night.

These circumstances gave us a reasonable ground of hope, that we should find this a comfortable station to supply all our wants, and to make us forget the hardships and delays experienced during a constant succession of adverse winds, and boisterous weather, almost ever since our arrival upon the coast of America.

<sup>\*</sup> Viscaino met with natives on the coast of California, while he was in the harbour of San Diego, who were painted or besineared with black and white, and had their beads loaded with feathers. History of California, Vol. ii. p. 272.

March.

Icis armarkable for his uncommon accraracy; having many regimers hanging from this had rend but a painted in an entroprimary manner. Makelet is his lightly a corved bird of wood, as large as a pigeon, with which he sauled as the process in the accurational had done, and was no low vocitarous in his harangue, which was anended with franchischers achives.

Though our villers believed any peaceably, and could be a present which who is any of them to come our bound. If hav shewed will what any of them to come our bound. If hav shewed go them to come our bound. If hav shewed go there exists a particle of them as able to define a contract of the present of the present of the contract of the present of the contract of the present of the present of the contract of the present of the contract of the present of

Attele circumflances gave its a teatimable ground of acputy all the flooring pairs of teating and the flooring of the flooring and action of the flooring a conflant freething of all c) (c winds, and for the feething a conflant freething of all c) (c winds, and for the fertile flooring a conflant flooring and an entity of the flooring and an entity of the flooring and a flooring

<sup>2</sup> Viscoino inet with nutires on the cash of Cashtonia, while he was in the horbour of San Divers vide uses painted or hydrogened mits black and white, and had their leads to white white white each rest. Higher of Casiferna, Vol. ii. p. 272.

and the state of the property of the state o

The contract contract of the c

# VOYAGE

TOTHE

# PACIFIC OCEAN.

#### BOOK IV. on bas at won

Transactions amongst the Natives of North America; Discoveries along that Coast and the Eastern Extremity of Asia, Northward to Icy Cape; and Return Southward to the Sandwich Islands.

### CHAP. I.

The Ships enter the Sound, and moor in a Harbour.—Intercourse with the Natives.—Articles brought to barter.

—The strong committed.—The Observatories erected, and Carpenters set to work.—Jealousy of the Inhabitants of the Sound to prevent other Tribes having Intercourse with the Ships.—Stormy and rainy Weather.—Progress round the Sound.—Behaviour of the Natives at their Villages.—Their Manner of drying Fish, &c.—Remarkable Visit from Strangers, and introductory Ceremonies.—A second Visit to one of the Villages.—Leave to cut Grass, purchased.—The Ships sail.—Presents given and received at parting.

HE ships having happily found so excellent shelter in an inlet, the coasts of which appeared to be inhabited by a race of people, whose inossensive behaviour promised a friendly intercourse, the next morn- Monday 30.

ing.

1778. March. ing, after coming to anchor, I loft no time in endeavouring to find a commodious harbour where we might flation ourfelves during our continuance in the Sound. Accordingly, I fent three armed boats, under the command of Mr. King, upon this fervice; and foon after, I went myfelf, in a fmall boat, on the fame fearch. I had very little trouble in finding what we wanted. On the North West of the arm we were now in, and not far from the ships, I met with a convenient foug cove well fuited to our purpose. Mr. King was equally fuccefsful; for he returned about noon, with an account of a still better harbour, which he had feen and examined, lying on the North West side of the land. But as it would have required more time to carry the flips thither, than to the cove where I had been, which was immediately within our reach; this reason operated to determine my choice in favour of the latter fituation. But being apprehensive, that we should not be able to transport our ships to it, and to moor them properly, before night came on, I thought it best to remain where we were till next morning; and, that no time might be loft, I employed the remainder of the day to some useful purposes, ordering the fails to be unbent, the top-masts to be struck, and the foremast of the Resolution to be unrigged, in order to fix a new bib, one of the old ones being decayed.

A great many canoes, filled with the natives, were about the ships all day; and a trade commenced betwixt us and them, which was carried on with the strictest honesty on both sides. The articles which they offered to sale were skins of various animals, such as bears, wolves, foxes, deer, rackoons, polecats, martins; and, in particular, of the sea otters, which are found at the islands East of Kamt-schatka. Besides the skins in their native shape, they also brought garments made of them, and another fort of cloth-

ing made of the bark of a tree, or some plant like hemp; weapons, fuch as bows, arrows, and spears; fish-hooks, and instruments of various kinds; wooden vizors of many different monstrous figures; a fort of woollen stuff, or blanketing; bags filled with red ochre; pieces of carved work; beads; and feveral other little ornaments of thin brass and iron, shaped like a horse-shoe, which they hang at their noses; and several chisfels, or pieces of iron, fixed to handles. From their possessing which metals, we could infer that they had either been vifited before by fome civilized nation, or had connections with tribes on their continent, who had communication with them. But the most extraordinary of all the articles which they brought to the ships for fale, were human skulls, and hands not yet quite stripped of the slesh, which they made our people plainly understand they had eaten; and, indeed, some of them had evident marks that they had been upon the fire. We had but too much reason to suspect, from this circumstance, that the horrid practice of feeding on their enemies is as prevalent here, as we had found it to be at New Zealand and other South Sea islands. For the various articles which they brought, they took in exchange knives, chiffels, pieces of iron and tin, nails, looking-glaffes, buttons, or any kind of metal. Glafs beads they were not fond of; and cloth of every fort they rejected.

We employed the next day in hauling our ships into the Tuesday 32. cove, where they were moored head and stern, fastening our hawsers to the trees on shore. On heaving up the anchor of the Refolution, we found, notwithstanding the great depth of water in which it was let go, that there were rocks at the bottom. These had done some considerable damage to the cable; and the hawfers that were carried out, to

warp

March.

warp the ship into the cove, also got foul of rocks; from which it appeared that the whole bottom was strewed with them. The ship being again very leaky in her upper works, I ordered the carpenters to go to work to caulk her, and to repair such other defects as, on examination, we might discover.

The fame of our arrival brought a great concourse of the natives to our ships in the course of this day. We counted above a hundred canoes at one time, which might be fupposed to contain, at an average, five persons each; for few of them had less than three on board; great numbers had feven, eight, or nine; and one was manned with no less than seventeen. Amongst these visiters, many now favoured us with their company for the first time, which we could guess, from their approaching the ships with their orations and other ceremonies. If they had any distrust or fear of us at first, they now appeared to have laid it aside; for they came on board the ships, and mixed with our people with the greatest freedom. We foon discovered, by this nearer intercourse, that they were as light-fingered as any of our friends in the islands we had visited in the course of the voyage. And they were far more dangerous thieves; for, possessing sharp iron instruments, they could cut a hook from a tackle, or any other piece of iron from a rope, the inflant that our backs were turned. A large hook, weighing between twenty and thirty pounds, feveral fmaller ones, and other articles of iron, were loft in this manner. And, as to our boats, they stripped them of every bit of iron that was worth carrying away, though we had always men left in them as a guard. They were dextrous enough in effecting their purposes; for one fellow would contrive to amuse the boat-keeper, at one end of a boat, while another was pulling out the iron work at the other. If we missed a thing immediately after it had been stolen, we found little difficulty in detecting the thief, as they were ready enough to impeach one another. But the guilty perfon generally relinquished his prize with reluctance; and sometimes we found it necessary to have recourse to force.

1778. March.

The ships being securely moored, we began our other necessary business the next day. The observatories were carried ashore, and placed upon an elevated rock on one side of the cove, close to the Resolution. A party of men, with an officer, was sent to cut wood, and to clear a place for the conveniency of watering. Others were employed to brew spruce-beer, as pine trees abounded here. The forge was also set up, to make the iron-work wanting for the repairs of the fore-mast. For, besides one of the bibs being defective, the larboard trestle-tree, and one of the cross-trees were sprung.

April. Wednes, 1.

A confiderable number of the natives vifited us daily: and, every now and then, we faw new faces. On their first coming, they generally went through a fingular mode of introducing themselves. They would paddle, with all their strength, quite round both ships, a Chief, or other principal person in the canoe, standing up with a spear, or some other weapon, in his hand, and fpeaking, or rather hollowing, all the time. Sometimes the orator of the canoe would have his face covered with a mask, representing either a human vifage, or that of fome animal; and, inflead of a weapon, would hold a rattle in his hand, as before defcribed. After making this circuit round the ships, they would come along-fide, and begin to trade without further ceremony. Very often, indeed, they would first give us a VOL. II. Nn fong,

fong, in which all in the canoe joined, with a very pleafing harmony.

Saturday 4.

During these visits, they gave us no other trouble, than to guard against their thievish tricks. But, in the morning of the 4th, we had a ferious alarm. Our party on fhore, who were employed in cutting wood, and filling water, observed, that the natives all around them were arming themselves in the best manner they could; those, who were not possessed of proper weapons, preparing slicks, and collecting stones. On hearing this, I thought it prudent to arm also; but, being determined to act upon the defenfive, I ordered all our workmen to retreat to the rock, upon which we had placed our observatories; leaving the natives in quiet possession of the ground where they had assembled. which was within a stone's throw of the Resolution's stern. Our fears were ill-grounded: these hostile preparations were not directed against us, but against a body of their own countrymen, who were coming to fight them; and our friends of the Sound, on observing our apprehensions, used their best endeavours to convince us that this was the case, We could fee, that they had people looking out, on each point of the cove, and canoes frequently passed between them and the main body affembled near the ships. At length, the adverse party, in about a dozen large canoes, appeared off the South point of the cove, where they flopped, and lay drawn up in line of battle, a negociation having commenced. Some people in canoes, in conducting the treaty, paffed between the two parties, and there was some fpeaking on both fides. At length, the difference, whatever it was, feemed to be compromised; but the strangers were not allowed to come along-fide the fhips, nor to have any trade or intercourse with us. Probably we were the cause

cause of the quarrel; the strangers, perhaps, being desirous to share in the advantages of a trade with us; and our first friends, the inhabitants of the Sound, being determined to engrofs us entirely to themselves. We had proofs of this on feveral other occasions; nay, it appeared, that even those who lived in the Sound were not united in the same cause; for the weaker were frequently obliged to give way to the stronger party, and plundered of every thing, without attempting to make the least refistance.

We refumed our work in the afternoon, and, the next sunday 5. day, rigged the fore-maft; the head of which being rather too small for the cap, the carpenter went to work, to fix a piece on one fide, to fill up the vacant space. In cutting into the mast-head for this purpose, and examining the state of it, both cheeks were found to be fo rotten, that there was no poffibility of repairing them; and it became necessary to get the mast out, and to fix new ones upon it. It was evident, that one of the cheeks had been defective at the first, and that the unfound part had been cut out, and a piece put in; which had not only weakened the mast-head, but had, in a great measure, been the occasion of rotting every other part of both cheeks. Thus, when we were almost ready to put to fea, we had all our work to do over again; and, what was flill more provoking, an additional repair was to be undertaken, which would require fome time to be completed. But, as there was no remedy, we immediately fet about it. It was fortunate for the voyage, that these defects were discovered, when we were in a place, where the materials requifite were to be procured. For, amongst the driftwood, in the cove where the ships lay, were some small seafoned trees very fit for our purpose. One of these was pitched upon; and the carpenters began, without loss of time, to make out of it two new cheeks.

April.
Tuefday 7.

In the morning of the 7th, we got the fore-mast out, and hauled it ashore; and the carpenters of the ships were set to work upon it. Some parts of the lower standing rigging having been found to be very much decayed, as we had time now to put them in order, while the carpenters were repairing the fore mast, I ordered a new set of main-rigging to be sitted, and a more perfect set of fore-rigging to be selected out of the best parts of the old.

Wednef. 8.

From the time of our putting into the Sound till now, the weather had been exceedingly fine, without either wind or rain. That comfort, at the very moment when the continuance of it would have been of most service, was withdrawn. In the morning of the 8th, the wind freshened at South East, attended with thick hazy weather and rain. In the afternoon the wind increased; and, toward the evening, it blew very hard indeed. It came, in exceffively heavy fqualls, from over the high land on the opposite shore, right into the cove; and, though the ships were very well moored, put them in some danger. These tempestuous blasts fucceeded each other pretty quick; but they were of short duration; and in the intervals between them we had a perfect calm. According to the old proverb, Misfortunes feldom come fingle; the mizen was now the only mast on board the Refolution that remained rigged, with its topmast up. The former was so defective, that it could not support the latter during the violence of the squalls, but gave way at the head under the rigging. About eight o'clock the gale abated; but the rain continued with very little intermission for several days; and, that the carpenters might be enabled to proceed in their labours, while it prevailed, a tent was erected over the fore-mast, where they could work with some degree of convenience.

The

The bad weather which now came on, did not, however, hinder the natives from vifiting us daily; and, in fuch circumflances, their vifits were very advantageous to us. For they frequently brought us a tolerable fupply of fish, when we could not catch any ourselves with hook and line; and there was not a proper place near us where we could draw a net. The fish which they brought us were either fardines; or what refembled them much, a fmall kind of bream; and fometimes fmall cod.

On the 11th, notwithstanding the rainy weather, the main- Saturday 11. rigging was fixed and got over head; and our employment, the day after, was to take down the mizen-mast, the head Sunday 12. of which proved to be fo rotten, that it dropped off while in the flings. In the evening we were visited by a tribe of natives whom we had never feen before; and who, in general, were better looking people than most of our old friends, some of whom attended them. I prevailed upon these visiters to go down into the cabin for the first time; and observed, that there was not a single object that fixed the attention of most of them for a moment; their countenances marking, that they looked upon all our novelties with the utmost indifference. This, however, was not without exception; for a few of the company shewed a certain degree of curiofity.

In the afternoon of the next day, I went into the woods Morday 13. with a party of our men, and cut down a tree for a mizenmaft. On the day following, it was brought to the place Tuefday 14. where the carpenters were employed upon the fore-maft. In the evening the wind, which had been, for fome time, Westerly, veered to South East, and increased to a very hard gale, with rain, which continued till eight o'clock the next Wednes, 15. morning, when it abated, and veered again to the West.

The


The fore-mast being, by this time, finished, we hauled it along-fide; but the bad weather prevented our getting it in till the afternoon; and we fet about rigging it with the greatest expedition, while the carpenters were going on with the mizen-mast on shore. They had made very considerable Thursday 16. progress in it on the 16th; when they discovered, that the flick upon which they were at work was fprung, or wounded; owing, as supposed, to some accident in cutting it down. So that all their labour was thrown away; and it became necessary to get another tree out of the woods, which employed all hands above half a day. During these various operations, feveral of the natives, who were about the ships, looked on with an expressive filent furprize, which we did not expect, from their general indifference and inattention.

Baturday 18.

On the 18th, a party of strangers, in fix or eight canoes, came into the cove, where they remained, looking at us, for fome time; and then retired, without coming alongfide either ship. We supposed, that our old friends, who were more numerous, at this time, about us, than these new vifiters, would not permit them to have any intercourse with us. It was evident, upon this and feveral other occasions, that the inhabitants of the adjoining parts of the Sound engroffed us entirely to themselves; or if, at any time, they did not hinder strangers from trading with us, they contrived to manage the trade for them in fuch a manner, that the price of their commodities was always kept up, while the value of ours was leffening every day. We also found, that many of the principal natives, who lived near us, carried on a trade with more distant tribes, in the articles they had procured from us. For we observed, that they would frequently disappear for four or five days at a time, and then return with fresh cargoes of skins and curiosities,

which





which our people were fo passionately fond of, that they always came to a good market. But we received most benefit from fuch of the natives as vifited us daily. These, after disposing of all their little trifles, turned their attention to fishing; and we never failed to partake of what they caught. We also got from these people a considerable quantity of very good animal oil, which they had referved in bladders. In this traffic fome would attempt to cheat us, by mixing water with the oil; and, once or twice, they had the address to carry their imposition so far, as to fill their bladders with mere water, without a fingle drop of oil. It was always better to bear with these tricks, than to make them the foundation of a quarrel; for our articles of traffic confifted, for the most part, of mere trisles; and yet we were put to our shifts to find a constant supply even of these. Beads, and fuch other toys, of which I had ftill fome left, were in little estimation. Nothing would go down with our visiters but metal; and brass had, by this time, supplanted iron; being so eagerly sought after, that before we left this place, hardly a bit of it was left in the ships, except what belonged to our necessary instruments. Whole suits of clothes were stripped of every button; bureaus of their furniture; and copper kettles, tin cannifers, candleflicks, and the like, all went to wreck; fo that our American friends here got a greater medley and variety of things from us, than any other nation whom we had vifited in the course of the voyage.

After a fortnight's bad weather, the 19th proving a fair sunday 19th day, we availed ourselves of it, to get up the top-masts and yards, and to fix up the rigging. And, having now finished most of our heavy work, I fet out the next morning to take Monday 200 a view of the Sound. I first went to the West point, where

I found a large village, and, before it, a very fnug harbour, in which was from nine to four fathoms water, over a bottom of fine fand. The people of this village, who were numerous, and to most of whom I was well known, received me very courteously; every one pressing me to go into his house, or rather his apartment; for several families live under the same roof. I did not decline the invitations; and my hospitable friends, whom I visited, spread a mat for me to fit down upon, and shewed me every other mark of civility. In most of the houses were women at work, making dresses of the plant or bark before mentioned, which they executed exactly in the same manner that the New Zealanders manufacture their cloth. Others were occupied in opening fardines. I had feen a large quantity of them brought on shore from canoes, and divided by measure amongst several people, who carried them up to their houses, where the operation of curing them by fmoke-drying is performed. They hang them on fmall rods; at first, about a foot from the fire; afterward they remove them higher and higher, to make room for others, till the rods, on which the fish hang, reach the top of the house. When they are completely dried, they are taken down and packed close in bales, which they cover with mats. Thus they are kept till wanted; and they are not a disagreeable article of food. Cod, and other large fish, are also cured in the same manner by them; though they fometimes dry these in the open air, without fire.

From this village I proceeded up the West side of the Sound. For about three miles, I found the shore covered with small islands, which are so situated as to form several convenient harbours, having various depths of water, from thirty to seven fathoms, with a good bottom. Two leagues

within the Sound, on this West side, there runs in an arm in the direction of North North West; and two miles farther, is another nearly in the fame direction, with a pretty large island before it. I had no time to examine either of these arms; but have reason to believe, that they do not extend far inland, as the water was no more than brackish at their entrances. A mile above the fecond arm, I found the remains of a village. The logs or framings of the houses were standing; but the boards that had composed their sides and roofs did not exist. Before this village were some large fishing wears; but I saw nobody attending them. These wears were composed of pieces of wicker-work made of fmall rods, fome closer than others, according to the fize of the fish intended to be caught in them. These pieces of wicker-work (some of whose superficies are, at least, twenty feet by twelve), are fixed up edgewife in shallow water, by strong poles or pickets, that stand firm in the ground. Behind this ruined village is a plain of a few acres extent, covered with the largest pine-trees that I ever faw. This was more remarkable, as the elevated ground, on most other parts of this West side of the Sound, was rather naked.

From this place, I croffed over to the other, or East side of the Sound, passing an arm of it that runs in North North East, to appearance not far. I now found, what I had before conjectured, that the land, under which the ships lay, was an island; and that there were many smaller ones lying scattered in the Sound on the West side of it. Opposite the North end of our large island, upon the main land, I observed a village, and there I landed. The inhabitants of it were not so polite as those of the other I had just visited. But this cold reception seemed, in a great measure, if not entirely, owing to one surly Chief, who would not let me Vol. II.

enter their houses, following me wherever I went; and feveral times, by expressive figns, marking his impatience that I should be gone. I attempted in vain to footh him by presents; but though he did not refuse them, they did not alter his behaviour. Some of the young women, better pleased with us than was their inhospitable Chief, dressed themselves expeditiously in their best apparel, and, assembling in a body, welcomed us to their village, by joining in a fong, which was far from harsh or disagreeable.

The day being now far spent, I proceeded for the ships, round the North end of the large island; meeting, in my way, with feveral canoes laden with fardines, which had been just caught, somewhere in the East corner of the Sound. When I got on board, I was informed, that, while I was abfent, the ships had been visited by some strangers, in two or three large canoes, who, by figns, made our people understand that they had come from the South East, beyond the bay. They brought feveral skins, garments, and other articles, which they bartered. But what was most singular, two filver table-spoons were purchased from them, which, from their peculiar shape, we supposed to be of Spanish manufacture. One of these strangers wore them round his neck, by way of ornament. These visiters also appeared to be more plentifully supplied with iron than the inhabitants of the Sound.

The mizen-mast being finished, it was got in, and rigged, Tuefday 21. on the 21ft; and the carpenters were fet to work to make a new fore-top-mast, to replace the one that had been carried away some time before.

Wednef, 22.

Next morning, about eight o'clock, we were visited by a number of strangers, in twelve or fourteen canoes. They came into the cove from the Southward; and as foon as they had turned the point of it, they stopped, and lay drawn

drawn up in a body above half an hour, about two or three hundred yards from the ships. At first, we thought, that they were afraid to come nearer; but we were mistaken in this, and they were only preparing an introductory ceremony. On advancing toward the ships, they all stood up in their canoes, and began to fing. Some of their fongs, in which the whole body joined, were in a flow, and others in in quicker time; and they accompanied their notes with the most regular motions of their hands; or beating in concert, with their paddles, on the fides of the canoes; and making other very expressive gestures. At the end of each fong, they remained filent a few feconds, and then began again, fometimes pronouncing the word hoose! forcibly, as a chorus. After entertaining us with this specimen of their music, which we listened to with admiration, for above half an hour, they came along fide the ships, and bartered what they had to dispose of. Some of our old friends of the Sound, were now found to be amongst them; and they took the whole management of the traffic between us and the firangers, much to the advantage of the latter.

Our attendance on these visiters being sinished, Captain Clerke and I went, in the forenoon, with two boats, to the village at the West point of the Sound. When I was there the day before, I had observed, that plenty of grass grew near it; and it was necessary to lay in a quantity of this, as food for the few goats and sheep which were still less on board. The inhabitants received us with the same demonstrations of friendship which I had experienced before; and the moment we landed, I ordered some of my people to begin their operation of cutting. I had not the least imagination, that the natives could make any objection to our furnishing ourselves with what seemed to be of no use to them,

but was necessary for us. However, I was mistaken; for, the moment that our men began to cut, some of the inhabitants interposed, and would not permit them to proceed, faying they must " makook;" that is, must first buy it. I was now in one of the houses; but as soon as I heard of this, I went to the field, where I found about a dozen of the natives, each of whom laid claim to some part of the grass that grew in this place. I bargained with them for it, and having completed the purchase, thought that we were now at liberty to cut wherever we pleased. But here, again, it appeared, that I was under a mistake; for the liberal manner in which I had paid the first pretended proprietors, brought fresh demands upon me from others; so that there did not feem to be a fingle blade of grafs, that had not a feparate owner; and fo many of them were to be fatisfied, that I very foon emptied my pockets. When they found, that I really had nothing more to give, their importunities ceased, and we were permitted to cut wherever we pleased, and as much as we chose to carry away.

Here I must observe, that I have no where, in my several voyages, met with any uncivilized nation, or tribe, who had such strict notions of their having a right to the exclusive property of every thing that their country produces, as the inhabitants of this Sound. At first, they wanted our people to pay for the wood and water that they carried on board; and had I been upon the spot, when these demands were made, I should certainly have complied with them. Our workmen, in my absence, thought differently; for they took but little notice of such claims; and the natives, when they sound that we were determined to pay nothing, at last ceased to apply. But they made a merit of necessity; and frequently afterward, took occasion to re-

mind

mind us, that they had given us wood and water out of friendship\*.

During the time I was at this village, Mr. Webber, who had attended me thither, made drawings of every thing that was curious, both within and without doors. I had also an opportunity of inspecting, more narrowly, the construction of the houses, household furniture, and utenfils, and the striking peculiarities of the customs and modes of living of the inhabitants. These shall be described in another place, in the best manner I can, calling in to my assistance the observations of Mr. Anderson. When we had completed all our operations at this village, the natives and we parted very good friends; and we got back to the ships in the afternoon.

The three following days were employed in getting ready Thursday 23. to put to sea; the fails were bent; the observatories and in- Saturday 25. flruments, brewing veffels, and other things, were moved from the shore; some small spars, for different uses, and pieces of timber, which might be occasionally sawn into boards, were prepared and put on board; and both ships were cleared, and put into a failing condition.

Every thing being now ready, in the morning of the 26th, Sunday 26. I intended to have put to fea; but both wind and tide being against us, was obliged to wait till noon, when the South West wind was succeeded by a calm; and the tide turning

<sup>\*</sup> Similar to the behaviour of the natives of Nootka, on this occasion, was that of another tribe of Indians, farther North, in latitude 57° 18', to the Spaniards, who had preceded Captain Cook only three years, in a voyage to explore the coast of America, Northward of California. See the journal of that voyage, writ by the fecond pilot of the fleet, and published by the Honourable Mr. Daines Barrington, to whom the literary world owes to many obligations, Miscellanies, p. 505, 506.



in our favour, we cast off the moorings, and with our boats towed the ships out of the cove. After this, we had variable light airs and calms, till four in the afternoon, when a breeze sprung up Northerly, with very thick, hazy weather. The mercury in the barometer fell unusually low; and we had every other fore-runner of an approaching storm, which we had reason to expect would be from the Southward. This made me hesitate a little, as night was at hand, whether I should venture to fail, or wait till the next morning. But my anxious impatience to proceed upon the voyage, and the fear of losing this opportunity of getting out of the Sound, making a greater impression on my mind, than any apprehension of immediate danger, I determined to put to sea at all events.

Our friends, the natives, attended us, till we were almost out of the Sound; some on board the ships, and others in their canoes. One of their Chiefs, who had, some time before, attached himself to me, was amongst the last who left us. Having, before he went, bestowed upon him a small present, I received in return, a beaver-skin, of much greater value. This called upon me to make fome addition to my present, which pleased him so much, that he infisted upon my acceptance of the beaver-skin cloak which he then wore; and of which I knew he was particularly fond. Struck with this instance of generosity, and desirous that he should be no sufferer by his friendship to me, I presented to him a new broad-fword, with a brafs hilt; the poffession of which made him completely happy. He, and also many others of his countrymen, importuned us much to pay them another vifit; and, by way of encouragement, promised to lay in a good stock of skins. I make no doubt, that whoever comes after me to this place, will find the natives prepared accordingly, with no inconfiderable supply of an article of trade, which, they could observe, we were eager to posses; and which we found could be purchased to great advantage.

1778... April.

Such particulars about the country, and its inhabitants, as came to our knowledge, during our fhort stay, and have not been mentioned in the course of the narrative, will furnish materials for the two following Chapters.

in the Difference of the first the master was the Comment of the C

ends to roller syon and which Member had been to

SHE IS WILL SERVE THE RESIDENCE OF THE R

wird the transfer connect of 1900 the training that the training of training of the training of the training o

of that, law, all the way transfered transfer temporal the well that

came between three and four miles. Within their rouns

dried allegt at shears be evidential and me band and C H A P.

## CHAP. II.

The Name of the Sound, and Directions for failing into it.

Account of the adjacent Country.—Weather.—Climate.

—Trees.—Other vegetable Productions.—Quadrupeds,
whose Skins were brought for Sale.—Sea Animals.—
Description of a Sea Otter.—Birds.—Water Fowl.—
Fish.—Shell-fish, &c.—Reptiles.—Insects.—Stones, &c.
—Persons of the Inhabitants.—Their Colour.—Common
Dress and Ornaments.—Occasional Dresses, and monstrous Decorations of wooden Masks.—Their general Dispositions.—Songs.—Musical Instruments.—Their Eagerness to possess Iron and other Metals.

1778. April. N my arrival in this inlet, I had honoured it with the name of King George's Sound; but I afterward found, that it is called Nootka by the natives. The entrance is fituated in the East corner of Hope Bay, in the latitude of 49° 33' North, and in the longitude of 233° 12' East. The East coast of that bay, all the way from Breakers Point to the entrance of the Sound, is covered by a chain of sunken rocks, that seemed to extend some distance from the shore; and, near the Sound, are some islands and rocks above water.

We enter this Sound between two rocky points, that lie East South East, and West North West from each other, distant between three and four miles. Within these points the Sound widens considerably, and extends in, to the Northward,

are

ward, four leagues at least, exclusive of the several branches toward its bottom, the termination of which we had not an opportunity to afcertain. But, from the circumstance of finding that the water freshened where our boats crossed their entrance, it is probable that they had almost reached its utmost limits. And this probability is increased by the hills that bounded it toward the land, being covered with thick fnow, when those toward the sea, or where we lay, had not a fpeck remaining on them; though, in general, they were much higher. In the middle of the Sound are a number of islands of various fizes. But the chart or sketch of the Sound, here annexed, though it has no pretentions to accuracy, will, with all its imperfections, convey a better idea of these islands, and of the figure, and the extent of the Sound, than any written description. The depth of water in the middle of the Sound, and even close home to fome parts of its shore, is from forty-seven to ninety fathoms, and perhaps more. The harbours, and anchoringplaces within its circuit, are numerous; but we had no time to furvey them. The cove in which our ships lay is on the East side of the Sound, and on the East side of the largest of the islands. It is covered from the sea, but has little else to recommend it, being exposed to the South East winds, which we found to blow with great violence; and the devaftation they make fometimes, was apparent in many places.

The land bordering upon the fea-coast is of a middling height and level; but within the Sound, it rises almost every where into steep hills, which agree in their general formation, ending in round or blunted tops, with some sharp, though not very prominent, ridges on their sides. Some of these hills may be reckoned high, while others of them

Pp

VOL. II.

are of a very moderate height; but even the highest are entirely covered to their tops with the thickest woods; as well as every flat part toward the fea. There are fometimes spots upon the fides of some of the hills which are bare; but they are few, in comparison of the whole, though they sufficiently point out the general rocky disposition of these hills. Properly fpeaking, they have no foil upon them, except a kind of compost, produced from rotten mosses and trees, of the depth of two feet or more. Their foundations are, therefore, to be confidered as nothing more than stupendous rocks, of a whitish or grey cast, where they have been exposed to the weather; but, when broken, they appeared to be of a blueish grey colour, like that universal fort which were found at Kerguelen's Land. The rocky shores are a continued mass of this; and the little coves, in the Sound, have beaches composed of fragments of it, with a few other pebbles. All these coves are furnished with a great quantity of fallen wood lying in them, which is carried in by the tide; and with rills of fresh water, sufficient for the use a flaip, which feem to be supplied entirely from the rains and fogs that hover about the tops of the hills. For few springs can be expected in so rocky a country, and the fresh water found farther up the Sound, most probably arose from the melting of the fnow; there being no room to fufpect, that any large river falls into the Sound, either from strangers coming down it, or from any other circumstance. The water of these rills is perfectly clear, and dissolves soap eafily.

The weather, during our stay, corresponded pretty nearly with that which we had experienced off the coast. That is, when the wind was any where between North and West, the weather was fine and clear; but if to the Southward of

West, hazy with rain. The climate, as far as we had any experience of it, is infinitely milder than that on the East coast of America, under the same parallel of latitude. The mercury in the thermometer never, even in the night, fell lower than 42°; and very often, in the day, it rose to 60°. No such thing as frost was perceived in any of the low ground; on the contrary, vegetation had made a considerable progress; for I met with grass that was already above a foot long.

The trees which chiefly compose the woods, are the Canadian pine, white cypress, cypressis thyoides, the wild pine, with two or three other sorts of pine less common. The two first make up almost two thirds of the whole; and, at a distance, might be mistaken for the same tree; as they both run up into pointed spire-like tops; but they are easily distinguished on coming nearer, from their colour; the cypress being of a much paler green, or shade, than the other. The trees, in general, grow with great vigour, and are all of a large size.

There is but little variety of other vegetable productions, though, doubtlefs, feveral had not yet fprung up at the early feafon when we visited the place; and many more might be hid from the narrow sphere of our researches. About the rocks, and verge of the woods, we found strawberry-plants, some rasberry, currant, and gooseberry bushes; which were all in a most flourishing state; with a few small black alder-trees. There are, likewise, a species of sowthistle; goose-grass; some crow's-foot, which has a very sine crimson flower; and two sorts of anthericum; one with a large orange flower, and the other with a blue one. We also found, in these situations, some wild rose-bushes, which

were just budding; a great quantity of young leeks, with triangular leaves; a small fort of grass; and some water-cresses, which grow about the sides of the rills; besides great abundance of andromeda. Within the woods, besides two sorts of underwood shrubs unknown to us, are mosses and ferns. Of the first of which, are seven or eight different sorts; of the last, not above three or four; and the species of both, are mostly such as are common to Europe and America.

As the feafon of the year was unfavourable to our gaining much knowledge of the vegetable productions of this country, fo our own fituation while there, put it out of our power to learn much about its animals. For as the want of water made it necessary that we should enter the Sound at first, the unforeseen accidents which happened afterward, though they lengthened our flay, were rather unfavourable to our obtaining any knowledge of this kind. The emergency of the case required, that every person should be constantly employed in the necessary business of the ships, which was the capital object; as the feason was advancing very fast, and the success of the voyage depended upon their diligence and alacrity in expediting the various tasks assigned to them. Hence it happened, that excursions of every kind, either on the land, or by water, were never attempted. And as we lay in a cove on an island, no other animals were ever feen alive in the woods there, than two or three racoons, martins, and fquirrels. Besides these, some of our people who, one day, landed on the continent, near the South East fide of the entrance of the Sound, observed the prints of a bear's feet near the shore. The account, therefore, that we can give of the quadrupeds, is taken from the skins which the natives brought to fell; and these were often fo mutilated with respect to the distinguishing parts, such as the paws, tails, and heads, that it was impossible even to guess at the animals to whom they belonged; though others were so perfect, or, at least, so well known, that they left no room to doubt about them.

Of these the most common were bears, deer, foxes, and wolves. The bear-skins were in great numbers; few of them very large; but, in general, of a shining black colour. The deer-skins were scarcer, and they seem to belong to that fort called the fallow-deer by the historians of Carolina; though Mr. Pennant thinks it quite a different species from ours, and distinguishes it by the name of Virginian deer \*. The foxes are in great plenty, and of feveral varieties; fome of their skins being quite yellow, with a black tip to the tail; others of a deep or reddish yellow, intermixed with black; and a third fort of a whitish grey or ash-colour, also intermixed with black. Our people used to apply the name of fox or wolf indifcriminately, when the skins were so mutilated as to leave room for a doubt. But we got, at last, an entire wolf's skin with the head on; and it was grey. Besides the common fort of martin, the pine-martin is also here: and another, whose skin is of a lighter brown colour than either, with coarfer hair; but is not fo common, and is, perhaps, only a mere variety arising from age, or some other accidental circumstance. The ermine is also found at this place; but is rare and fmall; nor is the hair remarkably fine, though the animal appeared to be perfectly white, except an inch or more at the tip of the tail. The racoons and squirrels are of the common fort; but the latter is rather fmaller than ours, and has a deeper rufty colour running along the back.

1778. April.

<sup>\*</sup> See Virginian deer; Pennant's Hist. Quad. Vol. i. No 46; and Arctic Zool. No 6.

We were clear as to the existence of all the animals already mentioned; but there are two others, besides, which we could not distinguish with sufficient certainty. Of the first of these we saw none of the skins, but what were dreffed or tanned like leather. The natives wear them on fome occasions; and, from the fize as well as thickness, they were generally concluded to belong to the elk, or moufe-deer; though fome of them perhaps might belong to the buffalo. The other animal, which feems by no means rare, was gueffed to be a species of the wild cat or lynx. The length of the skins, without the head, which none of them had, was about two feet two inches. They are covered with a very fine wool or fur, of a very light brown or whitish yellow colour, intermixed with long hairs. which on the back, where they are shortest, are blackish; on the fides, where they are longer, of a filver white; and on the belly, where they are longest, of the colour of the wool; but the whitish, or filver hairs, are often so predominant, that the whole animal acquires a cast of that kind. The tail is only three inches long, and has a black tip. The whole Ikin being, by the natives, called wanshee; that, most probably, is their name for this animal. Hogs, dogs, and goats, have not as yet found their way to this place. Nor do the natives feem to have any knowledge of our brown rats, to which, when they faw them on board the ships, they applied the name they give to fquirrels. And though they called our goats eineetla, this, most probably, is their name for a young deer or fawn.

The sea animals seen off the coast, were whales, porpoises, and seals. The last of these seem only of the common fort, judging from the skins which we saw here; their colour being either silverly, yellowish, plain, or spotted, with black.

that

black. The porpoise is the phocena. I have chosen to refer to this class the sea-otter, as living mostly in the water. It might have been fufficient to have mentioned, that this animal abounds here, as it is fully described in different books, taken from the accounts of the Russian adventurers in their expeditions Eastward from Kamtschatka, if there had not been a small difference in one that we saw. We, for fome time, entertained doubts, whether the many skins which the natives brought, really belonged to this animal; as our only reason for being of that opinion, was founded on the fize, colour, and fineness of the fur; till a short while before our departure, when a whole one, that had been just killed, was purchased from some strangers who came to barter; and of this Mr. Webber made a drawing. It was rather young, weighing only twenty-five pounds; of a shining or gloffy black colour; but many of the hairs being tipt with white, gave it a greyish cast at first sight. The face, throat, and breast were of a yellowish white, or very light brown colour, which, in many of the skins, extended the whole length of the belly. It had fix cutting teeth in each jaw; two of those of the lower jaw being very minute, and placed without, at the base of the two middle ones. In these circumstances, it seems to disagree with those found by the Russians; and also in not having the outer toes of the hind feet skirted with a membrane. There seemed also a greater variety in the colour of the skins, than is mentioned by the describers of the Russian sea-otters. These changes of colour certainly take place at the different gradations of life. The very young ones had brown hair, which was coarfe, with very little fur underneath; but those of the fize of the entire animal, which came into our poffession, and just described, had a considerable quantity of

that fubstance; and both in that colour and state the seaotters seem to remain, till they have attained their sull
growth. After that, they lose the black colour, and assume
a deep brown or sooty colour; but have then a greater
quantity of very sine sur, and scarcely any long hairs.
Others, which we suspected to be still older, were of a
chesnut brown; and a few skins were seen that had even
acquired a perfectly yellow colour. The sur of these animals, as mentioned in the Russian accounts, is certainly
softer and siner than that of any others we know of; and,
therefore, the discovery of this part of the continent of
North America, where so valuable an article of commerce
may be met with, cannot be a matter of indifference \*.

Birds, in general, are not only rare as to the different fpecies, but very scarce as to numbers; and these few are fo shy, that, in all probability, they are continually haraffed by the natives; perhaps to eat them as food, certainly to get poffession of their feathers, which they use as ornaments. Those which frequent the woods, are crows and ravens, not at all different from our English ones; a blueish jay or magpie; common wrens, which are the only finging bird that we heard; the Canadian, or migrating thrush; and a confiderable number of brown eagles, with white heads and tails; which, though they feem principally to frequent the coast, come into the Sound in bad weather, and fometimes perch upon the trees. Amongst some other birds, of which the natives either brought fragments, or dried skins, we could distinguish a small species of hawk; a heron; and the alcyon, or large-crested American king-

<sup>\*</sup> Mr. Coxe, on the authority of Mr. Pallas, informs us, that the old and middle-aged fea-otters skins are sold, at Kiachta, by the Russians, to the Chinese, from 80 to 100 rubles a skin; that is, from 161. to 201. each. See Coxe's Russian Discoveries, p. 13. fisher.

fisher. There are also some, which, I believe, are not mentioned, or at least vary, very considerably, from the accounts given of them by any writers who have treated professedly on this part of natural history. The two first of these are species of wood-peckers. One less than a thrush, of a black colour above, with white fpots on the wings, a crimfon head, neck and breaft, and a yellowish olive-coloured belly; from which last circumstance it might, perhaps, not improperly be called the yellow-bellied wood-pecker. other is a larger, and much more elegant bird, of a dufky brown colour, on the upper part, richly waved with black, except about the head; the belly of a reddish cast, with round black spots; a black spot on the breast; and the under-fide of the wings and tail of a plain fcarlet colour, though blackish above; with a crimson streak running from the angle of the mouth, a little down the neck on each fide. The third and fourth, are a small bird of the finch kind, about the fize of a linner, of a dark dufky colour, whitish below, with a black head and neck, and white bill: and a fand-piper, of the fize of a fmall pigeon, of a dusky brown colour, and white below, except the throat and breaft, with a broad white band across the wings. There are also humming-birds; which yet feem to differ from the numerous forts of this delicate animal already known, unless they be a mere variety of the trochilus colubris of Linnæus. Thefe, perhaps, inhabit more to the Southward, and fpread Northward as the feafon advances; because we saw none at first, though, near the time of our departure, the natives brought them to the ships in great numbers.

The birds which frequent the waters and the shores, are not more numerous than the others. The quebrantahuess, gulls, and shags were seen off the coast; and the two last Vol. II.

also frequent the Sound. They are of the common sorts; the shags being our cormorant or water-crow. We saw two sorts of wild-ducks; one black, with a white head, which were in considerable flocks; the other white, with a red bill, but of a larger size; and the greater lumme, or diver, found in our northern countries. There were also seen, once or twice, some swans slying across the Sound to the Northward; but we knew nothing of their haunts. On the shores, besides the sand-piper, described above, we found another, about the size of a lark, which bears a great affinity to the burre; and a plover differing very little from our common sea-lark.

Fish are more plentiful in quantity than birds, though the variety is not very great; and yet, from feveral circumflances, it is probable, that even the variety is confiderably increased at certain seasons. The principal forts, which we found in great numbers, are the common herring, but fcarcely exceeding feven inches in length; a smaller fort, which is the fame with the anchovy, or fardine, though rather larger; a white, or filver-coloured bream, and another of a gold-brown colour, with many narrow longitudinal blue ftripes. The herrings and fardines, doubtlefs, come in large shoals, and only at stated seasons, as is common with that fort of fish. The bream, of both forts, may be reckoned the next to these in quantity; and the full grown ones weighed, at least, a pound. The other fish, which are all scarce, are a small brown kind of sculpin, such as is found on the coast of Norway; another of a brownish red cast; frost-fish; a large one, somewhat resembling the bull-head, with a tough skin, destitute of scales; and now and then, toward the time of our leaving the Sound, the natives brought a fmall brownish cod, spotted with white;

and a red fish of the same size, which some of our people faid they had feen in the Straits of Magellan; besides another differing little from the hake. There are also confiderable numbers of those fish called the chimere, or little sea wolves, by fome; which is a-kin to, and about the fize of. the pezegallo, or elephant-fish. Sharks, likewife, sometimes frequent the Sound; for the natives have some of their teeth in their possession; and we saw some pieces of ray, or scate. which feemed to have been pretty large. The other marine animals that ought to be mentioned here, are a fmall cruciated medula, or blubber; flar-fish, which differ somewhat from the common ones; two fmall forts of crabs; and two others, which the natives brought; one of them of a thick, tough, gelatinous confiftence; and the other a fort of membranaceous tube or pipe, both which are probably taken from the rocks. And we, also, purchased from them, once, a very large cuttle-fish.

There is abundance of large muscles about the rocks; many sea-ears; and we often saw shells of pretty large plain chame. The smaller sorts are some trochi of two species; a curious murex; rugged wilks; and a snail; all which are, probably, peculiar to this place; at least I do not recollect to have seen them in any country near the same latitude, in either hemisphere. There are, besides these, some small plain cockles, limpets; and some strangers, who came into the Sound, wore necklaces of a small bluish volute, or panamae. Many of the muscles are a span in length; and some having pretty large pearls; which, however, are both badly shaped and coloured. We may conclude, that there is red coral in the Sound, or somewhere upon the coast; some thick pieces, or branches, having been seen in the canoes of the natives.

The only animals of the reptile kind observed here, and found in the woods, were brown snakes two feet long, with whitish stripes on the back and sides; which are harmless, as we often saw the natives carry them alive in their hands; and brownish water-lizards, with a tail exactly like that of an eel, which frequented the small standing pools about the rocks.

The infect tribe feem to be more numerous. For though the feafon, which is peculiarly fitted to their appearing abroad was only beginning, we faw four or five different forts of butterflies, none of which were uncommon; a good many humble-bees; fome of our common goofeberry moths; two or three forts of flies; a few beetles; and fome musquitoes, which, probably, may be more numerous and troublesome in a country so full of wood, during the Summer, though at this time they did little mischief.

As to the mineral fubstances in this country, though we found both iron and copper here, there is little reason to believe that either of them belong to the place. Neither were the ores of any metal seen, if we except a coarse, redearthy, or othry substance, used by the natives in painting themselves, which probably may contain a little iron; with a white and a black pigment used for the same purpose. But we did not procure specimens of them, and therefore cannot positively determine what are their component parts.

Besides the stone or rock that constitutes the mountains and shores, which sometimes contains pieces of very coarse quartz, we found, amongst the natives things made of a hard black granite, though not remarkably compact or sine grained; a greyish whetsone; the common oil stone of our

carpenters, in coarfer and finer pieces; and some black bits which are little inferior to the hone-stone. The natives also use the transparent leafy glimmer, or Muscovy glass; a brown leafy or martial fort; and they, sometimes, brought to us pieces of rock-crystal, tolerably transparent. The two sirst are, probably, found near the spot, as they feemed to be in considerable quantities; but the latter seems to be brought from a greater distance, or is very scarce; for our visiters always parted with it reluctantly. Some of the pieces were octangular, and had the appearance of being formed into that shape by art.

The persons of the natives are, in general, under the common stature; but not slender in proportion, being commonly pretty full or plump, though not muscular. Neither doth the foft fleshiness feem ever to swell into corpulence; and many of the older people are rather spare, or lean. The vifage of most of them is round and full; and sometimes, alfo, broad, with high prominent cheeks; and, above thefe, the face is frequently much depressed, or seems fallen in quite across between the temples; the nose also flattening at its base, with pretty wide nostrils, and a rounded point. The forehead rather low; the eyes fmall, black, and rather languishing than sparkling; the mouth round, with large round thickish lips; the teeth tolerably equal and well set, but not remarkably white. They have either no beards at all, which was most commonly the case, or a small thin one upon the point of the chin; which does not arise from any natural defect of hair on that part, but from plucking it out more or less; for some of them, and particularly the old men, have not only confiderable beards all over the chin, but whiskers, or mustachios; both on the upper lip, and running from thence toward the lower jaw obliquely.

April.



liquely downward\*. Their eye-brows are also scanty, and always narrow; but the hair of the head is in great abundance, very coarse and strong; and, without a single excep-

\* One of the most curious fingularities observable in the natural history of the human species, is the supposed defect in the habit and temperature of the bodies of the American Indians, exemplified in their having no beards, while they are furnished with a profusion of hair on their heads. M. de Paw, the ingenious author of Recherches fur les Americains; Dr. Robertson, in his History of America; and, in general, the writers for whose authority we ought to have the highest deference, adopt this as an indisputable matter of fact. May we not be permitted to request those who espouse their fentiments, to reconfider the question, when we can produce Captain Cook's evidence on the opposite fide, at least so far as relates to the American tribe, whom he had intercourse with at Nootka? Nor is Captain Cook singular in his report. What he faw on the fea coaft, Captain Carver also met with amongst the American Indians far up in the country. His words are as follow: "From minute inquiries, and a curious infpection, I am able to declare (however respectable I may hold the authority of these Historians in other points), that their affertions are erroneous, and proseeding from a want of a thorough knowledge of the customs of the Indians. After " the age of puberty, their bodies, in their natural state, are covered in the same manof ner as those of the Europeans. The men, indeed, esteem a beard very unbecoming, ee and take great pains to get rid of it; nor is there any ever to be perceived on their "faces, except when they grow old, and become inattentive to appearances.—The 66 Naudowesses, and the remote nations, pluck them out with bent pieces of hard wood, formed into a kind of nippers; whilft those who have communication "with Europeans, procure from them wire, which they twift into a fcrew or worm; 46 applying this to the part, they press the rings together, and with a fudden twitch " draw out all the hairs that are inclosed in them." Carver's Travels, p. 224, 225. The remark made by Mr. Marsden, who also quotes Carver, is worth attending to, that the vizor or mask of Montezuma's armour, preserved at Brussels, has remarkably large whifkers; and that those Americans could not have imitated this ornament, unless nature had prefented them with the model. From Captain Cook's observation on the West coast of North America, combined with Carver's in the inland parts of that continent, and confirmed by the Mexican Vizor as above, there feems abundant reason to agree with Mr. Marsden, who thus modestly expresses himself: "Were it not for the " numerous and very respectable authorities, from which we are assured that the naf tives of America are naturally beardless, I should think that the common opinion on that subject had been hastily adopted; and that their appearing thus at a mature e age, was only the consequence of an early practice, similar to that observed among the Sumatrans. Even now, I must confess, that it would remove some small degree of doubt from my mind, could it be afcertained that no fuch custom prevails," Marsden's History of Sumatra, p. 39, 40.

tion, black, straight, and lank, or hanging down over the shoulders. The neck is short; the arms and body have no particular mark of beauty or elegance in their formation, but are rather clumfy; and the limbs, in all, are very small in proportion to the other parts, and crooked, or ill made, with large feet badly shaped, and projecting ankles. This last defect seems, in a great measure, to arise from their sitting so much on their hams or knees, both in their canoes and houses.

Their colour we could never positively determine, as their bodies were incrufted with paint and dirt; though, in particular cases, when these were well rubbed off, the whiteness of the skin appeared almost to equal that of Europeans; though rather of that pale effete cast which distinguishes those of our Southern nations. Their children, whose skins had never been flained with paint, also equalled ours in whiteness. During their youth, some of them have no difagreeable look, if compared to the generality of the people; but this feems to be entirely owing to the particular animation attending that period of life; for, after attaining a certain age, there is hardly any diffinction. Upon the whole, a very remarkable fameness seems to characterize the countenances of the whole nation; a dull phlegmatic want of expression, with very little variation, being strongly marked in all of them.

The women are nearly of the same size, colour, and form, with the men; from whom it is not easy to distinguish them, as they possess no natural delicacies sufficient to render their persons agreeable; and hardly any one was seen, even amongst those who were in the prime of life, who had the least pretensions to be called handsome.

Their

Their common drefs is a flaxen garment, or mantle, ornamented on the upper edge by a narrow ftrip of fur, and, at the lower edge, by fringes or taffels. It paffes under the left arm, and is tied over the right fhoulder, by a ftring before, and one behind, near its middle; by which means both arms are left free; and it hangs evenly, covering the left fide, but leaving the right open, except from the loofe part of the edges falling upon it, unless when the mantle is fastened by a girdle (of coarse matting or woollen) round the waift, which is often done. Over this, which reaches below the knees, is worn a small cloak of the same substance, likewife fringed at the lower part. In shape this resembles a round dish cover, being quite close, except in the middle, where there is a hole just large enough to admit the head; and then, resting upon the shoulders, it covers the arms to the elbows, and the body as far as the waift. Their head is covered with a cap, of the figure of a truncated cone, or like a flower-pot; made of fine matting, having the top frequently ornamented with a round or pointed knob, or bunch of leathern taffels; and there is a ftring that paffes under the chin, to prevent its blowing off.

Besides the above dress, which is common to both sexes, the men frequently throw over their other garments the skin of a bear, wolf, or sea-otter, with the hair outward, and tie it, as a/cloak, near the upper part, wearing it sometimes before, and sometimes behind. In rainy weather, they throw a coarse mat about their shoulders. They have also woollen garments, which, however, are little in use. The hair is commonly worn, hanging down loose; but some, when they have no cap, tie it in a bunch on the crown of the head. Their dress, upon the whole, is convenient, and would by no means be inelegant, were it kept clean. But

as they rub their bodies constantly over with a red paint, of a clayey or coarse ochry substance, mixed with oil, their garments, by this means, contract a rancid offensive smell, and a greasy nastiness. So that they make a very wretched dirty appearance; and what is still worse, their heads and their garments swarm with vermin, which, so deprayed is their taste for cleanliness, we used to see them pick off with great composure, and eat.

Though their bodies are always covered with red paint, their faces are often flained with a black, a brighter red, or a white colour, by way of ornament. The last of these gives them a ghaftly, difgufting aspect. They also strew the brown martial mica upon the paint, which makes it glitter. The ears of many of them are perforated in the lobe, where they make a pretty large hole; and two others higher up on the outer edge. In these holes they hang bits of bone; quills fixed upon a leathern thong; fmall shells; bunches of woollen taffels; or pieces of thin copper, which our beads could never supplant. The feptum of the nose, in many, is also perforated, through which they draw a piece of foft cord; and others wear, at the fame place, small thin pieces of iron, brafs, or copper, shaped almost like a horseshoe, the narrow opening of which receives the feptum, so as that the two points may gently pinch it; and the ornament thus hangs over the upper lip. The rings of our brafs buttons, which they eagerly purchased, were appropriated to this use. About their wrists they wear bracelets or bunches of white bugle beads, made of a conic shelly substance; bunches of thongs, with taffels; or a broad black shining horny fubflance, of one piece. And about their ankles they also frequently wear many folds of leathern thongs, or the finews of animals twifted to a confiderable thickness.

Vol. II. Rr Thus

Thus far of their ordinary drefs and ornaments; but they have some that seem to be used only on extraordinary occafions; either when they exhibit themselves as strangers, in vifits of ceremony, or when they go to war. Amongst the first may be considered the skins of animals, such as wolves or bears, tied on in the usual manner, but ornamented at the edges with broad borders of fur, or of the woollen stuff manufactured by them, ingeniously wrought with various figures. These are worn either separately, or over their other common garments. On fuch occasions, the most common head-dress is a quantity of withe, or half beaten bark, wrapped about the head; which, at the fame time, has various large feathers, particularly those of eagles, fluck in it. or is entirely covered, or, we may fay, powdered with fmall white feathers. The face, at the fame time, is variously painted, having its upper and lower parts of different colours, the strokes appearing like fresh gashes; or it is befmeared with a kind of tallow, mixed with paint, which is afterward formed into a great variety of regular figures, and appears like carved work. Sometimes, again, the hair is feparated into fmall parcels, which are tied at intervals of about two inches, to the end, with thread; and others tie it together, behind, after our manner, and flick branches of the cupressus throides in it. Thus dressed, they have a truly favage and incongruous appearance; but this is much heightened when they affume, what may be called, their monstrous decorations. These confist of an endless variety of carved wooden marks or vizors, applied on the face, or to the upper part of the head or forehead. Some of these refemble human faces, furnished with hair, beards, and eye-brows; others, the heads of birds, particularly of eagles and quebrantahuessos; and many, the heads of land and

307

and fea-animals, fuch as wolves, deer, and porpoifes, and others. But, in general, these representations much exceed the natural fize; and they are painted, and often ftrewed with pieces of the foliaceous mica, which makes them glitter, and ferves to augment their enormous deformity. They even exceed this fometimes, and fix on the fame part of the head large pieces of carved work, refembling the prow of a canoe, painted in the same manner, and projecting to a confiderable distance. So fond are they of these disguises. that I have feen one of them put his head into a tin kettle he had got from us, for want of another fort of mask. Whether they use these extravagant masquerade ornaments on any particular religious occasion, or diversion; or whether they be put on to intimidate their enemies when they go to battle, by their monstrous appearance; or as de coys when they go to hunt animals, is uncertain. But it may be concluded, that, if travellers or voyagers, in an ignorant and credulous age, when many unnatural or marvellous things were fupposed to exist, had seen a number of people decorated in this manner, without being able to approach fo near as to be undeceived, they would readily have believed, and, in their relations, would have attempted to make others believe, that there existed a race of beings, partaking of the nature of man and beaft; more especially, when, besides the heads of animals on the human shoulders, they might have feen the whole bodies of their men-monfters covered with quadrupeds' fkins \*.

The only drefs amongst the people of Nootka, observed by us, that seems peculiarly adapted to war, is a thick leathern

<sup>\*</sup> The reflection in the text may furnish the admirers of Herodotus, in particular, with an excellent apology for some of his wonderful tales of this fort.

mantle doubled, which, from its fize, appears to be the fkin of an elk, or buffalo tanned. This they fasten on, in the common manner; and it is so contrived, that it may reach up, and cover the breast quite to the throat, falling, at the fame time, almost to the heels. It is, fometimes, ingeniously painted in different compartments; and is not only fufficiently firong to refift arrows; but, as they informed us by figns, even spears cannot pierce it; so that it may be confidered as their coat of mail, or most complete defensive armour. Upon the fame occasion, they sometimes wear a kind of leathern cloak, covered with rows of dried hoofs of deer, disposed horizontally, appended by leathern thongs, covered with quills; which, when they move, make a loud. rattling noise, almost equal to that of many small bells. It feems doubtful, however, whether this part of their garb be intended to firike terror in war, or only is to be confidered as belonging to their eccentric ornaments on ceremonious occasions. For we faw one of their musical entertainments, conducted by a man dreffed in this fort of cloak, with his mask on, and shaking his rattle.

Though these people cannot be viewed without a kind of horror, when equipped in such extravagant dresses, yet, when divested of them, and beheld in their common habit and actions, they have not the least appearance of ferocity in their countenances; and seem, on the contrary, as observed already, to be of a quiet, phlegmatic, and inactive disposition; destitute, in some measure, of that degree of animation and vivacity that would render them agreeable as social beings. If they are not reserved, they are far from being loquacious; but their gravity is, perhaps, rather a consequence of the disposition just mentioned, than of any conviction of its propriety, or the effect of any particular mode

mode of education. For, even in the greatest paroxysms of their rage, they seem unable to express it sufficiently, either with warmth of language, or significancy of gestures. 1778. April,

Their orations, which are made either when engaged in any altercation or dispute, or to explain their sentiments publicly on other occasions, seem little more than short sentences, or rather single words, forcibly repeated, and constantly in one tone and degree of strength, accompanied only with a single gesture, which they use at every sentence, jerking their whole body a little forward, by bending the knees, their arms hanging down by their sides at the same time.

Though there be but too much reason, from their bringing to fale human skulls and bones, to infer that they treat their enemies with a degree of brutal cruelty, this circumflance rather marks a general agreement of character with that of almost every tribe of uncivilized man, in every age, and in every part of the globe, than that they are to be reproached with any charge of peculiar inhumanity. We had no reason to judge unfavourably of their disposition in this respect. They feem to be a docile, courteous, goodnatured people; but notwithstanding the predominant phlegm of their tempers, quick in refenting what they look. upon as an injury; and, like most other passionate people, asfoon forgetting it. I never found that these fits of passion went farther than the parties immediately concerned; the spectators not troubling themselves about the quarrel, whether it was with any of us, or amongst their own body; and preferving as much indifference as if they had not known any thing about it. I have often feen one of them rave and fcold, without any of his countrymen paying the least attention to his agitation; and when none of us could

trace the cause, or the object of his displeasure. In such cases they never discover the least symptom of timidity, but seem determined, at all events, to punish the insult. For, even with respect to us, they never appeared to be under the least apprehension of our superiority; but when any difference happened, were just as ready to avenge the wrong, as amongst themselves.

Their other paffions, especially their curiosity, appear in some measure to lie dormant. For sew expressed any desire to see or examine things wholly unknown to them; and which, to those truly possessed of that passion, would have appeared assonishing. They were always contented to procure the articles they knew and wanted, regarding every thing else with great indifference; nor did our persons, apparel, and manners, so different from their own, or even the extraordinary size and construction of our ships, seem to excite admiration, or even engage attention.

One cause of this may be their indolence, which seems considerable. But, on the other hand, they are certainly not wholly unsusceptible of the tender passions; if we may judge from their being so fond of music, which is mostly of the grave or serious, but truly pathetic fort. They keep the exactest concert in their songs, which are often sung by great numbers together, as those already mentioned, with which they used to entertain us in their canoes. These are generally slow and solemn; but the music is not of that confined fort found amongst many rude nations; for the variations are very numerous and expressive, and the cadence or melody powerfully soothing. Besides their sull concerts, sonnets of the same grave cast were frequently sung by single performers, who keep time by striking the hand against

against the thigh. However, the music was sometimes varied, from its predominant solemnity of air; and there were instances of stanzas being sung in a more gay and lively strain, and even with a degree of humour.

April.

The only instruments of music (if such they may be called) which I saw amongst them, were a rattle; and a small whistle, about an inch long, incapable of any variation, from having but one hole. They use the rattle when they sing; but upon what occasions they use the whistle I know not, unless it be when they dress themselves like particular animals, and endeavour to imitate their howl or cry. I once saw one of them dressed in a wolf's skin, with the head over his own, and imitating that animal by making a squeaking noise with one of these whistles, which he had in his mouth. The rattles are, for the most part, made in the shape of a bird, with a few pebbles in the belly; and the tail is the handle. They have others, however, that bear rather more resemblance to a child's rattle.

In trafficking with us, fome of them would betray a knavish disposition, and carry off our goods without making any return. But, in general, it was otherwise; and we had abundant reason to commend the fairness of their conduct. However, their eagerness to possess iron and brass, and, indeed, any kind of metal, was so great, that sew of them could resist the temptation to steal it, whenever an opportunity offered. The inhabitants of the South Sea Islands, as appears from a variety of instances in the course of this voyage, rather than be idle, would steal any thing that they could lay their hands upon, without ever considering, whether it could be of use to them or no. The novelty of the object, with them, was a sufficient motive for their endeavouring,

vouring, by any indirect means, to get possession of it; which marked that, in fuch cases, they were rather actuated by a childish curiosity, than by a dishonest disposition, regardless of the modes of supplying real wants. The inhabitants of Nootka, who invaded our property, cannot have fuch apology made for them. They were thieves in the firictest sense of the word; for they pilfered nothing from us, but what they knew could be converted to the purposes of private utility, and had a real value according to their estimation of things. And it was lucky for us, that nothing was thought valuable by them, but the fingle articles of our metals. Linen, and fuch like things, were perfectly fecure from their depredations; and we could fafely leave them hanging out ashore all night, without watching. The fame principle which prompted our Nootka friends to pilfer from us, it was natural to suppose, would produce a similar conduct in their intercourse with each other. And, accordingly, we had abundant reason to believe, that stealing is much practifed amongst them; and that it chiefly gives rife to their quarrels; of which we faw more than one inflance, ban i aliverscho zaw it detalian pe coll cartisi van

thubing and the characteristic contract of their retaineds

ederd, igny bind of my which grade that the there to a there sould reful the semigration to that it, who ever, an opposite above offered, at the sandaintiments of the South Sea Mande, as appears them are account in the second of the South Sea Sou

could lay their stridy apan, surbout ever coalitering, whe-

svirous frederich a gree en

ther is could be of ule to them of the The merchy, o

CHAP.

STREET ALTERIAL DES

## CHAP. III.

Manner of building the Houses in Nootka Sound.—Inside of them described.—Furniture and Utensils.—Wooden Images.—Employments of the Men.—Of the Women.—Food, animal and vegetable.—Manner of preparing it.—Weapons.—Manufactures and mechanic Arts.—Carving and Painting.—Canoes.—Implements for sishing and bunting.—Iron Tools.—Manner of procuring that Metal.—Remarks on their Language, and a Specimen of it.—Astronomical and nautical Observations made in Nootka Sound.

of my Journal, feem to be the only inhabited parts of the Sound. The number of inhabitants in both might be pretty exactly computed from the canoes that were about the ships the second day after our arrival. They amounted to about a hundred; which, at a very moderate allowance, must, upon an average, have held sive persons each. But as there were scarcely any women, very old men, children, or youths amongst them at that time, I think it will rather be rating the number of the inhabitants of the two towns too low, if we suppose they could be less than four times the number of our visiters; that is, two thousand in the whole.

The village at the entrance of the Sound stands on the side of a rising ground, which has a pretty steep ascent Vol. II.

1778. April.

from the beach to the verge of the wood, in which space it is situated.

The houses are disposed in three ranges or rows, rising gradually behind each other; the largest being that in front, and the others less; besides a few straggling, or single ones, at each end. These ranges are interrupted or disjoined at irregular diffances, by narrow paths, or lanes, that pass upward; but those which run in the direction of the houses, between the rows, are much broader. Though there be some appearance of regularity in this disposition, there is none in the fingle houses; for each of the divisions, made by the paths, may be confidered either as one house, or as many; there being no regular or complete feparation, either without or within, to diffinguish them by. They are built of very long and broad planks \*, resting upon the edges of each other, fastened or tied by withes of pine bark, here and there; and have only flender pofts, or rather poles, at confiderable distances, on the outside, to which they also are tied; but within are some larger polesplaced aslant. The height of the fides and ends of these habitations, is feven or eight feet; but the back part is a little higher, by which means the planks, that compose the roof, flant forward, and are laid on loofe, fo as to be moved about; either to be put close, to exclude the rain; or, in fair weather, to be separated, to let in the light, and carry out the fmoke. They are, however, upon the whole, miferable dwellings, and conftructed with little care or ingenuity. For, though the fide-planks be made to fit pretty closely in

<sup>\*</sup> The habitations of the natives, more to the North upon this coast, where Behring's people landed in 1741, seem to resemble those of Nootka. Muller describes them thus: "Ces cabanes étoient de bois revetu de planches bien unies, & même enthe chantrées en quelques endroits." Muller, Decouvertes, p. 255.

fome places, in others they are quite open; and there are no regular doors into them; the only way of entrance being wither by a hole, where the unequal length of the planks has accidentally left an opening; or, in some cases, the planks are made to pass a little beyond each other, or overlap, about two feet asunder; and the entrance is in this space. There are also holes, or windows, in the sides of the houses to look out at; but without any regularity of shape or disposition; and these have bits of mat hung before them, to prevent the rain getting in.

On the infide, one may frequently fee from one end to the other of these ranges of building without interruption. For though, in general, there be the rudiments, or rather veftiges, of feparations on each fide, for the accommodation of different families, they are fuch as do not intercept the fight; and often confift of no more than pieces of plank, running from the fide toward the middle of the house; so that, if they were complete, the whole might be compared to a long stable, with a double range of stalls, and a broad paffage in the middle. Close to the sides, in each of these parts, is a little bench of boards, raifed five or fix inches higher than the rest of the floor, and covered with mats, on which the family fit and fleep. These benches are commonly feven or eight feet long, and four or five broad. In the middle of the floor, between them, is the fire-place, which has neither hearth nor chimney. In one house, which was in the end of a middle range, almost quite separated from the rest by a high close partition, and the most regular, as to defign, of any that I faw, there were four of these benches; each of which held a fingle family, at a corner, but without any feparation by boards; and the middle part of the house appeared common to them all.

Their furniture confifts chiefly of a great number of chefts and boxes of all fizes, which are generally piled upon each other, close to the fides or ends of the house; and contain their spare garments, skins, masks, and other things which they fet a value upon. Some of these are double, or one covers the other as a lid; others have a lid fastened with thongs; and some of the very large ones have a fquare hole, or fcuttle, cut in the upper part; by which the things are put in and taken out. They are often painted black, fludded with the teeth of different animals, or carved with a kind of freeze-work, and figures of birds or animals, as decorations. Their other domestic utenfilsare mostly square and oblong pails or buckets to hold water and other things; round wooden cups and bowls; and small shallow wooden troughs, about two feet long, out of which they eat their food; and baskets of twigs, bags of matting, &c. Their fishing implements, and other things also, lie or hang up in different parts of the house, but without the least order; so that the whole is a complete scene of confusion; and the only places that do not partake of this confusion are the sleeping-benches, that have nothing on them but the mats; which are also cleaner, or of a finer fort, than those they commonly have to sit on in their boats.

The nastiness and stench of their houses are, however, at least equal to the confusion. For, as they dry their fish within doors, they also gut them there, which, with their bones and fragments thrown down at meals, and the addition of other forts of filth, lie every where in heaps, and are, I believe, never carried away, till it becomes trouble-some, from their fize, to walk over them. In a word, their houses are as filthy as hog-sties; every thing in and about them stinking of fish, train-oil, and smoke.

8

But, amidst all the filth and confusion that are found in the houses, many of them are decorated with images. These are nothing more than the trunks of very large trees, four or five feet high, fet up fingly, or by pairs, at the upper end of the apartment, with the front carved into a human face; the arms and hands cut out upon the fides, and variously painted; fo that the whole is a truly monftrous figure. The general name of these images is Klumma; and the names of two particular ones, which flood abreast of each other, three or four feet afunder, in one of the houses, were Natchkoa and Matseeta. Mr. Webber's view of the inside of a Nootka house, in which these images are represented, will convey a more perfect idea of them than any description. A mat, by way of curtain, for the most part hung before them, which the natives were not willing, at all times, to remove; and when they did unveil them, they feemed to fpeak of them in a very mysterious manner. It should seem that they are, at times, accustomed to make offerings to them; if we can draw this inference from their defiring us, as we interpreted their figns, to give fomething to these images, when they drew afide the mats that covered them \*. It was natural. from

\* It should seem, that Mr. Webber was obliged to repeat his offerings pretty frequently, before he could be permitted to finish his drawing of these images. The following account is in his own words: " After having made a general view of their " habitations, I fought for an infide, which might furnish me with sufficient matter

to convey a perfect idea of the mode in which these people live. Such was soon

of found. While I was employed, a man approached me with a large knife in his

<sup>&</sup>quot; hand, feemingly displeased, when he observed that my eyes were fixed on two repre-

fentations of human figures, which were placed at one end of the apartment, carved on planks, of a gigantic proportion, and painted after their custom. However,

<sup>&</sup>quot;I took as little notice of him as possible, and proceeded; to prevent which, he soon

or provided himself with a mat, and placed it in such a manner as to hinder my having

<sup>46</sup> any longer a fight of them. Being pretty certain that I could have no future op-

of portunity to finish my drawing, and the object being too interesting to be omitted, « I con-

from these circumstances, for us to think that they were representatives of their gods, or symbols of some religious or superstitious object: and yet we had proofs of the little real estimation they were in; for with a small quantity of iron or brass, I could have purchased all the gods (if their images were such) in the place. I did not see one that was not offered to me; and I actually got two or three of the very smallest fort.

The chief employment of the men seems to be that of fishing, and killing land or sea animals, for the sustenance of their families; for we faw few of them doing any thing in the houses; whereas the women were occupied in manufacturing their flaxen or woollen garments, and in preparing the fardines for drying; which they also carry up from the beach in twig-baskets, after the men have brought them in their canoes. The women are also sent in the fmall canoes to gather muscles, and other shell-fish; and perhaps on fome other occasions; for they manage these with as much dexterity as the men; who, when in the canoes with them, feem to pay little attention to their fex, by offering to relieve them from the labour of the paddle; nor, indeed, do they treat them with any particular respect or tenderness in other situations. The young men appeared to be the most indolent or idle set in this community; for they were either fitting about, in fcattered companies, to balk

<sup>&</sup>quot;I considered that a little bribery might probably have some effect. Accordingly I

<sup>&</sup>quot; made an offer of a button from my coat, which, being of metal, I thought they

<sup>&</sup>quot;would be pleased with. This, instantly, produced the desired effect. For the mat

was removed, and I was left at liberty to proceed as before. Scarcely had I feated

myself, and made a beginning, when he returned and renewed his former practice,

<sup>&</sup>quot; continuing it till I had parted with every fingle button; and when he faw that he

<sup>&</sup>quot; had completely stripped me, I met with no farther obstruction."

themselves in the sun; or lay wallowing in the fand upon

the beach, like a number of hogs, for the same purpose, without any covering. But this difregard of decency was confined to the men. The women were always properly clothed, and behaved with the utmost propriety; justly deferving all commendation, for a bashfulness and modesty becoming their fex; but more meritorious in them, as the men feem to have no fense of shame. It is impossible, however, that we should have been able to observe the exact mode of their domestic life and employments, from a fingle visit (as the first was quite transitory) of a few hours. For it may be eafily supposed, that, on such an occasion, most of the labour of all the inhabitants of the village would ceafe upon our arrival, and an interruption be given even to the usual manner of appearing in their houses, during their more remiss or sociable hours, when left to themselves. We were much better enabled to form some judgment of their disposition, and, in some measure, even of their method of

living, from the frequent visits so many of them paid us at our ships, in their canoes; in which, it should seem, they spend a great deal of time, at least in the summer season. For we observed that they not only eat and sleep frequently in them, but strip off their clothes, and lay themselves along to bask in the sun, in the same manner as we had seen practised at their village. Their canoes of the larger fort, are, indeed, sufficiently spacious for that purpose, and perfectly dry; so that, under shelter of a skin, they are, except in rainy weather, much more comfortable habitations than

Though their food, strictly speaking, may be said to confist of every thing animal or vegetable that they can procure, the quantity of the latter bears an exceedingly small propor-

their houses.

tion

tion to that of the former. Their greatest reliance seems to be upon the fea, as affording fish, muscles, and smaller shell-fish, and sea-animals. Of the first, the principal are herrings and fardines; the two species of bream formerly mentioned; and fmall cod. But the herrings and fardines are not only eaten fresh, in their season, but likewise serve as flores, which, after being dried and fmoked, are preferved by being fewed up in mats, fo as to form large bales, three or four feet square. It seems that the herrings also fupply them with another grand resource for food; which is a vast quantity of roe, very curiously prepared. It is strewed upon, or, as it were, incrustated about, small branches of the Canadian pine. They also prepare it upon a long narrow fea-grafs, which grows plentifully upon the rocks, under water. This caviare, if it may be fo called. is kept in baskets or bags of mat, and used occasionally, being first dipped in water. It may be considered as the winter bread of these people, and has no disagreeable taste. They also eat the roe of some other fish, which, from the fize of its grains, must be very large; but it has a rancid tafte and fmell. It does not appear that they prepare any other fish in this manner, to preserve them for any length of time. For though they split and dry a few of the bream and chimara, which are pretty plentiful; they do not smoke them as the herrings and fardines.

The next article, on which they feem to depend for a large proportion of their food, is the large muscle; great abundance of which are found in the Sound. These are roasted in their shells, then stuck upon long wooden skewers, and taken off occasionally as wanted; being eat without any other preparation, though they often dip them in oil, as a sauce. The other marine productions, such as the smaller shell-

shell-sish, though they contribute to increase the general stock, are by no means to be looked upon as a standing or material article of their food, when compared to those just mentioned.

April.

Of the fea-animals, the most common that we saw in use amongst them, as food, is the porpoise; the fat or rind of which, as well as the flesh, they cut in large pieces, and having dried them, as they do the herrings, eat them without any farther preparation. They also prepare a fort of broth from this animal, in its fresh state, in a singular manner, putting pieces of it in a square wooden vessel or bucket. with water, and then throwing heated stones into it. This operation they repeat till they think the contents are fufficiently flewed or feethed. They put in the fresh, and take out the other stones, with a cleft stick, which serves as tongs; the veffel being always placed near the fire, for that purpose \*. This is a pretty common dish amongst them: and, from its appearance, feems to be firong, nourish-The oil which they procure from these ing food. and other fea-animals, is also used by them in great quantities; both fupping it alone, with a large fcoop or fpoon, made of horn; or mixing it with other food, as fauce.

It may also be presumed that they feed upon other sea-animals, such as seals, sea-otters, and whales; not only from the skins of the two first being frequent amongst them, but from the great number of implements, of all forts, intended to destroy these different animals;

<sup>\*</sup> This operation is represented by Mr. Webber, in his drawing of the infide of a Nootka house.

which clearly points out their dependance upon them; though perhaps they do not catch them in great plenty at all feafons; which feemed to be the cafe while we lay there, as no great number of fresh skins, or pieces of the sless, were feen.

The fame might, perhaps, be faid of the land-animals, which, though doubtless the natives sometimes kill them, appeared to be scarce at this time; as we did not see a single piece of the sless belonging to any of them; and though their skins be in tolerable plenty, it is probable that many of these are procured by traffic from other tribes. Upon the whole, it seems plain, from a variety of circumstances, that these people procure almost all their animal food from the sea, if we except a few birds, of which the gulls or sea-fowl, which they shoot with their arrows, are the most material.

As the Canadian pine-branches and fea-grass, on which the fish roe is strewed, may be considered as their only winter-vegetables; so, as the spring advances, they make use of several others as they come in season. The most common of these, which we observed, were two forts of liliaceous roots, one simply tunicated, the other granulated upon its surface, called mahkatte and koohquoppa, which have a mild sweetish taste, and are mucilaginous, and eaten raw. The next, which they have in great quantities, is a root called abeita, resembling, in taste, our liquorice; and another fern root, whose leaves were not yet disclosed. They also eat, raw, another small, sweetish, insipid root, about the thickness of sarsaparilla; but we were ignorant of the plant to which it belongs; and also of another root, which is very large and palmated, which we saw them dig up near

the village, and afterward eat it. It is also probable that, as the season advances, they have many others, which we did not see. For though there be no appearance of cultivation amongst them, there are great quantities of alder, gooseberry and currant bushes, whose fruits they may eat in their natural state, as we have seen them eat the leaves of the last, and of the lilies, just as they were plucked from the plant. It must, however, be observed, that one of the conditions which they seem to require, in all food, is, that it should be of the bland or less acrid kind; for they would not eat the leek or garlic, though they brought vast quantities to fell, when they understood we were fond of it. Indeed, they seemed to have no relish for any of our food; and when offered spirituous liquors, they rejected them as something unnatural and disgusting to the palate.

Though they fometimes eat fmall marine-animals, in their fresh state, raw, it is their common practice to roast or broil their food; for they are quite ignorant of our method of boiling; unless we allow that of preparing their porpoise broth is such; and, indeed, their vessels being all of wood, are quite insufficient for this purpose.

Their manner of eating is exactly confonant to the naftinefs of their houses and persons; for the troughs and platters, in which they put their food, appear never to have
been washed from the time they were first made, and the
dirty remains of a former meal are only sweeped away by
the succeeding one. They also tear every thing solid, or
tough, to pieces, with their hands and teeth; for though
they make use of their knives to cut off the larger portions,
they have not, as yet, thought of reducing these to smaller
pieces and mouthfuls, by the same means, though obvi-

ously more convenient and cleanly. But they seem to have no idea of cleanliness; for they eat the roots which they dig from the ground, without so much as shaking off the soil that adheres to them.

We are uncertain if they have any fet time for meals; for we have feen them eat at all hours, in their canoes. And yet, from feeing feveral messes of the porpoise broth preparing toward noon, when we visited the village, I should suspect that they make a principal meal about that time.

Their weapons are bows and arrows, slings, spears, short truncheons of bone, somewhat like the patos patos of New Zealand, and a small pick-axe, not unlike the common American tomahawk. The spear has generally a long point, made of bone. Some of the arrows are pointed with iron; but most commonly their points were of indented bone. The tomahawk is a stone, six or eight inches long, pointed at one end, and the other end sixed into a handle of wood. This handle resembles the head and neck of the human sigure; and the stone is sixed in the mouth, so as to represent an enormously large tongue. To make the resemblance still stronger, human hair is also sixed to it. This weapon they call taaweesh, or tsuskeeah. They have another stone weapon called seeaik, nine inches or a foot long, with a square point.

From the number of stone weapons, and others, we might almost conclude, that it is their custom to engage in close sight; and we had too convincing proofs that their wars are both frequent and bloody, from the wast number of human sculls which they brought to fell.

Their

Their manufactures, and mechanic arts, are far more extenfive and ingenious, whether we regard the defign, or the execution, than could have been expected from the natural disposition of the people, and the little progress that civilization has made amongst them in other respects. The flaxen and woollen garments, with which they cover themselves, must necessarily engage their first care; and are the most material of those that can be ranked under the head of manufactures. The former of these are made of the bark of a pine-tree, beat into a hempen state. It is not spun, but, after being properly prepared, is spread upon a slick, which is fastened across to two others that stand upright. It is difposed in such a manner, that the manufacturer, who sits on her hams at this fimple machine, knots it across with small plaited threads, at the distance of half an inch from each other. Though, by this method, it be not fo close or firm as cloth that is woven, the bunches between the knots make it fufficiently impervious to the air, by filling the interflices; and it has the additional advantage of being fofter and more pliable. The woollen garments, though probably manufactured in the same manner, have the strongest resemblance to woven cloth. But the various figures which are very artificially inferted in them, destroy the supposition of their being wrought in a loom; it being extremely unlikely, that these people should be so dexterous as to be able to finish fuch a complex work, unless immediately by their hands. They are of different degrees of fineness; some resembling our coarfest rugs or blankets; and others almost equal to our finest forts, or even softer, and certainly warmer. The wool, of which they are made, feems to be taken from different animals, as the fox and brown lynx; the last of which is by far the finest fort; and, in its natural state, differs

little from the colour of our coarser wools; but the hair, with which the animal is also covered, being intermixed, its appearance, when wrought, is somewhat different. The ornamental parts or figures in these garments, which are disposed with great taste, are commonly of a different colour, being dyed, chiefly, either of a deep brown, or of a yellow; the last of which, when it is new, equals the best in our carpets as to brightness.

To their taste or design in working figures upon their garments, corresponds their fondness for carving, in every thing they make of wood. Nothing is without a kind of freeze-work, or the figure of fome animal upon it; but the most general representation is that of the human face, which is often cut out upon birds, and the other monstrous figures mentioned before; and even upon their stone and their bone weapons. The general defign of all these things is perfectly fufficient to convey a knowledge of the object they are intended to represent; but the carving is not executed with the nicety that a dexterous artist would bestow even upon an indifferent defign. The fame, however, cannot be faid of many of the human masks and heads; where they shew themselves to be ingenious sculptors. They not only preserve, with great exactness, the general character of their own faces, but finish the more minute parts, with a degree of accuracy in proportion, and neatness in execution. The strong propensity of this people to works of this fort, is remarkable, in a vast variety of particulars. Small whole human figures; representations of birds, fish, and land and fea animals; models of their household utenfils and of their canoes, were found amongst them in great abundance.

The imitative arts being nearly allied, no wonder that, to their skill in working figures in their garments, and carving them in wood, they should add that of drawing them in colours. We have sometimes seen the whole process of their whale-sishery painted on the caps they wear. This, though rudely executed, serves, at least, to shew, that though there be no appearance of the knowledge of letters amongst them, they have some notion of a method of commemorating and representing actions, in a lasting way, independently of what may be recorded in their songs and traditions. They have also other figures painted on some of their things; but it is doubtful if they ought to be considered as symbols, that have certain established significations, or only the mere creation of fancy and caprice.

Their canoes are of a simple structure; but, to appearance, well calculated for every useful purpose. Even the largest, which carry twenty people or more, are formed of one tree. Many of them are forty feet long, feven broad, and about three deep. From the middle, toward each end, they become gradually narrower, the after-part, or stern, ending abruptly or perpendicularly, with a fmall knob on the top; but the fore-part is lengthened out, ftretching forward and upward, ending in a notched point or prow, confiderably higher than the fides of the canoe, which run nearly in a flraight line. For the most part, they are without any ornament; but some have a little carving, and are decorated by fetting feals' teeth on the furface, like fluds; as is the practice on their masks and weapons. A few have, likewise, a kind of additional head or prow, like a large cut-water, which is painted with the figure of fome animal. They have no feats, nor any other supporters, on the infide, than feveral round flicks, little thicker than a cane, placed across,

at mid depth. They are very light, and their breadth and flatness enable them to swim firmly, without an out-rigger, which none of them have; a remarkable distinction between the navigation of all the American nations, and that of the Southern parts of the East Indies, and the Islands in the Pacific Ocean. Their paddles are small and light; the shape, in some measure, resembling that of a large leaf, pointed at the bottom, broadest in the middle, and gradually losing itself in the shaft, the whole being about five feet long. They have acquired great dexterity in managing these paddles, by constant use; for fails are no part of their art of navigation.

Their implements for fishing and hunting, which are both ingeniously contrived, and well made, are nets, hooks and lines, harpoons, gigs, and an inftrument like an oar. This last is about twenty feet long, four or five inches broad, and about half an inch thick. Each edge, for about two-thirds of its length (the other third being its handle), is fet with fharp bone-teeth, about two inches long. Herrings and fardines, and fuch other fmall fish as come in shoals, are attacked with this instrument; which is struck into the shoal, and the fish are caught either upon, or between the teeth. Their hooks are made of bone and wood. and rather inartificially; but the harpoon, with which they ftrike the whales and leffer fea animals, shews a great reach of contrivance. It is composed of a piece of bone, cut into two barbs, in which is fixed, the oval blade of a large muscle shell, in which is the point of the instrument. this is fastened about two or three fathoms of rope; and to throw this harpoon, they use a shaft of about twelve or fifteen feet long, to which the line or rope is made fast; and to one end of which the harpoon is fixed, fo as to feparate from from the shaft, and leave it floating upon the water as a buoy, when the animal darts away with the harpoon.

1778. April.

We can fay nothing as to the manner of their catching or killing land animals, unless we may suppose that they shoot the smaller forts with their arrows, and engage bears, or wolves and foxes, with their spears. They have, indeed, several nets, which are probably applied to that purpose \*; as they frequently throw them over their heads, to shew their use, when they brought them to us for sale. They also, sometimes, decoy animals, by covering themselves with a skin, and running about upon all sours, which they do very nimbly, as appeared from the specimens of their skill, which they exhibited to us, making a kind of noise or neighing at the same time; and, on these occasions, the masks, or carved heads, as well as the real dried heads, of the different animals, are put on.

As to the materials, of which they make their various articles, it is to be observed, that every thing of the rope kind, is formed either from thongs of skins, and sinews of animals; or from the same flaxen substance of which their mantles are manufactured. The sinews often appeared to be of such a length, that it might be presumed they could be of no other animal than the whale. And the same may be said of the bones of which they make their weapons already mentioned; such as their bark-beating instruments, the points of their spears, and the barbs of their harpoons.

Their great dexterity in works of wood, may, in some measure, be ascribed to the assistance they receive from iron

<sup>\*</sup> One of the methods of catching the sea-otter, when ashore, in Kamtschatka, is with nets. See Cox's Russian Discoveries, p. 13.

tools. For, as far as we know, they use no other; at least, we faw only one chiffel of bone. And though, originally, their tools must have been of different materials, it is not improbable that many of their improvements have been made fince they acquired a knowledge of that metal, which now is univerfally used in their various wooden works. The chiffel and the knife, are the only forms, as far as we faw, that iron affumes amongst them. The chiffel is a long flat piece, fitted into a handle of wood. A stone serves for a mallet, and a piece of fish-skin for a polisher. I have feen some of these chissels that were eight or ten inches long, and three or four inches broad; but, in general, they were fmaller. The knives are of various fizes; fome very large; and their blades are crooked, fomewhat like our pruningknife; but the edge is on the back or convex part. Most of them that we faw were about the breadth and thickness of an iron hoop; and their fingular form marks that they are not of European make. Probably, they are imitations of their own original instruments, used for the same purposes. They sharpen these iron tools upon a coarse slate whetstone; and likewise keep the whole instrument conflantly bright.

Iron, which they call feekemaile, (which name they also give to tin, and all white metals) being familiar to these people, it was very natural for us to speculate about the mode of its being conveyed to them. Upon our arrival in the Sound, they immediately discovered a knowledge of traffic, and an inclination for it; and we were convinced afterward, that they had not received this knowledge from a cursory interview with any strangers; but, from their method, it seemed to be an established practice, of which they were fond, and in which they were also well skilled. With whom they carry

on this traffic, may perhaps admit of fome doubt. For though we found amongst them things doubtless of European manufacture, or at least derived from some civilized nation, fuch as iron and brafs, it, by no means, appears that they receive them immediately from these nations. For we never observed the least fign of their having seen ships like ours before, nor of their having traded with fuch people. Many circumstances serve to prove this almost beyond a doubt. They were earnest in their inquiries, by figns, on our arrival, if we meant to fettle amongst them; and if we came as friends: fignifying, at the fame time, that they gave the wood and water freely, from friendship. This not only proves, that they confidered the place as entirely their property, without fearing any fuperiority; but the inquiry would have been an unnatural one, on a supposition that any ships had been here before; had trafficked, and supplied themselves with wood and water; and had then departed; for, in that case, they might reasonably expect we would do the fame. They, indeed, expressed no marks of furprize at feeing our ships. But this, as I observed before. may be imputed to their natural indolence of temper, and want of curiofity. Nor were they even flartled at the report of a musquet; till, one day, upon their endeavouring to make us fenfible, that their arrows and spears could not penetrate the hide-dresses, one of our gentlemen shot a musquet ball through one of them, folded fix times. At this they were fo much staggered, that they plainly discovered their ignorance of the effect of fire-arms. This was very often confirmed afterward, when we used them at their village, and other places, to fhoot birds, the manner of which plainly confounded them; and our explanations of the use Uu 2



of shot and ball, were received with the most significant marks of their having no previous ideas on this matter.

Some account of a Spanish voyage to this coast, in 1774, or 1775, had reached England before I failed; but the foregoing circumstances sufficiently prove, that these ships had not been at Nootka \*. Besides this, it was evident that iron was too common here; was in too many hands; and the uses of it were too well known, for them to have had the first knowledge of it so very lately; or, indeed, at any earlier period, by an accidental fupply from a ship. Doubtless, from the general use they make of this metal, it may be supposed to come from some constant source, by way of traffic, and that not of a very late date; for they are as dexterous in using their tools as the longest practice can make them. The most probable way, therefore, by which we can suppose that they get their iron, is by trading for it with other Indian tribes, who either have immediate communication with European fettlements upon that continent, or receive it, perhaps, through feveral intermediate nations. The fame might be faid of the brafs and copper found amongst them.

Whether these things be introduced by way of Hudson's Bay and Canada, from the Indians, who deal with our traders, and so successively across from one tribe to the other; or whether they be brought from the North Western parts of Mexico, in the same manner; perhaps cannot be easily

determined.

<sup>\*</sup> We now know that Captain Cook's conjecture was well founded. It appears, from the Journal of this Voyage, already referred to, that the Spaniards had intercourse with the natives of this coast, only in three places, in latitude 41° 7'; in latitude 47° 21'; and in latitude 57° 18'. So that they were not within two degrees of Nootka; and it is most probable, that the people there never heard of these Spanish ships.

determined. But it should feem, that not only the rude materials, but some articles in their manufactured state, find their way hither. The brass ornaments for noses, in particular, are fo neatly made, that I am doubtful whether the Indians are capable of fabricating them. The materials certainly are European; as no American tribes have been found, who knew the method of making brass; though copper has been commonly met with, and, from its foftness, might be fashioned into any shape, and also polished. If our traders to Hudson's Bay and Canada do not use such articles in their traffic with the natives, they must have been introduced at Nootka from the quarter of Mexico, from whence, no doubt, the two filver table-spoons, met with here, were originally derived. It is most probable, however, that the Spaniards are not fuch eager traders, nor have formed fuch extensive connections with the tribes North of Mexico. as to supply them with quantities of iron, from which they can fpare fo much to the people here \*.

Of the political and religious inflitutions chablished amongst them, it cannot be supposed that we should learn much. This we could observe, that there are such men as Chiefs, who are distinguished by the name or title of Ac-week, and to whom the others are, in some measure, subordinate. But, I should guess, the authority of each of these great men extends no farther than the family to which he

<sup>\*</sup> Though the two filver table-spoons, found at Nootka Sound, most probably came from the Spaniards in the South, there seems to be sufficient grounds for believing that the regular supply of iron comes from a different quarter. It is remarkable, that the Spaniards, in 1775, found at Puerto de la Trinidad, in latitude 41° 7', arrows pointed with copper or iron, which they understood were procured from the North. Mr. Daines Barrington, in a note at this part of the Spanish Journal, p. 20. says, "I should conceive that the copper and iron, here mentioned, must have originally been bartered at our forts in Hudson's Bay."

belongs, and who own him as their head. These Acweeks were not always elderly men; from which I concluded that this title came to them by inheritance.

I faw nothing that could give the least infight into their notions of religion, besides the figures before mentioned, called by them Klumma. Most probably these were idols; but as they frequently mentioned the word acweek, when they spoke of them, we may, perhaps, be authorized to suppose that they are the images of some of their ancestors, whom they venerate as divinities. But all this is mere conjecture; for we saw no act of religious homage paid to them; nor could we gain any information, as we had learned little more of their language, than to ask the names of things, without being able to hold any conversation with the natives, that might instruct us as to their institutions or traditions.

In drawing up the preceding account of the people of this Sound, I have occasionally blended Mr. Anderson's obfervations with my own; but I owe every thing to him that relates to their language; and the following remarks are in his own words.

"Their language is, by no means, harsh or disagreeable, farther than proceeds from their using the k and b with more force, or pronouncing them with less softness than we do; and, upon the whole, it abounds rather with what we may call labial and dental, than with guttural sounds. The simple sounds which we have not heard them use, and which, consequently, may be reckoned rare, or wanting in their language, are those represented by the letters b, d, f, g, r, and v. But, on the other hand, they have one, which is very frequent, and not used by us. It is formed, in a particular

particular manner, by clashing the tongue partly against the roof of the mouth, with considerable force; and may be compared to a very coarse or harsh method of lisping. It is difficult to represent this sound by any composition of our letters, unless, somehow, from lfzthl. This is one of their most usual terminations, though we sometimes sound it in the beginning of words. The next most general termination is composed of tl; and many words end with z and fs. A specimen or two, of each of these, is here put down:

Opulfzthl, The fun.
Onulfzthl, The moon.

Kahsheetl, Dead.

Teeshcheetl, To throw a stone.

Kooomitz, A human fcull.

Quahmis, Fish roe.

They feem to take fo great a latitude in their mode of fpeaking, that I have fometimes observed four or five different terminations of the same word. This is a circumstance very puzzling at first to a stranger, and marks a great imperfection in their language.

As to the composition of it, we can say very little; having been scarcely able to distinguish the several parts of speech. It can only be inferred, from their method of speaking, which is very slow and distinct, that it has sew prepositions or conjunctions; and, as far as we could discover, is destitute of even a single interjection, to express admiration or surprize. From its having sew conjunctions, it may be conceived, that these being thought unnecessary, as being understood, each single word, with them, will also express a great deal, or comprehend several simple ideas; which seems to be the case. But, for the same reason, the lan-

9 TO VV

guage will be defective in other respects; not having words to distinguish or express differences which really exist, and hence not sufficiently copious. This was observed to be the case, in many instances, particularly with respect to the names of animals. The relation or affinity it may bear to other languages, either on this, or on the Asiatic continent, I have not been able sufficiently to trace, for want of proper specimens to compare it with, except those of the Esquimaux, and Indians about Hudson's Bay; to neither of which it bears the least resemblance. On the other hand, from the few Mexican words I have been able to procure, there is the most obvious agreement, in the very frequent terminations of the words in l, tl, or z, throughout the language \*."

The large vocabulary of the Nootka language, collected by Mr. Anderson, shall be reserved for another place †, as its insertion here would too much interrupt our narration. At present, I only select their numerals, for the satisfaction of such of our readers as love to compare those of different nations, in different parts of the world:

Tsawack,	One.
Akkla,	Two.
Katsitsa,	Three.
Mo, or moo,	Four.
Sochah,	Five.
Nofpo,	Six.
Atslepoo,	Seven.
Atlaquolthl,	Eight.
Tsawaquulthl,	Nine.
Haeeoo,	Ten.

<sup>\*</sup> May we not, in confirmation of Mr. Anderson's remark, observe, that Opulfath, the Nootka name of the Sun; and Vitziputzli, the name of the Mexican Divinity, have no very distant affinity in sound?

abet imperfection in the

<sup>†</sup> It will be found at the end of the third volume,

Were I to affix a name to the people of Nootka, as a distinct nation, I would call them Wakashians; from the word wakash, which was very frequently in their mouths. It seemed to express applause, approbation, and friendship. For when they appeared to be fatisfied, or well pleased with any thing they saw, or any incident that happened, they would, with one voice, call out wakash! wakash! I shall take my leave of them, with remarking, that, differing so essentially as they certainly do, in their persons, their customs, and language, from the inhabitants of the islands in the Pacific Ocean, we cannot suppose their respective progenitors to have been united in the same tribe, or to have had any intimate connection, when they emigrated from their original settlements, into the places where we now find their descendants.

My account of the transactions in Nootka Sound would be imperfect, without adding the astronomical and nautical observations made by us, while the ships were in that station.

The latitude of the obfervatory by -  $\begin{cases}
Sun - 49^{\circ} 36' 1'', 15''' \\
Stars
\end{cases}$ South 49° 36' 8", 36"' North 49° 36' 10", 30"''

The mean of these means - 49° 36′ 6″, 47′″North.

Longitude.

The longitude, by lunar obfervations

Twenty fets taken on the 233° 26′ 18″, 7‴

Ninety-three taken at the obfervatory - 233° 18′ 6″, 6‴

Twenty-four taken on the 1233° 7′ 16″, 7‴

Ift, 2d, and 3d of May 233° 7′ 16″, 7‴

The mean of these means - 233° 17′ 14″, o‴ East.

Vol. II. X x But

But by reducing each fet taken before we arrived in the Sound, and after we left it, by the time-keeper, and adding them up with those made on the spot, the mean of the 137 fets will be

>233° 17′ 30″, 5″

Longitude by the Greenwich rate - 235° 46′ 51″, o″ time-keeper Ulietea rate - 233° 59′ 24″, o‴

From the refults of the last sisteen days observations of equal altitudes of the Sun, the daily rate of the time-keeper was losing, on mean time, 7"; and on the 16th of April, she was too slow for mean time, by 16h om 58", 45. There was found an irregularity in her rate, greater than at any time before. It was thought proper to reject the first five days, as the rate in them differed so much from that of the sisteen following; and even in these, each day differed from another more than usual.

# Variation of the Compass.

April 4th. {A. M. } Observatory, { 15° 57′ 48½" } 15° 49′ 25″ East.

5th. {A. M. } On board the ship, 17th. {P. M. } Mean of four needles { 19° 50′ 49″ 19° 44′ 37½" } 19° 44′ 37½"

The variation found on board the ship, ought to be taken for the true one; not only as it agreed with what we observed at sea; but because it was found, that there was something ashore that had a considerable effect upon the compasses; in some places more than others. At one spot, on the West point of the Sound, the needle was attracted 113 points from its proper direction.

## Inclination of the dipping Needle.

April.

April 5th. On board with ba- {Marked } End North {71° 26′ 22½" }71° 40" 22½" and dipping {71° 54′ 22½" }71° 40" 22½"
The same needle at { Marked } End North { 72° 3′ 45" } 70° 0′ 0″ the observatory { Unmarked } and dipping { 71° 56′ 15" } 70° 0′ 0″
18th. Ditto { Marked } End North { 71° 58′ 20″ } 72° 7′ 15″
5th. Spare needle at Marked End North 572° 32′ 30″ the obervatory Unmarked and dipping 73° 6′ 0″ }72° 49′ 15″
18th. Ditto { Marked Unmarked } End North { 72° 55′ 0″ } 73° 11′ 45″
22d. Spare needle on { Marked } End North { 73° 28′ 38″ } 73° 11′ 0″ board { Unmarked } and dipping { 72° 53′ 30″ } 73° 11′ 0″
Hence the mean dip, with both needles, on shore, was - 72° 32′ 3½″ On board 72° 25′ 41½″

This is as near as can be expected; and shews, that whatever it was that affected the compasses, whether on board or ashore, it had no effect upon the dipping needles.

#### Tides.

It is high-water on the days of the new and full moon, at 12<sup>th</sup> 20<sup>th</sup>. The perpendicular rife and fall, eight feet nine inches; which is to be understood of the day-tides, and those which happen two or three days after the full and new moon. The night tides, at this time, rise near two feet higher. This was very conspicuous during the spring-tide of the full moon, which happened soon after our arrival; and it was obvious, that it would be the same in those of the new moon, though we did not remain here long enough to see the whole of its effect.

Some circumftances, that occurred daily, relating to this, deferve particular notice. In the cove where we got wood

X x 2 and

and water, was a great deal of drift-wood thrown ashore; a part of which we had to remove, to come at the water. It often happened, that large pieces or trees, which we had removed in the day, out of the reach of the then high-water, were found, the next morning, floated again in our way; and all our spouts, for conveying down the water, thrown out of their places, which were immoveable during the day tides. We also found, that wood, which we had split up for fuel, and had deposited beyond the reach of the day tide, floated away during the night. Some of these circumstances happened every night or morning, for three or four days in the height of the spring-tides; during which time we were obliged to attend every morning tide, to remove the large logs out of the way of watering.

I cannot fay, whether the flood-tide falls into the Sound from the North West, South West, or South East. I think it does not come from the last quarter; but this is only conjecture, founded upon the following observations: The South East gales, which we had in the Sound, were so far from increasing the rise of the tide, that they rather diminished it; which would hardly have happened, if the flood and wind had been in the same direction.

### CHAP. IV.

A Storm, after Sailing from Nootka Sound. - Resolution Springs a Leak. - Pretended Strait of Admiral de Fonte passed unexamined - Progress along the Coast of America.—Behring's Bay.—Kaye's Island.—Account of it. -The Ships come to an Anchor. -Vifited by the Natives .- Their Behaviour .- Fondness for Beads and Iron. - Attempt to plunder the Discovery. - Resolution's Leak Stopped .- Progress up the Sound .- Messrs. Gore and Roberts Sent to examine its Extent .- Reasons against a Passage to the North through it.—The Ships proceed down it, to the open Sea.

TAVING put to sea, on the evening of the 26th, as before related, with strong signs of an approaching florm; these figns did not deceive us. We were hardly out of the Sound, before the wind, in an instant, shifted from North East to South East by East, and increased to a strong gale, with fqualls and rain, and fo dark a fky, that we could not fee the length of the ship. Being apprehensive, from the experience I had fince our arrival on this coaft, of the wind veering more to the South, which would put us in danger of a lee-shore, we got the tacks on board, and firetched off to the South West, under all the fail the ships could bear. Fortunately, the wind veered no farther Southerly, than South Eaft; fo that at day-light the next morning, Monday 27. we were quite clear of the coaft.

1778. April. Sunday 26.

The Difcovery being at some distance astern, I brought to, till she came up, and then bore away, steering North West; in which direction I supposed the coast to lie. The wind was at South East, blew very hard, and in fqualls, with thick hazy weather. At half past one in the afternoon, it blew a perfect hurricane; fo that I judged it highly dangerous to run any longer before it, and, therefore, brought the ships to, with their heads to the Southward, under the forefails and mizen-flayfails. At this time, the Refolution forung a leak, which, at first, alarmed us not a little. It was found to be under the flarboard buttock: where, from the bread-room, we could both hear and fee the water rush in; and, as we then thought, two feet under water. But in this we were happily mistaken; for it was afterward found to be even with the water-line, if not above it, when the ship was upright. It was no sooner discovered, than the fish-room was found to be full of water, and the casks in it asloat; but this was, in a great measure, owing to the water not finding its way to the pumps through the coals that lay in the bottom of the room. For after the water was baled out, which employed us till midnight, and had found its way directly from the leak to the pumps, it appeared that one pump kept it under, which gave us no fmall fatisfaction. In the evening, the wind veered to the South, and its fury, in some degree, ceased. On this, we fet the main-fail, and two topfails clofe-reefed, and stretched to the Westward. But at eleven o'clock, the gale again increafed, and obliged us to take in the topfails, till five Tuefday 28. O'clock the next morning, when the ftorm began to abate; fo that we could bear to fet them again.

The weather now began to clear up; and, being able to fee feveral leagues round us, I fleered more to the Northward.

At noon, the latitude, by observation, was 50° 1'; longitude 229° 26'\*. I now steered North West by North, with a fresh gale at South South East, and fair weather. But at nine in the evening, it began again to blow hard, and in fqualls with rain. With fuch weather, and the wind between South South East and South West, I continued the fame course till the 30th, at four in the morning, when I Thursday 300 fleered North by West, in order to make the land. I regretted very much indeed that I could not do it fooner, for this obvious reason, that we were now passing the place where geographers + have placed the pretended firait of Admiral de Fonte. For my own part, I give no credit to fuch vague and improbable flories, that carry their own confutation along with them. Nevertheless, I was very defirous of keeping the American coast aboard, in order to clear up this point beyond dispute. But it would have been highly imprudent in me, to have engaged with the land in weather fo exceedingly tempestuous, or to have lost the advantage of a fair wind, by waiting for better weather. This fame day at noon we were in the latitude of 53° 22', and in the longitude of 225° 14'.

1778. April.

The next morning, being the 1st of May, seeing nothing of the land, I fleered North Eafterly, with a fresh breeze at South South East and South, with squalls and showers of rain and hail. Our latitude at noon was 54° 43', and our longitude 224° 44'. At feven in the evening, being in the Iatitude of 55° 20', we got fight of the land, extending from

May. Friday I.

North

<sup>\*</sup> As in the remaining part of this Volume, the Latitude and Longitude are very frequently fet down; the former being invariably North, and the latter East, the conflant repetition of the two words, North and Eafl, has been omitted, to avoid unneceffary precision.

<sup>+</sup> See De Liste's Carte Générale des Decouvertes de l'Amiral de Fonte, &c. Paris, 1752; and many other Maps.

May.
Saturday 2.

North North East to East, or East by South, about twelve or fourteen leagues distant. An hour after, I steered North by West; and at four the next morning, the coast was seen from North by West to South East, the nearest part about six leagues distant \*.

At this time the Northern point of an inlet, or what appeared to be one, bore East by South. It lies in the latitude of 56°; and from it to the Northward, the coast seemed to be much broken, forming bays and harbours every two or three leagues; or else appearances much deceived us. At fix o'clock, drawing nearer the land, I fleered North West by North, this being the direction of the coaft; having a fresh gale at South East, with some showers of hail, snow and fleet. Between eleven and twelve o'clock, we paffed a group of small islands lying under the main land, in the latitude of 56° 48'; and off, or rather to the Northward of, the South point of a large bay. An arm of this bay, in the Northern part of it, feemed to extend in toward the North, behind a round elevated mountain that lies between it and the fea. This mountain I called Mount Edgecumbe; and the point of land that shoots out from it, Cape Edgecumbe. The latter lies in the latitude of 57° 3', and in the longitude of 224° 7'; and, at noon, it bore North 20° West, fix leagues distant.

<sup>\*</sup> This must be very near that part of the American coast, where Tscherikow anchored in 1741. For Muller places its latitude in 56°. Had this Russian navigator been so fortunate as to proceed a little farther Northward along the coast, he would have found, as we now learn from Captain Cook, bays, and harbours, and islands, where his ship might have been sheltered, and his people protected in landing. For the particulars of the missfortunes he met with here, two boats crews, which he sent ashore, having never returned, probably cut off by the natives, see Muller's Découvertes de Russes, p. 248. 254. The Spaniards, in 1775, found two good harbours on this part of the coast; that called Gualoupe, in latitude 57° 11', and the other, De los Remedios, in latitude 57° 18'.

The land, except in some places close to the sea, is all of a confiderable height, and hilly; but Mount Edgcumbe far out-tops all the other hills. It was wholly covered with fnow; as were also all the other elevated hills; but the lower ones, and the flatter spots, bordering upon the fea, were free from it, and covered with wood.

1778.

As we advanced to the North, we found the coast from Cape Edgcumbe to trend to North and North Eafterly for fix or feven leagues, and there form a large bay. In the entrance of that bay are some islands; for which reason I named it the Bay of Islands. It lies in the latitude of 57° 20' \*; and feemed to branch into feveral arms, one of which turned to the South, and may probably communicate with the bay on the East side of Cape Edgcumbe, and make the land of that Cape an island. At eight o'clock in the evening, the Cape bore South East half South; the Bay of Islands North 53° East; and another inlet, before which are also some islands, bore North 52° East, five leagues distant. I continued to fleer North North West, half West, and North West by West, as the coast trended, with a fine gale at North East, and clear weather.

At half an hour past four in the morning, on the 3d, Sunday 36 Mount Edgcumbe bore South 54° East; a large inlet, North 50° East, distant fix leagues; and the most advanced point of the land, to the North West, lying under a very high peaked mountain, which obtained the name of Mount Fair Weather, bore North 32° West. The inlet was named Cross Sound, as being first feen on that day, so marked in our calendar. It

<sup>\*</sup> It should seem, that in this very bay, the Spaniards, in 1775, found their port which they call De los Remedios. The latitude is exactly the same; and their Journal mentions its being protected by a long ridge of high islands. See Miscellanies by the Honourable Daines Barrington, p. 503, 504.

appeared to branch in several arms, the largest of which turned to the Northward. The South East point of this Sound is a high promontory, which obtained the name of Cross Cape. It lies in the latitude of 57° 57', and its longitude is 223° 21'. At noon it bore South East; and the point, under the peaked mountain, which was called Cape Fair Weather, North by West a quarter West, distant thirteen leagues. Our latitude at this time, was 58° 17', and our longitude 222° 14'; and we were distant from the shore three or four leagues. In this situation we found the variation of the compass to be from 24° 11' to 26° 11' East.

Monday 4.

Here the North East wind left us, and was fucceeded by light breezes from the North West, which lasted for several days. I flood to the South West, and West South West, till eight o'clock the next morning, when we tacked, and flood toward the shore. At noon, the latitude was 58° 22', and the longitude 220° 45'. Mount Fair Weather, the peaked mountain over the cape of the same name, bore North, 63° East; the shore under it twelve leagues distant. This mountain, which lies in the latitude of 58° 52', and in the longitude of 222°, and five leagues inland, is the highest of a chain, or rather a ridge, of mountains, that rife at the North West entrance of Cross Sound, and extend to the North West, in a parallel direction with the coaft. These mountains were wholly covered with fnow, from the highest fummit down to the fea-coaft; fome few places excepted, where we could perceive trees rifing, as it were, out of the fea; and which, therefore, we supposed, grew on low land, or on islands bordering upon the shore of the continent \*.

At

<sup>\*</sup> According to Muller, Beering fell in with the coast of North America, in latitude 58° 28'; and he describes its aspect thus: "L'aspett du pays étoit affrayant par

At five in the afternoon, our latitude being then 58° 53', and our longitude 220° 52'; the fummit of an elevated mountain appeared above the horizon, bearing North, 26° West; and, as was afterward found, forty leagues distant. We supposed it to be Beering's Mount St. Elias; and it stands by that name in our chart.

1778. May.

This day we faw feveral whales, feals, and porpoifes; many gulls, and feveral flocks of birds, which had a black ring about the head; the tip of the tail, and upper part of the wings with a black band; and the rest blueish above. and white below. We also faw a brownish duck, with a black or deep blue head and neck, fitting upon the water.

Having but light winds, with some calms, we advanced Wednes. 6. flowly; fo that, on the 6th at noon, we were only in the latitude of 59° 8', and in the longitude of 220° 19'. Mount Fair Weather bore South, 63° East, and Mount Elias North, 30° West; the nearest land about eight leagues distant. In the direction of North, 47° East from this station, there was the appearance of a bay, and an island off the South point of it, that was covered with wood. It is here where I suppose Commodore Beering to have anchored. The latitude, which is 59° 18', corresponds pretty well with the map of his voyage \*, and the longitude is 221° East. Behind the bay (which I shall distinguish by the name of Beering's Bay, in honour of its discoverer), or rather to the South of it, the chain of mountains before mentioned, is interrupted by a plain of a few leagues extent; beyond which the fight was unlimit-

<sup>&</sup>quot; fes hautes montagnes couvertes de niege." The chain, or ridge of mountains, covered with fnow, mentioned here by Captain Cook, in the same latitude, exactly agrees with what Beering met with. See Muller's Voyages et Decouvertes des Russes, p. 248-254.

<sup>\*</sup> Probably, Captain Cook means Muller's map, prefixed to his Hiftory of the Ruffian Discoveries.

Thurfday 7.

ed; fo that there is either a level country or water behind it. In the afternoon, having a few hours calm, I took this opportunity to found, and found feventy fathoms water over a muddy bottom. The calm was fucceeded by a light breeze from the North, with which we flood to the Westward; and at noon the next day, we were in the latitude of 59° 27', and the longitude of 219° 7'. In this fituation, Mount Fair Weather bore South, 70° East; Mount St. Elias, North, half West; the Westernmost land in fight, North, 52° West; and our distance from the shore four or five leagues; the depth of water being eighty-two fathoms over a muddy bottom. From this station we could see a bay (circular to appearance) under the high land, with low wood-land on each side of it.

Saturday 9.

We now found the coast to trend very much to the West, inclining hardly any thing to the North; and as we had the wind mostly from the Westward, and but little of it, our progress was slow. On the 9th at noon, the latitude was 59° 30′, and the longitude 217°. In this situation the nearest land was nine leagues distant; and Mount St. Elias bore North, 30° East, nineteen leagues distant. This mountain lies twelve leagues inland, in the latitude of 60° 27′, and in the longitude of 219°. It belongs to a ridge of exceedingly high mountains, that may be reckoned a continuation of the former; as they are only divided from them by the plain above mentioned. They extend as far to the West as the longitude of 217°; where, although they do not end, they lose much of their height, and become more broken and divided.

Sunday 10.

At noon on the 10th, our latitude was 59°51' and our longitude 215° 56', being no more than three leagues from the

coast of the continent, which extended from East half North, to North West half West, as far as the eye could reach. To the Westward of this last direction was an island that extended from North, 52° West, to South, 85° West, distant fix leagues. A point shoots out from the main toward the North East end of the island, bearing, at this time, North, 30° West, five or fix leagues distant. This point I named Cape Suckling. The point of the Cape is low; but within it, is a tolerably high hill, which is disjoined from the mountains by low land; fo that, at a diffance, the Cape looks like an island. On the North side of Cape Suckling is a bay that appeared to be of some extent, and to be covered from most winds. To this bay I had fome thoughts of going to flop our leak, as all our endeavours to do it at fea had proved ineffectual. With this view, I fleered for the Cape; but as we had only variable light breezes, we approached it flowly. However, before night, we were near enough to fee fome low land spitting out from the Cape to the North West, so as to cover the East part of the bay from the South wind. We alfo faw fome fmall islands in the bay, and elevated rocks between the Cape and the North East end of the island. But still there appeared to be a passage on both sides of these rocks; and I continued fleering for them all night, having from forty-three to twenty-seven fathoms water over a muddy bottom.

At four o'clock next morning, the wind, which had been Monday 11. mostly at North East, shifted to North. This being against us, I gave up the defign of going within the island, or into the bay, as neither could be done without loss of time. I therefore bore up for the West end of the island. The wind blew faint; and at ten o'clock it fell calm. Being not far from the island, I went in a boat, and landed upon it, with

a view

a view of feeing what lay on the other fide; but finding it farther to the hills than I expected, and the way being fleep and woody, I was obliged to drop the defign. At the foot of a tree, on a little eminence not far from the shore, I left a bottle, with a paper in it, on which were inscribed the names of the ships, and the date of our discovery. And along with it, I inclosed two filver twopenny pieces of his Majesty's coin, of the date 1772. These, with many others, were furnished me by the Reverend Dr. Kaye\*; and, as a mark of my esteem and regard for that gentleman, I named the island, after him, Kaye's Island. It is eleven or twelve leagues in length, in the direction of North East and South West; but its breadth is not above a league, or a league and a half, in any part of it. The South West point, which lies in the latitude of 50° 40', and the longitude of 216° 58', is very remarkable, being a naked rock, elevated confiderably above the land within it. There is also an elevated rock lying off it, which, from fome points of view, appears like a ruined castle. Toward the sea, the island terminates in a kind of bare floping cliffs, with a beach, only a few paces across to their foot, of large pebble stones, intermixed in some places with a brownish clayey fand, which the sea feems to deposit after rolling in, having been washed down from the higher parts, by the rivulets or torrents. The cliffs are composed of a blueish stone or rock, in a fost or mouldering flate, except in a few places. There are parts of the shore interrupted by finall vallies and gullies. In each of these, a rivulet or torrent rushes down with considerable impetuofity; though it may be supposed that they are only furnished from the snow, and last no longer than till it is all

<sup>\*</sup> Then Sub-almoner, and Chaplain to his Majesty, now Dean of Lincoln.

melted. These vallies are filled with pine-trees, which grow down close to the entrance, but only to about half way up the higher or middle part of the illand. The woody part also begins, every where, immediately above the cliffs, and is continued to the fame height with the former; fo that the island is covered, as it were, with a broad girdle of wood, spread upon its fide, included between the top of the cliffy shore, and the higher parts in the centre. The trees, however, are far from being of an uncommon growth; few appearing to be larger than one might grafp round with his arms, and about forty or fifty feet high; fo that the only purpose they could answer for shipping, would be to make top-gallant-masts, and other small things. How far we may judge of the fize of the trees which grow on the neighbouring continent, it may be difficult to determine. But it was observed, that none larger than those we faw growing, lay upon the beach amongst the drift wood. The pine-trees feemed all of one fort; and there was neither the Canadian pine, nor cypress to be seen. But there were a few which appeared to be the alder, that were but fmall, and had not yet shot forth their leaves. Upon the edges of the cliffs, and on fome floping ground, the furface was covered with a kind of turf, about half a foot thick: which feemed composed of the common moss; and the top, or upper part of the island had almost the same appearance as to colour; but whatever covered it feemed to be thicker. I found amongst the trees some currant and hawberry bushes; a small yellow-flowered violet; and the leaves of fome other plants not yet in flower, particularly one which Mr. Anderson supposed to be the heracleum of Linnæus, the fweet herb, which Steller, who attended Beering, imagined

the Americans here dress for food, in the same manner as the natives of Kamtschatka\*.

We faw, flying about the wood, a crow; two or three of the white-headed eagles mentioned at Nootka; and another fort full as large, which appeared also of the same colour, or blacker, and had only a white breaft. In the paffage from the ship to the shore, we saw a great many fowls sitting upon the water, or flying about in flocks or pairs; the chief of which were a few quebrantahuesses; divers; ducks, or large peterels; gulls; shags; and burres. The divers were of two forts; one very large, of a black colour, with a white breaft and belly; the other smaller, and with a longer and more pointed bill, which feemed to be the common guillemot. The ducks were also of two forts; one brownish, with a black or deep blue head and neck, and is perhaps the stone duck described by Steller. The others fly in larger flocks, but are smaller than these, and are of a dirty black colour. The gulls were of the common fort, and those which fly in flocks. The shags were large and black, with a white spot behind the wings as they flew; but probably only the larger water cormorant. There was also a fingle bird feen flying about, to appearance of the gull kind, of a fnowy white colour, with black along part of the upper fide of its wings. I owe all these remarks to Mr. Anderson. At the place where we landed, a fox came from the verge of the wood, and eyed us with very little emotion, walking leifurely without any figns of fear. He was of a reddish-yellow colour, like some of the skins we bought at Nootka, but not of a large fize. We also faw two or three little feals off shore; but no other animals or





birds; nor the least figns of inhabitants having ever been upon the island.

I returned on board at half past two in the afternoon; and, with a light breeze Eafterly, steered for the South West of the island, which we got round by eight o'clock, and then flood for the Westernmost land now in fight, which, at this time, bore North West half North. On the North West fide of the North East end of Kaye's Island, lies another island, stretching South East and North West about three leagues, to within the same distance of the North West boundary of the bay above mentioned, which is diffinguished by the name of Comptroller's Bay.

Next morning, at four o'clock, Kaye's Island was still in Tuesday 12; fight, bearing East a quarter South. At this time, we were about four or five leagues from the main; and the most Western part in fight bore North West half North. We had now a fresh gale at East South East; and as we advanced to the North West, we raised land more and more Westerly; and, at last, to the Southward of West; so that, at noon, when the latitude was 61° 11', and the longitude 213° 28'. the most advanced land bore from us South West by West half West. At the same time, the East point of a large inlet bore West North West, three leagues distant.

From Comptroller's Bay to this point, which I name Cape Hinchingbroke, the direction of the coast is nearly East and West. Beyond this, it seemed to incline to the Southward; a direction fo contrary to the modern charts founded upon the late Ruffian discoveries, that we had reason to expect that, by the inlet before us, we should find a passage to the North; and that the land to the West and South West was nothing but a group of islands. Add to this, that the wind VOL. II. was

was now at South East, and we were threatened with a fog and a storm; and I wanted to get into some place to stop the leak, before we encountered another gale. These reasons induced me to steer for the inlet, which we had no sooner reached, than the weather became so foggy, that we could not see a mile before us, and it became necessary to secure the ships in some place, to wait for a clearer sky. With this view, I hauled close under Cape Hinchingbroke, and anchored before a small cove, a little within the Cape, in eight fathoms water, a clayey bottom, and about a quarter of a mile from the shore.

The boats were then hoifted out, fome to found, and others to fish. The seine was drawn in the cove; but without succefs, for it was torn. At some short intervals, the fog cleared away, and gave us a fight of the lands around us. The Cape bore South by West half West, one league distant; the West point of the inlet South West by West, distant five leagues; and the land on that fide extended as far as West by North. Between this point and North West by West, we could fee no land; and what was in the last direction feemed to be at a great distance. The Westernmost point we had in fight on the North shore, bore North North West half West, two leagues diffant. Between this point, and the shore under which we were at anchor, is a bay about three leagues deep; on the South East side of which there are two or three coves, fuch as that before which we had anchored; and in the middle fome rocky islands.

of shooting some eatable birds. But he had hardly got to them, before about twenty natives made their appearance in two large canoes; on which he thought proper

to return to the ships, and they followed him. They would not venture along-fide, but kept at fome diffance, hollowing aloud, and alternately clasping and extending their arms: and, in a short time, began a kind of song exactly after the manner of those at Nootka. Their heads were also powdered with feathers. One man held out a white garment, which we interpreted as a fign of friendship; and another stood up in the canoe, quite naked, for almost a quarter of an hour. with his arms firetched out like a crofs, and motionless. The canoes were not conftructed of wood, as at King George's or Nootka Sound. The frame only, being flender laths, was of that fubflance; the outfide confifting of the fkins of feals, or of fuch like animals. Though we returned all their figns of friendship, and, by every expressive gesture, tried to encourage them to come along-fide, we could not prevail. Some of our people repeated feveral of the common words of the Nootka language, fuch as feekemaile, and mahook; but they did not feem to understand them. After receiving fome prefents, which were thrown to them, they retired toward that part of the shore from whence they came; giving us to understand by figns, that they would visit us again the next morning. Two of them, however, each in a small canoe, waited upon us in the night; probably with a defign to pilfer fomething, thinking we should be all afleep; for they retired as foon as they found themfelves difcovered.

During the night, the wind was at South South East, blowing hard and in fqualls, with rain, and very thick weather. At ten o'clock next morning, the wind became more Wednes. 13. moderate, and the weather being fomewhat clearer, we got under fail, in order to look out for fome fnug place, where

we might fearch for, and stop the leak; our present station being too much exposed for this purpose. At first, I proposed to have gone up the bay, before which we had anchored; but the clearness of the weather tempted me to steer to the Northward, farther up the great inlet, as being all in our way. As soon as we had passed the North West point of the bay above mentioned, we found the coast on that side to turn short to the Eastward. I did not follow it, but continued our course to the North, for a point of land which we saw in that direction.

The natives who vifited us the preceding evening, came off again in the morning, in five or fix canoes; but not till we were under fail; and although they followed us for fome time, they could not get up with us. Before two in the afternoon, the bad weather returned again, with fothick a haze, that we could fee no other land besides the point just mentioned, which we reached at half past four, and found it to be a fmall island, lying about two miles from the adjacent coaft, being a point of land, on the East fide of which we discovered a fine bay, or rather harbour. To this we plied up, under reefed topfails and courses. The wind blew firong at South East, and in excessively hard fqualls, with rain. At intervals, we could fee land in every direction; but in general the weather was fo foggy, that we could fee none but the shores of the bay into which we were plying. In paffing the island, the depth of water was twenty-fix fathoms, with a muddy bottom. Soon after, the depth increased to fixty and feventy fathoms, a rocky bottom; but in the entrance of the bay, the depth was from thirty to fix fathoms; the last very near the shore. At length, at eight o'clock, the violence of the fqualls obliged

the bay as I intended; but we thought ourselves fortunate that we had already sufficiently secured ourselves at this hour; for the night was exceedingly stormy.

1778. May.

The weather, bad as it was, did not hinder three of the natives from paying us a visit. They came off in two canoes; two men in one, and one in the other; being the number each could carry. For they were built and confiructed in the same manner with those of the Esquimaux; only, in the one were two holes for two men to sit in; and in the other but one. Each of these men had a stick, about three feet long, with the large feathers or wing of birds tied to it. These they frequently held up to us; with a view, as we guessed, to express their pacific disposition\*.

The treatment these men met with, induced many more Thursday 14. to visit us, between one and two the next morning, in both great and small canoes. Some ventured on board the ship; but not till some of our people had stepped into their boats. Amongst those who came on board, was a good-looking middle-aged man, whom we afterward found to be the Chief. He was clothed in a dress made of the sea-otter's skin; and had on his head such a cap as is worn by the people of King George's Sound, ornamented with sky-blue glass beads, about the size of a large pea. He seemed to set a much higher value upon these, than upon our white glass beads. Any fort of beads, however, appeared to be in high estimation with these people; and they readily gave whatever they had in exchange for them; even their sine sea-

<sup>\*</sup> Exactly corresponding to this, was the manner of receiving Beering's people, at the Schumagin Islands, on this coast, in 1741. Muller's words are—" On fait ce que c'est que le Calumet, que les Americains septentrionaux présentent en signe de paix. Ceux-ci en tenoient de pareils en main. C'étoint des bâtons avec aîtes de faucon attachées au boul." Decauvertes, p. 268.

otter skins. But here I must observe, that they set no more value upon these than upon other skins, which was also the case at King George's Sound, till our people set a higher price upon them; and even after that, the natives of both places would sooner part with a dress made of these, than with one made of the skins of wild-cats or of martins.

These people were also desirous of iron; but they wanted pieces eight or ten inches long at leaft, and of the breadth of three or four fingers. For they absolutely rejected small pieces. Confequently, they got but little from us; iron having, by this time, become rather a fcarce article. points of some of their spears or lances were of that metal; others were of copper; and a few of bone; of which the points of their darts, arrows, &c. were composed. I could not prevail upon the Chief to trust himself below the upper deck; nor did he and his companions remain long on board. But while we had their company, it was necessary to watch them narrowly, as they foon betrayed a thievish disposition. At length, after being about three or four hours along-fide the Refolution, they all left her, and went to the Difcovery; none having been there before, except one man, who, at this time, came from her, and immediately returned thither in company with the reft. When I observed this, I thought this man had met with fomething there, which he knew would please his countrymen better than what they met with at our ship. But in this I was mistaken, as will foon appear.

As foon as they were gone, I fent a boat to found the head of the bay. For, as the wind was moderate, I had thoughts of laying the ship ashore, if a convenient place could be found where I might begin our operations to stop the leak.

It was not long before all the Americans left the Discovery, and instead of returning to us, made their way toward our boat employed as above. The officer in her feeing this, returned to the ship, and was followed by all the canoes. The boat's crew had no fooner come on board, leaving in her two of their number by way of a guard, than some of the Americans stepped into her. Some presented their spears before the two men; others cast loose the rope which fastened her to the ship; and the rest attempted to tow her away. But the inftant they faw us preparing to oppose them, they: let her go, stepped out of her into their canoes, and made figns to us to lay down our arms, having the appearance of being as perfectly unconcerned as if they had done nothing amiss. This, though rather a more daring attempt, was hardly equal to what they had meditated on board the Difcovery. The man who came and carried all his countrymen from the Resolution to the other ship, had first been on board of her; where, after looking down all the hatchways, and feeing nobody but the officer of the watch, and one or two more, he no doubt thought they might plunder her with ease; especially as she lay at some distance from us, It was unquestionably with this view, that they all repaired to her. Several of them, without any ceremony, went on board; drew their knives; made figns to the officer and people on deck to keep off; and began to look about them for plunder. The first thing they met with was the rudder of one of the boats, which they threw over-board to those of their party who had remained in the canoes. Before they had time to find another object that pleased their fancy, the crew were alarmed, and began to come upon deck armed with cutlaffes. On feeing this, the whole company of plunderers fneaked off into their canoes, with as much deli-

6

1778. May,

beration 1

beration and indifference as they had given up the boat; and they were observed describing to those who had not been on board, how much longer the knives of the ship's crew were than their own. It was at this time, that my boat was on the sounding duty; which they must have seen; for they proceeded directly for her, after their disappointment at the Discovery. I have not the least doubt, that their visiting us so very early in the morning was with a view to plunder; on a supposition, that they should find every body assee.

May we not, from these circumstances, reasonably infer, that these people are unacquainted with fire-arms. For certainly, if they had known any thing of their effect, they never would have dared to attempt taking a boat from under a ship's guns, in the face of above a hundred men; for most of my people were looking at them, at the very instant they made the attempt. However, after all these tricks, we had the good fortune to leave them as ignorant, in this respect, as we found them. For they neither heard nor saw a musquet fired, unless at birds.

Just as we were going to weigh the anchor, to proceed farther up the bay, it began to blow and to rain as hard as before; so that we were obliged to bear away the cable again, and lay fast. Toward the evening, finding that the gale did not moderate, and that it might be some time before an opportunity offered to get higher up, I came to a resolution to heel the ship where we were; and, with this view, moored her with a kedge-anchor and hawser. In heaving the anchor out of the boat, one of the seamen, either through ignorance or carelessness, or both, was carried over board by the buoy-rope, and followed the anchor

to the bottom. It is remarkable, that, in this very critical fituation, he had prefence of mind to difengage himfelf, and come up to the furface of the water, where he was taken up, with one of his legs fractured in a dangerous manner.

Early the next morning, we gave the ship a good heel to Friday 15. port, in order to come at, and stop the leak. On ripping off the fheathing, it was found to be in the feams, which were very open, both in and under the wale; and, in feveral places, not a bit of oakum in them. While the carpenters were making good these defects, we filled all our empty water-casks, at a stream hard by the ship. The wind was now moderate, but the weather was thick and hazy, with rain.

The natives, who left us the preceding day, when the bad weather came on, paid us another vifit this morning. Those who came first, were in small canoes; others, afterward, arrived in large boats; in one of which were twenty women, and one man, besides children.

In the evening of the 16th, the weather cleared up; and Saturday 16, we then found ourselves surrounded on every side by land. Our station was on the East side of the Sound, in a place, which in the chart is diffinguished by the name of Snug Corner Bay. And a very fnug place it is. I went, accompanied by some of the officers, to view the head of it; and we found that it was sheltered from all winds; with a depth of water from feven to three fathoms over a muddy bottom. The land, near the shore, is low; part clear, and part wooded. The clear ground was covered, two or three feet thick, with fnow; but very little lay in the woods. The very fummits of the neighbouring hills were covered with VOL. II. wood: 3 A

wood; but those farther inland seemed to be naked rocks, buried in snow.

Sunday 17.

The leak being stopped, and the sheathing made good over it, at four o'clock in the morning of the 17th, we weighed, and fleered to the North-westward, with a light breeze at East North East; thinking, if there should be any paffage to the North through this inlet, that it must be in that direction. Soon after we were under fail, the natives, in both great and small canoes, paid us another visit, which gave us an additional opportunity of forming a more perfect idea of their persons, dress, and other particulars, which shall be afterward described. Our visiters seemed to have no other business, but to gratify their curiofity; for they entered into no fort of traffic with us. After we had got over to the North West point of the arm in which we had anchored, we found that the flood-tide came into the inlet, through the fame channel by which we had entered. Although this circumstance did not make wholly against a paffage, it was, however, nothing in its favour. After paffing the point above mentioned, we met with a good deal of foul ground, and many funken rocks, even out in the middle of the channel, which is here five or fix leagues wide. At this time the wind failed us, and was fucceeded by calms and light airs from every direction; fo that we had some trouble to extricate ourselves from the threatening danger. At length, about one o'clock, with the affiftance of our boats, we got to an anchor, under the Eastern shore, in thirteen fathoms water, and about four leagues to the North of our last station. In the morning, the weather had been very hazy; but it afterward cleared up, fo as to give us a diffinct view of all the land round us, particularly

larly to the Northward, where it feemed to close. This left us but little hopes of finding a passage that way; or, indeed, in any other direction, without putting out again to sea.

1778. April.

To enable me to form a better judgment, I dispatched Mr. Gore, with two armed boats, to examine the Northern arm; and the mafter, with two other boats, to examine another arm that feemed to take an Eafterly direction. Late in the evening, they both returned. The Mafter reported, that the arm he had been fent to, communicated with that from which we had last come; and that one side of it was only formed by a group of islands. Mr. Gore informed me, that he had feen the entrance of an arm, which, he was of opinion, extended a long way to the North Eaft; and that, probably by it, a paffage might be found. On the other hand, Mr. Roberts, one of the mates, whom I had fent with Mr. Gore to sketch out the parts they had examined, was of opinion, that they faw the head of this arm. The difagreement of these two opinions, and the circumstance already mentioned of the flood-tide entering the Sound from the South, rendered the existence of a passage this way very doubtful. And, as the wind in the morning had become favourable for getting out to fea, I refolved to fpend no more time in fearthing for a passage in a place that promifed fo little fuccefs. Besides this, I considered, that, if the land on the West should prove to be islands, agreeably to the late Russian Discoveries \*, we could not fail of getting far enough to the North, and that in good time; provided we did not lose the season in searching places, where a passage was not only doubtful, but improbable. We were now

<sup>\*</sup> Captain Cook feems to take his ideas of these from Mr. Stæhlin's map, prefixed to the Account of the Northern Archipelago; published by Dr. Maty. London, 1774.

upward of five hundred and twenty leagues to the Westward of any part of Bassin's, or of Hudson's Bay. And whatever passage there may be, it must be, or, at least, part of it, must lie to the North of latitude 72°\*. Who could expect to find a passage or strait of such extent?

Monday 18.

Having thus taken my resolution, next morning at three o'clock, we weighed, and with a gentle breeze at North, proceeded to the Southward down the inlet; and met with the same broken ground, as on the preceding day. However, we soon extricated ourselves from it, and afterward never struck ground with a line of forty fathoms. Another passage into this inlet was now discovered, to the South West of that by which we came in, which enabled us to shorten our way out to sea. It is separated from the other by an island, extending eighteen leagues in the direction of North East and South West; to which I gave the name of Montagu Island.

In this South West channel are several islands. Those that lie in the entrance, next the open sea, are high and rocky. But those within are low ones; and being entirely free from snow, and covered with wood and verdure, on this account they were called Green Islands.

At two in the afternoon, the wind veered to the South West, and South West by South, which reduced us to the necessity of plying. I first stretched over to within two miles of the Eastern shore, and tacked in fifty-three fathoms water. In standing back to Montagu Island, we discovered a ledge of rocks; some above, and others under water, lying three miles within, or to the North of the Northern

<sup>\*</sup> On what evidence Captain Cook formed his judgment as to this, will be mentioned in the Introduction.

point of Green Islands. Afterward, some others were seen in the middle of the channel farther out than the islands. These rocks made unsafe plying in the night (though not very dark); and, for that reason, we spent it standing off and on, under Montagu Island; for the depth of water was too great to come to an anchor.

At day break, the next morning, the wind came more fa- Tuefday 19. vourable, and we steered for the channel between Montagu Island and the Green Islands, which is between two and three leagues broad, and from thirty-four to seventeen fathoms deep. We had but little wind all the day; and, at eight o'clock in the evening, it was a dead calm; when we anchored in twenty-one fathoms water, over a muddy bottom; about two miles from the shore of Montagu's Island. The calm continued till ten o'clock the next morning, when Wednes, 20. it was fucceeded by a fmall breeze from the North, with which we weighed; and, by fix o'clock in the evening, we were again in the open fea, and found the coast trending West by South, as far as the eye could reach.

#### CHAP. V.

The Inlet called Prince William's Sound.—Its Extent.—
Persons of the Inhabitants described.—Their Dress.—
Incision of the Under-lip.—Various other Ornaments.
—Their Boats.—Weapons, sishing, and bunting Instruments.—Utensils.—Tools.—Uses Iron is applied to.—
Food.—Language, and a Specimen of it.— Animals.—
Birds.—Fish.—Iron and Beads, whence received.

1778. May. of Prince William's Sound. To judge of this Sound from what we faw of it, it occupies, at least, a degree and a half of latitude, and two of longitude, exclusive of the arms or branches, the extent of which is not known. The direction which they seemed to take, as also the situation and magnitude of the several islands in and about it, will be best seen in the sketch, which is delineated with as much accuracy as the short time and other circumstances would allow.

The natives, who came to make us feveral visits while we were in the Sound, were generally not above the common height; though many of them were under it. They were square, or strong chested; and the most disproportioned part of their body seemed to be their heads, which were very large; with thick, short necks; and large, broad or spreading saces; which, upon the whole, were slat. Their eyes, though not small, scarcely bore a proportion to the

fize of their faces; and their nofes had full, round points, hooked, or turned up at the tip. Their teeth were broad, white, equal in fize, and evenly fet. Their hair was black, thick, flraight and flrong; and their beards, in general, thin, or wanting; but the hairs about the lips of those who have them, were stiff or bristly, and frequently of a brown colour. And several of the elderly men had even large and thick, but straight beards.

Though, in general, they agree in the make of their perfons, and largeness of their heads, there is a considerable variety in their features; but very few can be said to be of the handsome fort, though their countenance commonly indicates a considerable share of vivacity, good-nature, and frankness. And yet some of them had an air of sullenness and reserve. Some of the women have agreeable faces; and many are easily distinguishable from the men by their features, which are more delicate; but this should be understood chiesly of the youngest fort, or middle-aged. The complexion of some of the women, and of the children, is white; but without any mixture of red. And some of the men, who were seen naked, had rather a brownish or swarthy cast, which could scarcely be the effect of any stain; for they do not paint their bodies.

Their common dress (for men, women, and children are clothed alike), is a kind of close frock, or rather robe; reaching generally to the ankles, though sometimes only to the knees. At the upper part is a hole just sufficient to admit the head, with sleeves that reach to the wrist. These frocks are made of the skins of different animals; the most common of which are those of the sea-otter, grey fox, racoon, and pine martin; with many of seal skins; and, in general, they

are worn with the hairy fide outward. Some also have these frocks made of the skins of fowls, with only the down remaining on them, which they glue on other fubflances. And we faw one or two woollen garments like those of Nootka. At the feams, where the different fkins are fewed together, they are commonly ornamented with taffels or fringes of narrow thongs, cut out of the same skins. A few have a kind of cape, or collar; and fome a hood; but the other is the most common form, and feems to be their whole drefs in good weather. When it rains, they put over this another frock, ingeniously made from the intestines of whales, or fome other large animal, prepared fo skilfully, as almost to resemble our gold-beaters leaf. It is made to draw tight round the neck; its fleeves reach as low as the wrift, round which they are tied with a ftring; and its skirts, when they are in their canoes, are drawn over the rim of the hole in which they fit; fo that no water can enter. At the fame time, it keeps the men entirely dry upward. For no water can penetrate through it, any more than through a bladder. It must be kept continually moist or wet; otherwife it is apt to crack or break. This, as well as the common frock made of the skins, bears a great resemblance to the drefs of the Greenlanders, as described by Crantz\*.

In general, they do not cover their legs, or feet; but a few have a kind of skin stockings, which reach half-way

<sup>\*</sup> Crantz's History of Greenland, Vol. i. p. 136—138. The reader will find in Crantz many very striking instances, in which the Greenlanders, and Americans of Prince William's Sound, resemble each other, besides those mentioned in this Chapter by Captain Cook. The dress of the people of Prince William's Sound, as described by Captain Cook, also agrees with that of the inhabitants of Schumagin's Islands, discovered by Beering in 1741. Muller's words are, "Leur habillement étoit de boyaux de baleines pour le haut du corps, et de peaux de chiens-marins pour le bas." Découvertes des Russes, p. 274.

up the thigh; and scarcely any of them are without mittens for the hands, made of the skins of bears paws. Those who wear any thing on their heads, resembled, in this respect, our friends at Nootka; having high truncated conic caps, made of straw, and sometimes of wood, resembling a seal's head well painted.

The men commonly wear the hair cropt round the neck and forehead; but the women allow it to grow long; and most of them tie a small lock of it on the crown; or a few club it behind, after our manner. Both fexes have the ears perforated with feveral holes, about the outer and lower part of the edge, in which they hang little bunches of beads, made of the fame tubulofe shelly substance used for this purpose by those of Nootka. The feptum of the nose is also perforated; through which they frequently thrust the quill-feathers of small birds, or little bending ornaments, made of the above shelly substance, strung on a stiff string or cord. three or four inches long, which give them a truly grotesque appearance. But the most uncommon and unsightly ornamental fashion, adopted by some of both sexes, is their having the under-lip flit, or cut, quite through, in the direction of the mouth, a little below the swelling part. This incision, which is made even in the sucking children, is often above two inches long; and either by its natural retraction, when the wound is fresh, or by the repetition of fome artificial management, affumes the true shape of lips, and becomes fo large as to admit the tongue through. This happened to be the case, when the first person having this incision was seen by one of the seamen, who called out, that the man had two mouths; and, indeed, it does not look unlike it. In this artificial mouth they flick a flat, narrow ornament, made chiefly out of a folid shell or bone, cut into

3 B

little

VOL. II.

1778. May.

little narrow pieces, like small teeth, almost down to the base or thickest part, which has a small projecting bit at each end that supports it when put into the divided lip; the cut part then appearing outward. Others have the lower lip only perforated into separate holes; and then the ornament consists of as many distinct shelly study, whose points are pushed through these holes, and their heads appear within the lip, as another row of teeth immediately under their own.

These are their native ornaments. But we found many beads of European manufacture among them, chiefly of a pale blue colour, which they hang in their ears; about their caps; or join to their lip-ornaments, which have a small hole drilled in each point to which they are fastened, and others to them, till they hang fometimes as low as the point of the chin. But, in this last case, they cannot remove them fo eafily; for, as to their own lip-ornaments, they can take them out with their tongue, or fuck within, at pleafure. They also wear bracelets of the shelly beads, or others of a cylindrical shape, made of a substance like amber; with fuch also as are used in their ears and noses. And fo fond are they, in general, of ornament, that they flick any thing in their perforated lip; one man appearing with two of our iron nails projecting from it like prongs; and another endeavouring to put a large brafs button into it.

The men frequently paint their faces of a bright red, and of a black colour, and fometimes of a blue, or leaden colour; but not in any regular figure; and the women, in fome measure, endeavoured to imitate them, by puncturing or staining the chin with black, that comes to a point in each cheek; a practice very similar to which is in fashion amongst

amongst the females of Greenland, as we learn from Crantz\*. Their bodies are not painted, which may be owing to the scarcity of proper materials; for all the colours which they brought to sell in bladders, were in very small quantities. Upon the whole, I have no where seen savages who take more pains than these people do, to ornament, or rather to disfigure their persons.

Their boats or canoes are of two forts; the one being large and open, and the other small and covered. I mentioned already, that in one of the large boats were twenty women, and one man, besides children. I attentively examined and compared the conftruction of this, with Crantz's description of what he calls the great, or women's boat in Greenland, and found that they were built in the same manner, parts like parts, with no other difference than in the form of the head and stern; particularly of the first, which bears some resemblance to the head of a whale. The framing is of flender pieces of wood, over which the skins of feals, or of other larger fea-animals, are stretched, to compose the outside. It appeared also, that the small canoes of these people are made nearly of the same form, and of the fame materials with those used by the Greenlanders † and Esquimaux; at least the difference is not material. Some of these, as I have before observed, carry two men. They are broader in proportion to their length than those of the Esquimaux; and the head or fore-part curves somewhat like the head of a violin.

The weapons, and instruments for fishing and hunting, are the very same that are made use of by the Esquimaux and Greenlanders; and it is unnecessary to be particular in my

\* Vol. i. p. 138.

+ See Crantz, Vol. i. p 150

account of them, as they are all very accurately described by Crantz\*. I did not see a single one with these people that he has not mentioned; nor has he mentioned one that they have not. For desensive armour they have a kind of jacket, or coat of mail, made of thin laths, bound together with sinews, which makes it quite slexible, though so close as not to admit an arrow or dart. It only covers the trunk of the body, and may not be improperly compared to a woman's stays.

As none of these people lived in the bay where we anchored, or where any of us landed, we faw none of their habitations; and I had not time to look after them. Of their domestic utenfils, they brought in their boats some round and oval shallow dishes of wood; and others of a cylindical shape much deeper. The sides were made of one piece, bent round, like our chip-boxes, though thick, neatly fastened with thongs, and the bottoms fixed in with small wooden pegs. Others were fmaller, and of a more elegant shape, somewhat refembling a large oval butter-boat, without a handle, but more shallow, made from a piece of wood, or horny fubstance. These last were fometimes neatly carved. They had many little fquare bags, made of the fame gut with their outer frocks, neatly ornamented with very minute red feathers interwoven with it, in which were contained fome very fine finews, and bundles of fmall cord, made from them, most ingeniously plaited. They also brought many chequered baskets, so closely wrought as to hold water; fome wooden models of their canoes; a good many little images, four or five inches long, either of wood, or fluffed; which were covered with

<sup>\*</sup> Vol. i. p. 146. He has also given a representation of them on a plate there inferted,

a bit of fur, and ornamented with pieces of small quill feathers, in imitation of their shelly beads, with hair fixed on their heads. Whether these might be mere toys for children, or held in veneration, as representing their deceased friends, and applied to some superstitious purpose, we could not determine. But they have many instruments made of two or three hoops, or concentric pieces of wood, with a cross-bar fixed in the middle, to hold them by. To these are fixed a great number of dried barnacle-shells, with threads, which serve as a rattle, and make a loud noise, when they shake them. This contrivance seems to be a substitute for the rattling-bird at Nootka; and perhaps both of them are employed on the same occasions\*.

With what tools they make their wooden utenfils, frames of boats, and other things, is uncertain; as the only one feen amongst them was a kind of stone adze, made almost after the manner of those of Otaheite, and the other islands of the South Sea. They have a great many iron knives; fome of which are fraight; others a little curved; and fome very small ones, fixed in pretty long handles, with the blades bent upward, like fome of our shoemakers inftruments. But they have flill knives of another fort, which are fometimes near two feet long, shaped almost like a dagger, with a ridge in the middle. These they wear in sheaths of skins, hung by a thong round the neck, under their robe; and they are, probably, only used as weapons; the other knives being apparently applied to other purpofes. Every thing they have, however, is as well and ingeniously made, as if they were furnished with the most complete tool-cheft; and their fewing, plaiting of finews, and fmall

<sup>\*</sup> The rattling-ball found by Steller, who attended Beering in 1741, at no great distance from this Sound, seems to be for a similar use. See Muller, p. 256.

work on their little bags, may be put in competition with the most delicate manufactures found in any part of the known world. In short, considering the otherwise uncivilized or rude state in which these people are, their Northern situation, amidst a country perpetually covered with snow, and the wretched materials they have to work with, it appears, that their invention and dexterity, in all manual works, is at least equal to that of any other nation.

The food which we faw them eat, was dried fish, and the flesh of some animal, either broiled or roasted. Some of the latter that was bought, feemed to be bear's flesh, but with a fishy taste. They also eat the larger fort of fern-root, mentioned at Nootka, either baked, or dreffed in some other way; and some of our people saw them eat freely of a substance which they supposed to be the inner part of the pine bark. Their drink is most probably water; for in their boats they brought fnow in the wooden veffels, which they fwallowed by mouthfuls. Perhaps it could be carried with less trouble, in these open vessels, than water itself. Their method of eating feems decent and cleanly; for they always took care to separate any dirt that might adhere to their victuals. And though they fometimes did eat the raw fat of some sea animal, they cut it carefully into mouthfuls, with their fmall knives. The fame might be faid of their persons, which, to appearance, were always clean and decent, without greafe or dirt; and the wooden veffels, in which their victuals are probably put, were kept in excellent order; as well as their boats, which were neat, and free from lumber.

Their language feems difficult to be understood at first; not from any indistinctness or confusion in their words and sounds, but from the various significations they have. For they

they appeared to use the very same word, frequently, on very different occasions; though doubtless this might, if our intercourse had been of longer duration, have been found to be a mistake on our side. The only words I could obtain, and for them I am indebted to Mr. Anderson\*, were those that follow; the sirst of which was also used at Nootka, in the same sense; though we could not trace an affinity between the two dialects in any other instance.

What's the name of that?

An ornament for the ear.

Lukluk, A brown shaggy skin, perhaps a bear's.

Aa, Yes.

Natooneshuk, The skin of a sea-otter.

Keeta, Give me fomething.

Naema, Give me something in exchange, or barter.

(Of, or belonging to me.-Will you barter

Oconaka, for this that belongs to me?

Manaka,

Akashou,

Namuk.

Ahleu, A spear.

Weena, or Veena, Stranger-calling to one.

Keelashuk, Guts of which they make jackets.

Tawuk, Keep it.

Amilhtoo, A piece of white bear's skin, or perhaps

the hair that covered it.

Whaehai, Shall I keep it? do you give it me?

Yaut, I'll go; or shall I go?

Chilke, One.
Taiha, Two.

Tokke, Three.

<sup>\*</sup> We are also indebted to him for many remarks in this chapter, interwoven with those of Captain Cook, as throwing considerable light on many parts of his journal.

(Tinke)

Chukelo\*,

Koeheene,

Takulai,

Keichilho,

Seven?

Klu, or Kliew,

Eight?

As to the animals of this part of the continent, the fame must be understood as of those at Nootka; that is, that the knowledge we have of them is entirely taken from the skins which the natives brought to fell. These were chiefly of feals; a few foxes; the whitish cat, or lynx; common and pine martins; fmall ermines; bears; racoons; and fea-otters. Of thefe, the most common were the martin, racoon, and fea-otter fkins, which composed the ordinary dress of the natives; but the skins of the first, which in general were of a much lighter brown than those at Nootka, were far superior to them in fineness; whereas the last, which, as well as the martins, were far more plentiful than at Nootka, feemed greatly inferior in the fineness and thickness of their fur, though they greatly exceeded them in fize; and were almost all of the glossy black fort, which is doubtless the colour most esteemed in those skins. Bear and feal skins were also pretty common; and the last were in general white, very beautifully spotted with black; or sometimes fimply white; and many of the bears here were of a brown, or footy colour. Mad to per 114

Besides these animals, which were all seen at Nootka, there are some others in this place which we did not find there; such as, the white bear; of whose skins the natives

<sup>\*</sup> With regard to these numerals, Mr. Anderson observes, that the words corresponding to ours, are not certain after passing three; and therefore he marks those, about whose position he is doubtful, with a point of interrogation.

brought feveral pieces, and some entire skins of cubs; from which their fize could not be determined. We also found the wolverene, or quickhatch, which had very bright colours; a larger fort of ermine than the common one, which is the fame as at Nootka, varied with a brown colour, and with scarcely any black on its tail. The natives also brought the skin of the head of some very large animal; but it could not be positively determined what it was; though, from the colour and shagginess of the hair, and its unlikeness to any land animal, we judged it might probably be that of the large male urfine feal, or fea-bear. But one of the most beautiful skins, and which seems peculiar to this place, as we never faw it before, is that of a small animal about ten inches long, of a brown or rufty colour on the back, with a great number of obscure whitish specks; and the fides of a blueish ash colour, also with a few of these fpecks. The tail is not above a third of the length of its body, and is covered with hair of a whitish colour at the edges. It is no doubt the fame with those called spotted field mice, by Mr. Stæhlin\*, in his short account of the New Northern Archipelago. But whether they be really of the mouse kind, or a squirrel, we could not tell, for want of perfect skins; though Mr. Anderson was inclined to think that it is the fame animal described under the name of the Casan marmot, by Mr. Pennant. The number of skins we found here, points out the great plenty of these several animals just mentioned; but it is remarkable, that we neither faw the fkins of the moofe nor of the common deer.

Of the birds mentioned at Nootka, we found here only the white-headed eagle; the shag; the alcyon, or great king.

<sup>\*</sup> In his Account of Kodjak, p. 32 and 34.

fisher, which had very fine bright colours; and the humming-bird, which came frequently and flew about the ship, while at anchor; though it can fcarcely live here in the winter, which must be very severe. The water fowl were geefe; a fmall fort of duck, almost like that mentioned at Kerguelen's Land; another fort which none of us knew; and fome of the black feapyes, with red bills, which we found at Van Diemen's Land, and New Zea-Some of the people who went on shore, killed a groufe, a fnipe, and fome plover. But though, upon the whole, the water fowl were pretty numerous, especially the ducks and geefe, which frequent the shores, they were fo shy, that it was scarcely possible to get within shot; fo that we obtained a very fmall fupply of them as refreshment. The duck mentioned above, is as large as the common wild-duck, of a deep black colour, with a short pointed tail, and red feet. The bill is white, tinged with red toward the point, and has a large black fpot, almost fquare, near its base, on each side, where it is also enlarged or distended. And on the forehead is a large triangular white fpot; with one fill larger on the back part of the neck. The female has much duller colours, and none of the ornaments of the bill, except the two black spots, which are obscure.

There is likewise a species of diver here, which seems peculiar to the place. It is about the size of a partridge; has a short, black, compressed bill; with the head and upper part of the neck of a brown black; the rest of a deep brown, obscurely waved with black, except the under-part, which is entirely of a blackish cast, very minutely varied with white; the other (perhaps the semale) is blacker above, and whiter below. A small land bird, of the sinch kind, about the size of a yellow-hammer, was also found;

1778.

but was fuspected to be one of those which change their colour, with the feafon, and with their migrations. At this time, it was of a dusky brown colour, with a reddish tail; and the supposed male had a large yellow spot on the crown of the head, with some varied black on the upper part of the neck; but the last was on the breast of the female.

The only fifh we got, were some torsk and halibut, which were chiefly brought by the natives to fell; and we caught a few sculpins about the ship; with some purplish star-fish. that had feventeen or eighteen rays. The rocks were obferved to be almost destitute of shell fish; and the only other animal of this tribe feen, was a red crab, covered with spines of a very large fize.

The metals we faw were copper and iron; both which, particularly the latter, were in fuch plenty, as to constitute the points of most of the arrows and lances. The ores, with which they painted themselves, were a red, brittle, unctuous ochre, or iron-ore, not much unlike cinnabar in colour; a bright blue pigment, which we did not procure; and black lead. Each of these seems to be very scarce, as they brought very fmall quantities of the first and last, and seemed to keep them with great care.

Few vegetables of any kind were feen; and the trees which chiefly grew here, were the Canadian and fpruce pine, and fome of them tolerably large.

The beads and iron found amongst these people, left no room to doubt, that they must have received them from fome civilized nation. We were pretty certain, from circumflances already mentioned, that we were the first Europeans with whom they had ever communicated directly; 3 C 2

and it remains only to be decided, from what quarter they had got our manufactures, by intermediate conveyance. And there cannot be the least doubt of their having received these articles, through the intervention of the more inland tribes, from Hudson's Bay, or the settlements on the Canadian lakes; unless it can be supposed (which however is less likely) that the Russian traders, from Kamtschatka, have already extended their traffic thus far; or at least that the natives of their most Easterly Fox Islands communicate along the coast, with those of Prince William's Sound\*.

As to the copper, these people seem to procure it themfelves, or at most it passes through sew hands to them; for they used to express its being in a sufficient quantity amongst them, when they offered any to barter, by pointing to their weapons; as if to say, that having so much of this metal of their own, they wanted no more.

It is, however, remarkable, if the inhabitants of this Sound be supplied with European articles, by way of the intermediate traffic to the East coast, that they should, in return, never have given to the more inland Indians any of

\* There is a circumstance mentioned by Muller, in his account of Beering's voyage to the coast of America in 1741, which seems to decide this question. His people found iron at the Schumagin Islands, as may be fairly presumed from the sollowing quotation. "Un seul homme avoit un couteau pendu à sa ceinture, qui parut fort singulier à nos gens par sa figure. Il étoit long de huit pouces, et fort épais, & large à l'endroit où devoit être la pointe. On ne peut savoir quel étoit l'usage de cet outil." Découvertes des Russes, p. 274.

If there was iron amongst the natives on this part of the American coast, prior to the discovery of it by the Russians, and before there was any traffic with them carried on from Kamtschatka, what reason can there be to make the least doubt of the people of Prince William's Sound, as well as those of Schumagin's Islands, having got this metal from the only probable source, the European settlements on the North East coast of this continent?

their fea-otter skins; which would certainly have been seen, some time or other, about Hudson's Bay. But, as far as I know, that is not the case; and the only method of accounting for this, must be by taking into consideration the very great distance; which, though it might not prevent European goods coming so far, as being so uncommon, might prevent the skins, which are a common article, from passing through more than two or three different tribes, who might use them for their own clothing; and send others, which they esteemed less valuable, as being of their own animals, Eastward, till they reach the traders from Europe.

Lieuteneat Kong lands, and tudes tealthing of the Linus-

Sheal. - Reflections on the By course of Gooks Louise-

a breeze nom South Well. This fielbening and the ing to

and palled a long promonency, finance in the lacitude of 59° 10', and the longitude of 20, 17'. An then conveyed it was comoved with the Princes I. sabedra birth day, I named it can live with the remained it can birth day, I have in the continued was the first, at the first, we were in house that it was the factors of a

millake; for freih land appeared in figure bearing West

TTER leaving Prince, William's Sound T Reg. L. 19

The confiderable Times in it accounted the

1778. May.

CHAP.

## C H A P. VI.

a introduction of the cally included of secound

Progress along the Coast.—Cape Elizabeth.—Cape St. Hermogenes.—Accounts of Beering's Voyage very defective.—Point Banks.—Cape Douglas.—Cape Bede.—Mount St. Augustin.—Hopes of finding a Passage up an Inlet.—The Ships proceed up it.—Indubitable Marks of its being a River.—Named Cook's River.—The Ships return down it.—Various Visits from the Natives.—Lieutenant King lands, and takes possession of the Country.—His Report.—The Resolution runs aground on a Shoal.—Reslections on the Discovery of Cook's River.—The considerable Tides in it accounted for.

May.
Wednef. 20.
Thurfday 21.

A FTER leaving Prince William's Sound, I steered to the South West, with a gentle breeze at North North East; which, at four o'clock, the next morning, was succeeded by a calm; and soon after, the calm was succeeded by a breeze from South West. This freshening, and veering to North West, we still continued to stretch to the South West, and passed a losty promontory, situated in the latitude of 59° 10′, and the longitude of 207° 45′. As the discovery of it was connected with the Princess Elizabeth's birth-day, I named it Cape Elizabeth. Beyond it we could see no land; so that, at first, we were in hopes that it was the Western extremity of the continent; but not long after, we saw our mistake; for fresh land appeared in fight, bearing West South West.

The

The wind, by this time, had increased to a very strong gale, and forced us to a good distance from the coast. In the afternoon of the 22d, the gale abated; and we flood to Friday 22. the Northward for Cape Elizabeth; which at noon, the next Saturday 23. day, bore West, ten leagues distant. At the same time, a new land was feen, bearing South 77° West, which was fupposed to connect Cape Elizabeth with the land we had seen to the Westward.

The wind continued at West, and I stood to the Southward

1778.

of the coast which we had discovered on the 22d. It here formed a point that bore West North West. At the same time, more land was feen extending to the Southward, as far as South South West; the whole being twelve or fifteen leagues distant. On it was feen a ridge of mountains covered with fnow, extending to the North West, behind the first land, which we judged to be an island, from the very inconfiderable quantity of fnow that lay upon it. This

till noon the next day, when we were within three leagues Sunday 24-

the longitude of 207° 42'; and by what I can gather from the account of Beering's voyage, and the chart that accompanies it in the English edition\*, I conclude, that it must be what he called Cape St. Hermogenes. But the account of that voyage is fo very much abridged, and the chart fo extremely inaccurate, that it is hardly possible, either by the one or by the other, or by comparing both together, to find out any one place which that navigator either faw or touched at. Were I to form a judgment of Beer-

point of land is fituated in the latitude of 58° 15', and in

\* Captain Cook means Muller's; of which a translation had been published in London some time before he sailed.

ing's proceedings on this coaft, I should suppose, that he fell in with the continent near Mount Fair-weather. But I am.

by no means certain, that the bay to which I have given his name, is the place where he anchored. Nor do I know, that what I called Mount St. Elias, is the fame confpicuous mountain to which he gave that name. And as to his Cape St. Elias, I am entirely at a loss to pronounce where it lies.

On the North East side of Cape St. Hermogenes, the coast turned toward the North West, and appeared to be wholly unconnected with the land seen by us the preceding day. In the chart above mentioned, there is here a space, where Beering is supposed to have seen no land. This also favoured the later account published by Mr. Stæhlin, who makes Cape St. Hermogenes, and all the land that Beering discovered to the South West of it, to be a cluster of islands; placing St. Hermogenes amongst those which are destitute of wood. What we now saw, seemed to consirm this; and every circumstance inspired us with hopes of finding here a passage Northward, without being obliged to proceed any farther to the South West.

Monday 25.

We were detained off the Cape, by variable light airs and calms, till two o'clock the next morning, when a breeze fpringing up at North East, we steered North North West along the coast; and soon found the land of Cape St. Hermogenes to be an island, about six leagues in circuit, separated from the adjacent coast by a channel one league broad. A league and a half to the North of this island, lie some rocks, above water; on the North East side of which we had from thirty to twenty fathoms water.

At noon, the island of St. Hermogenes bore South half East, eight leagues distant; and the land to the North West of it, extended from South half West to near West. In this

last direction it ended in a low point, now five leagues distant, which was called *Point Banks*. The latitude of the ship, at this time, was 58° 41′, and its longitude 207° 44′. In this situation, the land, which was supposed to connect Cape Elizabeth with this South West land, was in sight, bearing North West half North. I steered directly for it; and, on a nearer approach, found it to be a group of high islands and rocks, entirely unconnected with any other land. They obtained the name of *Barren Isles* from their very naked appearance. Their situation is in the latitude of 59°, and in a line with Cape Elizabeth and Point Banks; three leagues distant from the former, and sive from the latter.

I intended going through one of the channels that divide these islands; but meeting with a strong current setting against us, I bore up, and went to the leeward of them all. Toward the evening, the weather, which had been hazy all day, cleared up, and we got sight of a very losty promontory, whose elevated summit, forming two exceedingly high mountains, was seen above the clouds. This promontory I named Cape Douglas, in honour of my very good friend, Dr. Douglas, canon of Windsor. It is situated in the latitude of 58° 56', and in the longitude of 206° 10'; ten leagues to the Westward of Barren Isles; and twelve from Point Banks, in the direction of North West by West half West.

Between this point and Cape Douglas, the coast seemed to form a large and deep bay; which, from some smoke that had been seen on Point Banks, obtained the name of Smokey Bay.

At day-break, the next morning, being the 26th, having Tuesday 26. got to the Northward of the Barren Isles, we discovered more land, extending from Cape Douglas to the North. It form-Vol. II.

ed a chain of mountains of vast height; one of which, far more conspicuous than the rest, was named Mount St. Augustin. The discovery of this land did not discourage us; as it was supposed to be wholly unconnected with the land of Cape Elizabeth. For, in a North North East direction, the fight was unlimited by every thing but the horizon. We also thought, that there was a passage to the North West, between Cape Douglas and Mount St. Augustin. In short, it was imagined, that the land on our larboard, to the North of Cape Douglas, was composed of a group of islands, disjoined by fo many channels, any one of which we might make use of according as the wind should serve.

With these flattering ideas, having a fresh gale at North North East, we stood to the North West, till eight o'clock, when we clearly faw that what we had taken for islands were fummits of mountains, every where connected by lower land, which the haziness of the horizon had prevented us from feeing at a greater distance. This land was every where covered with fnow, from the tops of the hills down to the very fea-beach; and had every other appearance of being part of a great continent. I was now fully perfuaded that I should find no passage by this inlet; and my persevering in the search of it here, was more to satisfy other people, than to confirm my own opinion.

At this time, Mount St. Augustin bore North, 40° West, three or four leagues distant. This mountain is of a conical figure, and of very confiderable height; but it remains undetermined whether it be an island, or part of the continent. Finding, that nothing could be done to the West, we tacked, and flood over to Cape Elizabeth, under which we fetched at half past five in the afternoon. On the North fide of Cape Elizabeth.

Elizabeth, between it and a lofty promontory, named Cape Bede\*, is a bay, in the bottom of which there appeared to be two foug harbours. We flood well into this bay, where we might have anchored in twenty-three fathoms water; but as I had no fuch view, we tacked and flood to the Westward, with the wind at North, a very strong gale, attended by rain, and thick hazy weather.

1778. May.

The next morning the gale abated; but the same weather continued till three o'clock in the afternoon, when it cleared up. Cape Douglas bore South West by West; Mount St. Augustin West half South; and Cape Bede South, 15° East, five leagues distant. In this fituation, the depth of water was forty fathoms, over a rocky bottom. From Cape Bede, the coast trended North East by East, with a chain of mountains inland, extending in the fame direction. The land on the coast was woody; and there feemed to be no deficiency of harbours. But what was not much in our favour, we discovered low land in the middle of the inlet, extending from North North East, to North East by East half Eaft. However, as this was supposed to be an island, it did not discourage us. About this time, we got a light breeze Southerly, and I fleered to the Westward of this low land: nothing appearing to obstruct us in that direction. Our foundings, during the night, were from thirty to twentyfive fathoms.

On the 28th in the morning, having but very little wind, Thursday 28, and observing the ship to drive to the Southward, in order to stop her, I dropped a kedge-anchor, with an eight inch hawser bent to it. But, in bringing the ship up, the hawser

parted

<sup>\*</sup> In naming this, and Mount St. Augustin, Captain Cook was directed by our Calendar.

parted near the inner end; and we loft both it and the anchor. For although we brought the ship up with one of the bowers, and spent most of the day in sweeping for them, it was to no effect. By an observation, we found our flation to be in the latitude of 59° 51'; the low land above mentioned extended from North East to South, 75° East; the nearest part two leagues distant. The land on the Western shore was about seven leagues distant, and extended from South 35° West, to North 7° East; so that the extent of the inlet was now reduced to three points and a half of the compass; that is, from North half East, to North East. Between these two points no land was to be seen. Here was a strong tide fetting to the Southward out of the inlet. It. was the ebb, and ran between three and four knots in an hour; and it was low water at ten o'clock. A good deal of fea-weed, and fome drift-wood, were carried out with the tide. The water too had become thick like that in rivers; but we were encouraged to proceed by finding it as falt at low water as the ocean. The strength of the flood-tide was three knots; and the stream ran up till four in the afternoon.

As it continued calm all day, I did not move till eight o'clock in the evening; when, with a light breeze at East, we weighed, and stood to the North, up the inlet. We had not been long under fail, before the wind veered to the North, increasing to a fresh gale, and blowing in squalls, with rain. This did not, however, hinder us from plying up as long as the slood continued; which was till near five o'clock the next morning. We had soundings from thirty-sive to twenty-four fathoms. In this last depth we anchored about two leagues from the Eastern shore, in the latitude of 60°8'; some low land, that we judged to be an island, lying under

Friday 29.

the Western shore, extended from North half West, to North West by North, distant three or four leagues.

The weather had now become fair and tolerably clear: fo that we could fee any land that might lie within our horizon; and in a North North East direction no land, nor any thing to obstruct our progress, was visible. But, on each fide was a ridge of mountains, rifing one behind another, without the least separation. I judged it to be low water. by the shore, about ten o'clock; but the ebb ran down till near noon. The firength of it was four knots and a half; and it fell, upon a perpendicular, ten feet three inches, that is, while we lay an anchor; fo that there is reason to believe this was not the greatest fall. On the Eastern shore we now faw two columns of smoke, a fure fign that there were inhabitants.

At one in the afternoon we weighed, and plyed up under double-reefed top-fails and courfes, having a very ftrong gale at North North Eaft, nearly right down the inlet. We firetched over to the Western shore, and fetched within two leagues of the South end of the low land, or island before mentioned, under which I intended to have taken shelter till the gale should cease. But falling suddenly into twelve fathoms water, from upward of forty, and feeing the appearance of a shoal ahead, spitting out from the low land, I tacked, and firetched back to the Eastward; and anchored under that shore in nineteen fathoms water, over a bottom of fmall pebble stones.

Between one and two in the morning of the 30th, we Saturday 30. weighed again with the first of the flood, the gale having, by this time, quite abated, but fill continuing contrary; fo that we plied up till near feven o'clock, when the tide being

being done, we anchored in nineteen fathoms, under the fame shore as before. The North West part of it, forming a bluff point, bore North, 20° East, two leagues distant; a point on the other shore opposite to it, and nearly of the same height, bore North, 36° West; our latitude, by observation, 60° 37′.

About noon, two canoes, with a man in each, came off to the ship, from near the place where we had seen the fmoke the preceding day. They laboured very hard in paddling across the strong tide; and hesitated a little before they would come quite close; but upon figns being made to them, they approached. One of them talked a great deal to no purpose; for we did not understand a word he said. He kept pointing to the shore, which we interpreted to be an invitation to go thither. They accepted a few trifles from me, which I conveyed to them from the quarter-gallery. These men, in every respect, resembled the people we had met with in Prince William's Sound, as to their persons and drefs. Their canoes were also of the same construction. One of our visiters had his face painted jet black, and seemed to have no beard; but the other, who was more elderly, had no paint, and a confiderable beard, with a vifage much like the common fort of the Prince William's people. There was also smoke seen upon the flat Western shore this day, from whence we may infer, that these lower spots, and islands, are the only inhabited places.

When the flood made we weighed, and then the canoes left us. I flood over to the Western shore, with a fresh gale at North North East, and setched under the point above mentioned. This, with the other on the opposite shore, contracted the channel to the breadth of four leagues. Through

this

this channel ran a prodigious tide. It looked frightful to us, who could not tell whether the agitation of the water was occasioned by the stream, or by the breaking of the waves against rocks or fands. As we met with no shoal, it was concluded to be the former; but, in the end, we found ourselves mistaken. I now kept the Western shore aboard, it appearing to be the safest. Near the shore we had a depth of thirteen fathoms; and two or three miles off, forty and apward. At eight in the evening, we anchored under a point of land which bore North East, three leagues distant, in sistem fathoms water. Here we lay during the ebb, which run near sive knots in the hour.

Until we got thus far, the water had retained the same degree of saltness at low, as at high-water; and, at both periods, was as salt as that in the ocean. But now the marks of a river displayed themselves. The water taken up this ebb, when at the lowest, was found to be very considerably fresher, than any we had hitherto tasted; insomuch that I was convinced that we were in a large river, and not in a strait, communicating with the Northern seas. But as we had proceeded thus far, I was desirous of having stronger proofs; and, therefore, weighed with the next slood in the morning of the 31st, and plied higher up, or rather drove Sunday 374 up with the tide; for we had but little wind.

About eight o'clock, we were vifited by feveral of the natives, in one large, and feveral small canoes. The latter carried only one person each; and some had a paddle with a blade at each end, after the manner of the Esquimaux. In the large canoes were men, women, and children. Before they reached the ship, they displayed a leathern frock upon a long pole, as a sign, as we understood it, of their peaceable intentions.

May.

intentions. This frock they conveyed into the ship, in return for fome trifles which I gave them. I could observe no difference between the persons, dress, ornaments, and boats of these people, and those of Prince William's Sound, except that the small canoes were rather of a less fize, and carried only one man. We procured from them fome of their fur dreffes, made of the skins of sea-otters, martins, hares, and other animals; a few of their darts; and a fmall fupply of falmon and halibut. In exchange for these they took old clothes, beads, and pieces of iron. We found that they were in possession of large iron knives, and of fky-blue glass beads, such as we had found amongst the natives of Prince William's Sound. These latter they feemed to value much, and confequently those which we now gave them. But their inclination led them, especially, to ask for large pieces of iron; which metal, if I was not much mistaken, they called by the name of goone; though, like their neighbours in Prince William's Sound, they feemed to have many fignifications to one word. They evidently spoke the same language; as the words keeta, naema, oonaka, and a few others of the most common we heard in that Sound, were also frequently used by this new tribe. After spending about two hours between the one ship and the other, they all retired to the Western shore.

At nine o'clock, we came to an anchor, in fixteen fathoms water, about two leagues from the West shore, and found the ebb already begun. At its greatest strength, it ran only three knots in the hour, and fell, upon a perpendicular, after we had anchored, twenty-one feet. The weather was misty, with drizling rain, and clear, by turns. At the clear intervals, we saw an opening between the mountains on the Eastern shore, bearing East from the station of the ships, with

with low land, which we supposed to be islands lying between us and the main land. Low land was also seen to the Northward, that seemed to extend from the foot of the mountains on the one side, to those on the other; and, at low water, we perceived large shoals stretching out from this low land; some of which were at no great distance from us. From these appearances, we were in some doubt whether the inlet did not take an Easterly direction, through the above opening; or whether that opening was only a branch of it, and the main channel continued its Northern direction through the low land now in sight. The continuation and direction of the chain of mountains on each side of it, strongly indicated the probability of the latter supposition.

To determine this point, and to examine the shoals, I difpatched two boats, under the command of the mafter; and, as foon as the flood-tide made, followed with the ships: but, as it was a dead calm, and the tide strong, I anchored, after driving about ten miles in an East direction. At the lowest of the preceding ebb, the water at the furface, and for near a foot below it, was found to be perfectly fresh; retaining, however, a confiderable degree of faltness at a greater depth. Besides this, we had now many other, and but too evident, proofs of being in a great river. Such as low shores; very thick and muddy water; large trees, and all manner of dirt and rubbish, floating up and down with the tide. In the afternoon, the natives, in feveral canoes, paid us another vifit; and trafficked with our people for some time, without ever giving us reason to accuse them of any act of dishonesty.

2 E At

June.

Monday 1.

At two o'clock next morning, being the 1st of June, the master returned, and reported that he found the inlet, or, rather, river, contracted to the breadth of one league, by low land on each fide, through which it took a Northerly direction. He proceeded three leagues through this narrow part, which he found navigable for the largest ships, being from twenty to seventeen fathoms deep. The least water, at a proper distance from the shore and shoals, was ten fathoms; and this was before he entered the narrow part. While the ebb or flream run down, the water was perfectly fresh; but, after the flood made, it became brackish; and, toward high water, very much fo, even as high up as he went. He landed upon an island, which lies between this branch and the Eastern one; and upon it saw some currant bushes, with the fruit already set; and some other fruit-trees and bushes, unknown to him. The soil appeared to be clay, mixed with fand. About three leagues beyond the extent of his fearch, or to the Northward of it, he obferved there was another separation in the Eastern chain of mountains, through which he supposed the river took a North East direction; but it seemed rather more probable that this was only another branch, and that the main channel kept its Northern direction, between the two ridges or chains of mountains before mentioned. He found that these two ridges, as they extended to the North, inclined more and more to each other, but never appeared to close; nor was any elevated land feen between them, only low land, part woody, and part clear.

All hopes of finding a passage were now given up. But as the ebb was almost spent, and we could not return against the flood, I thought I might as well take the advantage of the

香丸.

the latter, to get a nearer view of the Eastern branch; and, by that means, finally to determine whether the low land on the East fide of the river was an island, as we had supposed, or not. With this purpose in view, we weighed with the first of the flood, and, having a faint breeze at North East, flood over for the Eastern shore, with boats ahead, sounding. Our depth was from twelve to five fathoms; the bottom a hard gravel, though the water was exceedingly muddy. At eight o'clock, a fresh breeze sprung up at East, blowing in an opposite direction to our course; so that I despaired of reaching the entrance of the river, to which we were plying up, before high-water. But thinking that what the ships could not do, might be done by boats, I dispatched two. under the command of Lieutenant King, to examine the tides, and to make fuch other observations as might give us fome infight into the nature of the river.

At ten o'clock, finding the ebb begun, I anchored in nine fathoms water, over a gravelly bottom. Observing the tide to be too strong for the boats to make head against it, I made a fignal for them to return on board, before they had got half way to the entrance of the river they were fent to examine, which bore from us South 80° East, three leagues distant. The principal information gained by this tide's work, was the determining that all the low land, which we had supposed to be an island or islands, was one continued tract, from the banks of the great river, to the foot of the mountains, to which it joined; and that it terminated at the South entrance of this Eastern branch, which I shall distinguish by the name of River Turnagain. On the North side of this river, the low land again begins, and stretches out from the foot of the mountains, down to the banks of the great river; fo that, before the river Turnagain, it forms a

1778. June. 1778. June. large bay, on the South fide of which we were now at anchor; and where we had from twelve to five fathoms, from half-flood to high-water.

After we had entered the bay, the flood fet strong into the river Turnagain; and ebb came out with still greater force; the water falling, while we lay at anchor, twenty feet upon a perpendicular. These circumstances convinced me, that no passage was to be expected by this side river, any more than by the main branch. However, as the water during the ebb, though very considerably fresher, had still a strong degree of saltness, it is but reasonable to suppose, that both these branches are navigable by ships, much farther than we examined them; and that by means of this river, and its several branches, a very extensive inland communication lies open. We had traced it as high as the latitude of 61° 30′, and the longitude of 210°; which is seventy leagues, or more, from its entrance, without seeing the least appearance of its source.

If the discovery of this great river \*, which promises to vie with the most considerable ones already known to be capable of extensive inland navigation, should prove of use either to the present, or to any future age, the time we spent in it ought to be the less regretted. But to us, who had a much greater object in view, the delay thus occasioned was an essential loss. The season was advancing apace. We knew not how far we might have to proceed to the South; and we were now convinced, that the continent of North America extended farther to the West, than, from the mo-

<sup>\*</sup> Captain Cook having here left a blank which he had not filled up with any particular name, Lord Sandwich directed, with the greatest propriety, that it should be called Gook's River.

1778. June:

dern most reputable charts, we had reason to expect. This made the existence of a passage into Bassin's or Hudson's Bays less probable; or, at least, shewed it to be of greater extent. It was a satisfaction to me, however, to reslect, that, if I had not examined this very considerable inlet, it would have been assumed, by speculative fabricators of geography, as a fact, that it communicated with the sea to the North, or with Bassin's or Hudson's Bay to the East; and been marked, perhaps, on future maps of the world, with greater precision, and more certain signs of reality, than the invisible, because imaginary, Straits of de Fuca, and de Fonte.

In the afternoon, I fent Mr. King again, with two armed boats, with orders to land, on the Northern point of the low land, on the South East side of the river; there to display the slag; to take possession of the country and river, in his Majesty's name; and to bury in the ground a bottle, containing some pieces of English coin, of the year 1772, and a paper, on which was inscribed the names of our ships, and the date of our discovery. In the mean time, the ships twere got under sail, in order to proceed down the river. The wind still blue fresh, Easterly; but a calm ensued, not long after we were under way; and the flood-tide meeting us off the point where Mr. King landed (and which thence got the name of Point Possession), we were obliged to drop anchor in six fathoms water, with the point bearing South, two miles distant.

When Mr. King returned, he informed me, that as he approached the shore, about twenty of the natives made their appearance, with their arms extended; probably, to express thus their peaceable disposition, and to shew that they were

1778. June. without weapons. On Mr. King's, and the gentlemen with him, landing, with musquets in their hands, they seemed alarmed, and made figns expressive of their request to lay them down. This was accordingly done; and then they fuffered the gentlemen to walk up to them, and appeared to be cheerful and fociable. They had with them a few pieces of fresh salmon, and several dogs. Mr. Law, surgeon of the Discovery, who was one of the party, having bought one of the latter, took it down toward the boat, and shot it dead, in their fight. This feemed to furprize them exceedingly; and, as if they did not think themselves safe in such company, they walked away; but it was foon after discovered, that their spears, and other weapons, were hid in the bushes close behind them. Mr. King also informed me, that the ground was fwampy, and the foil poor, light, and black. It produced a few trees and shrubs; such as pines, alders, birch, and willows; rose and currant bushes; and a little grafs; but they faw not a fingle plant in flower.

Tuesday 2.

We weighed anchor, as foon as it was high water; and, with a faint breeze Southerly, flood over to the West shore, where the return of the flood obliged us to anchor early next morning. Soon after, several large, and some small canoes, with natives, came off, who bartered their skins; after which they sold their garments, till many of them were quite naked. Amongst others, they brought a number of white hair or rabbit skins; and very beautiful reddish ones of foxes; but there were only two or three skins of otters. They also sold us some pieces of salmon and halibut. They preferred iron to every thing else offered to them in exchange. The lip-ornaments did not seem so frequent amongst them, as at Prince William's Sound; but they had more of those which pass through the nose, and, in general, these

these were also much longer. They had, however, a greater quantity of a kind of white and red embroidered work on fome parts of their garments, and on other things, fuch as their quivers, and knife-cases.

1778. June.

At half past ten, we weighed with the first of the ebb, and having a gentle breeze at South, plied down the river; in the doing of which, by the inattention and neglect of the man at the lead, the Refolution struck, and stuck fast on a bank, that lies nearly in the middle of the river, and about two miles above the two projecting bluff points before men-This bank was, no doubt, the occasion of that very strong rippling, or agitation of the stream, which we had observed when turning up the river. There was not less than twelve feet depth of water about the ship, at the lowest of the ebb; but other parts of the bank were dry. As foon as the ship came aground, I made a fignal for the Discovery to anchor. She, as I afterward understood, had been near ashore on the West side of the bank. As the flood-tide came in, the ship floated off, soon after five o'clock in the afternoon, without receiving the least damage, or giving us any trouble; and, after flanding over to the West shore, into deep water, we anchored to wait for the ebb, as the wind was still contrary.

We weighed again with the ebb, at ten o'clock at night; and, between four and five next morning, when the tide was Wednet. 3. finished, once more cast anchor about two miles below the bluff point, on the West shore, in nineteen fathoms water. A good many of the natives came off, when we were in this station, and attended upon us all the morning. Their company was very acceptable; for they brought with them a large quantity of very fine falmon, which they exchanged for fuch

1778. June. fuch trifles as we had to give them. Most of it was split ready for drying; and several hundred weight of it was procured for the two ships.

In the afternoon, the mountains, for the first time since our entering the river, were clear of clouds; and we discovered a volcano in one of those on the West side. It is in the latitude of 60° 23'; and is the first high mountain to the North of Mount St. Augustine. The volcano is on that side of it that is next the river, and not far from the summit. It did not now make any striking appearance, emitting only a white smoke, but no fire.

briday 5.

The wind remaining Southerly, we continued to tide it down the river; and, on the 5th, in the morning, coming to the place where we had loft our kedge-anchor, made an attempt to recover it, but without fuccess. Before we left this place, fix canoes came off from the East shore; some conducted by one, and others by two men. They remained at a little distance from the ships, viewing them, with a kind of filent furprize, at least half an hour, without exchanging a fingle word with us, or with one another. At length, they took courage, and came along fide; began to barter with our people; and did not leave us till they had parted with every thing they brought with them, confifting of a few skins and some salmon. And here it may not be improper to remark, that all the people we had met with in this river, feemed, by every firiking inflance of refemblance, to be of the fame nation with those who inhabit Prince William's Sound, but differing effentially from those of Nootka, or King George's Sound, both in their perfons and language. The language of these is rather more guttural;

tural; but, like the others, they speak strongly and distinct, in words which feem fentences.

I have before observed, that they are in possession of iron; that is, they have the points of their spears and knives of this metal; and some of the former are also made of copper. Their spears are like our spontoons; and their knives, which they keep in sheaths, are of a considerable length. These with a few glass beads, are the only things we saw amongst them that were not of their own manufacture. I have already offered my conjectures from whence they derive their foreign articles; and shall only add here, that, if it were probable that they found their way to them from fuch of their neighbours with whom the Ruffians may have effablished a trade, I will be bold to fay, the Russians themfelves have never been amongst them: for if that had been the case, we should hardly have found them clothed in such valuable skins as those of the sea-otter.

There is not the least doubt, that a very beneficial fur trade might be carried on with the inhabitants of this vast coaft. But unless a Northern passage should be found practicable, it feems rather too remote for Great Britain to receive any emolument from it. It must, however, be obferved, that the most valuable, or rather the only valuable skins, I faw on this West side of America, were those of the fea-otter. All their other skins seemed to be of an inferior quality; particularly those of their foxes and martins. It must also be observed, that most of the skins, which we purchased, were made up into garments. However, some of these were in good condition; but others were old and ragged enough; and all of them very loufy. But as these poor people make no other use of skins but for clothing them-

VOL. II.

3 F

felves.

1778. June. felves, it cannot be supposed that they are at the trouble of dressing more of them than are necessary for this purpose. And, perhaps, this is the chief use for which they kill the animals; for the sea and the rivers seem to supply them with their principal articles of food. It would, probably, be much otherwise, were they once habituated to a constant trade with foreigners. This intercourse would increase their wants, by introducing them to an acquaintance with new luxuries; and, in order to be enabled to purchase these, they would be more assiduous in procuring skins, which they would soon discover to be the commodity most sought for; and a plentiful supply of which, I make no doubt, would be had in the country.

It will appear, from what has been faid occasionally of the tide, that it is considerable in this river, and contributes very much to facilitate the navigation of it. It is high water in the stream, on the days of the new and full moon, between two and three o'clock; and the tide rises, upon a perpendicular, between three and four fathoms. The reason of the tide's being greater here, than at other parts of this coast, is easily accounted for. The mouth of the river being situated in a corner of the coast, the slood that comes from the ocean is forced into it by both shores, and by that means swells the tide to a great height. A view of the chart will illustrate this.

The variation of the compass was 25° 40' East.

## CHAP. VII.

Discoveries after leaving Cook's River.—Island of St. Hermogenes.—Cape Whitfunday.—Cape Greville. — Cape Barnabas. — Two-beaded Point. — Trinity Island. — Beering's Foggy Island.—A beautiful bird described.—Kodiak and the Schumagin Islands .- A Russian Letter brought on board by a Native.—Conjectures about it.— Rock Point .- Halibut Island .- A Volcano Mountain .-Providential Escape.—Arrival of the Ships at Oonalaschka.—Intercourse with the Natives there.—Another Russian Letter .- Samganoodha Harbour described.

A S foon as the ebb tide made in our favour, we weighed, and, with a light breeze, between West South West, and South South West, plied down the river, till the flood obliged us to anchor again. At length, about one o'clock, next morning, a Saturday 6. fresh breeze sprung up at West, with which we got under fail, and, at eight, passed the Barren Islands, and stretched away for Cape St. Hermogenes. At noon, this Cape bore South South East, eight leagues distant; and the passage between the island of that name, and the main land, bore South. For this paffage I fleered, intending to go through it. But foon after the wind failed us; and we had baffling light airs from the Eastward; fo that I gave up my defign of carrying the ships between the Island and the main.

1778. June. At this time, we faw feveral columns of fmoke, on the coast of the continent, to the Northward of the passage; and, most probably, they were meant as signals to attract us thither. Here the land forms a bay, or perhaps a harbour; off the North West point of which lies a low, rocky island. There are also some other islands of the same appearance, scattered along the coast, between this place and Point Banks.

At eight in the evening, the island of St. Hermogenes extended from South half East, to South South East, a quarter East; and the rocks that lie on the North side of it bore South East, three miles distant. In this situation, we had forty fathoms water over a bottom of sand and shells. Soon after, on putting over hooks and lines, we caught several halibut.

Sunday 7.

At midnight, being past the rocks, we bore up to the Southward; and, at noon, St. Hermogenes bore North, four leagues distant. At this time, the Southernmost point of the main land, within or to the Westward of St. Hermogenes, lay North half West, distant five leagues. This promontory, which is fituated in the latitude of 58° 15', and in the longitude of 207° 24', was named, after the day, Cape Whitfunday. A large bay, which lies to the West of it, obtained the name of Whitfuntide Bay. The land on the East fide of this bay, of which Cape Whitfunday is the Southern point, and Point Banks the Northern one, is, in all respects, like the island of St. Hermogenes; seemingly deftitute of wood, and partly free from fnow. It was fupposed to be covered with a mossy substance, that gave it a brownish cast. There were some reasons to think it was an island. If this be so, the last mentioned bay is only the strait or passage that separates it from the main land.

1778. June.

Between one and two in the afternoon, the wind, which had been at North East, shifted at once to the Southward. It was unfettled till fix, when it fixed at South, which was the very direction of our course; so that we were obliged to ply up the coast. The weather was gloomy, and the air dry, but cold. We flood to the Eastward till midnight; then tacked, and stood in for the land; and, between feven and eight in the morning of the 8th, we were within four miles Monday 8. of it, and not more than half a league from some funken rocks, which bore West South West. In this situation we tacked in thirty-five fathoms water, the island of St. Hermogenes bearing North, 20° East, and the Southernmost land in fight, South.

In flanding in for this coast, we croffed the mouth of Whitfuntide Bay, and faw land all round the bottom of ir; fo that either the land is connected, or else the points lock in, one behind another. I am more inclined to think, that the former is the case; and that the land, East of the bay, is a part of the continent. Some small islands lie on the West of the bay. The sea-coast to the Southward of it is rather low, with projecting rocky points, between which are fmall bays or inlets. There was no wood, and but little fnow upon the coast; but the mountains, which lie at some distance inland, were wholly covered with the latter. We stood off till noon; then tacked, and flood in for the land. The latitude, at this time, was 57° 521'; Cape St. Hermogenes bore North, 30° West, eight leagues distant; and the Southernmost part of the coast in fight, the same that was seen before, bore South West, ten leagues distant. The land here forms a point, which was named Cape Greville. It lies in

the latitude of 57° 33', and in the longitude of 207° 15'; and is distant sifteen leagues from Cape St. Hermogenes, in the direction of South, 17° West.

Tuesday 9. Wednes. 10. Thursday 11.

The three following days we had almost constant misty weather, with drizzling rain; so that we seldom had a sight of the coast. The wind was South East by South, and South South East, a gentle breeze, and the air raw and cold. With this wind and weather, we continued to ply up the coast, making boards of six or eight leagues each. The depth of water was from thirty to sifty-sive fathoms, over a coarse, black sandy bottom.

Friday 12.

The fog clearing up, with the change of the wind to South West, in the evening of the 12th, we had a fight of the land bearing West, twelve leagues distant. We flood in for it early next morning. At noon we were not above three miles from it; an elevated point, which obtained the name of Cape Barnabas, lying in the latitude of 57° 13' bore North North East half East, ten miles distant; and the coast extended from North, 42° East, to West South West. The North East extreme was loft in a haze; but the point to the South West, whose elevated summit terminated in two round hills; on that account was called Two headed Point. This part of the coaft, in which are feveral small bays, is composed of high hills and deep vallies; and in fome places we could fee the tops of other hills, beyond those that form the coast; which was but little incumbered with fnow, but had a very barren appearance. Not a tree or bush was to be seen upon it; and, in general, it had a brownish hue, probably the effect of a moffy covering.

I continued to ply to the South West by West, as the coast trended; and, at six in the evening, being midway between

6

Cape Barnabas and Two-headed Point, and two leagues from the shore, the depth of water was fixty-two fathoms. From this station, a low point of land made its appearance beyond Two-headed Point, bearing South, 69° West; and, without it, other land that had the appearance of an island, bore South, 50° West.

1778. June.

At noon, on the 13th, being in latitude 56° 49', Cape St. Bar- Saturday 13. nabas bore North, 52° East; Two-headed Point North, 14° West, seven or eight miles distant; and the coast of the continent extended as far as South, 721 West; and the land seen the preceding evening, and supposed to be an island, now appeared like two islands. From whatever quarter Twoheaded Point was viewed, it had the appearance of being an island; or else it is a peninsula, on each side of which the shore forms a bay. The wind still continued Westerly, a gentle breeze; the weather rather dull and cloudy, and the air sharp and dry.

We were well up with the Southernmost land next morn- Sunday 14. ing, and found it to be an island, which was named Trinity Mand. Its greatest extent is fix leagues in the direction of East and West. Each end is elevated naked land, and in the middle it is low; fo that, at a distance, from some points of view, it affumes the appearance of two islands. It lies in the latitude of 56° 36' and in the longitude of 205°; and between two and three leagues from the continent; which fpace is interspersed with small islands and rocks; but there feemed to be good passage enough, and also safe anchorage... At first, we were inclined to think, that this was Beering's, Foggy Island\*; but its fituation so near the main does not fuite his chart.

<sup>\*</sup> Tumannoi-oftrow, c'est-à-dire, L'iste Nebuleuse. Muller, p. 261.

At eight in the evening, we stood in for the land, till we were within a league of the above-mentioned small islands. The Westernmost part of the continent now in sight, being a low point facing Trinity Island, and which we called Cape Trinity, now bore West North West. Inthis situation, having tacked in fifty-four fathoms water, over a bottom of black sand, we stood over for the island, intending to work up between it and the main. The land to the Westward of Two-headed Point, is not so mountainous as it is to the North East of it, nor does so much snow lie upon it. There are, however, a good many hills considerably elevated; but they are disjoined by large tracts of slat land that appeared to be perfectly destitute of wood, and very barren.

As we were standing over toward the island, we met two men in a small canoe, paddling from it to the main. from approaching us, they feemed rather to avoid it. The wind now began to incline to the South; and we had reafon to expect, that it would foon be at South Eaft. Experience having taught us, that a South Eafterly wind was here generally, if not always, accompanied by a thick fog, I was afraid to venture through between the island and the continent, lest the passage should not be accomplished before night, or before the thick weather came on; when we should be obliged to anchor, and, by that means, lofe the advantage of a fair wind. These reasons induced me to stretch out to fea; and we paffed two or three rocky islots that lie near the East end of Trinity Island. At four in the afternoon, having weathered the island, we tacked, and steered West, Southerly, with a fresh gale at South South East; which, before midnight, veered to the South East; and was, as usual, attended with misty, drizzling, rainy weather.

400

By the course we steered all night, I was in hopes of falling in with the continent in the morning. And, doubtlefs, we should have seen it, had the weather been, in the least, clear; but the fog prevented. Seeing no land at noon, and the gale increasing, with a thick fog and rain, I steered West North West, under such fail as we could easily haul the wind with; being fully fensible of the danger of running before a strong gale in a thick fog, in the vicinity of an unknown coast. It was, however, necessary to run some risk when the wind favoured us; for clear weather, we had found, was generally accompanied with winds from the Weft.

Between two and three in the afternoon, land was feen through the fog, bearing North West, not more than three or four miles distant. Upon this, we immediately hauled up South, close to the wind. Soon after, the two courses were fplit, fo that we had others to bring to the yards: and feveral others of our fails received confiderable damage. At nine, the gale abated; the weather cleared up; and we got fight of the coast again, extending from West by South to North West, about four or five leagues distant. On founding, we found a hundred fathoms water, over a muddy bottom. Soon after, the fog returned, and we faw no more of the land all night.

At four next morning, the fog being now dispersed, we Tuesday 15. found ourselves in a manner surrounded by land; the continent, or what was supposed to be the continent, extending from West South West to North East by North; and some elevated land bearing South East half South; by estimation eight or nine leagues distant. The North East extreme of the main was the fame point of land that we had fallen in

Vol. II.

3 G

with

with during the fog; and we named it Foggy Cape. It lies in latitude 56° 31'. At this time, having had but little wind all night, a breeze fprung up at North West. With this we flood to the Southward, to make the land, feen in that direction, plainer.

At nine o'clock, we found it to be an island of about nine leagues in compass; lying in the latitude of 56° 10', and in the longitude of 202° 45'; and it is diffinguished in our chart by the name of Foggy Island; having reason to believe, from its fituation, that it is the fame which had that name given to it by Beering. At the fame time, three or four islands, lying before a bay, formed by the coast of the main land, bore North by West; a point, with three or four pinnacle rocks upon it, which was called Pinnacle Point, bore North West by West; and a cluster of small islots, or rocks, lying about nine leagues from the coaft, South South Eaft.

At noon, when our latitude was 56° 9', and our longitude 201° 45', these rocks bore South, 58° East, ten miles distant; Pinnacle Point, North North West, distant seven leagues; the nearest part of the main land North West by West, fix leagues distant; and the most advanced land to the South West, which had the appearance of being an island, bore West, a little Southerly. In the afternoon, we had little or no wind; fo that our progress was inconsiderable. At eight in the evening, the coast extended from South West to North North East; the nearest part about eight leagues distant.


Wednes. 17. On the 17th, the wind was between West and North West. a gentle breeze, and fometimes almost calm. The weather was clear, and the air sharp and dry. At noon, the continent extended from South West to North by East; the nearest part seven leagues distant. A large group of islands lying

with a bound of the state of th and the same of th

The property of the transport of the property of the property

and some the control of the control

All the state of t



about the same distance from the continent, extended from South 26° West, to South 52° West.

1778. June.

It was calm great part of the 18th; and the weather was Thursday 18. clear and pleasant. We availed ourselves of this, by making observations for the longitude and variation. The latter was found to be 21° 27' East. There can be no doubt that there is a continuation of the continent between Trinity Island and Foggy Cape, which the thick weather prevented us from feeing. For fome diffance to the South West of that Cape, this country is more broken or rugged than any part we had yet feen, both with respect to the hills themselves. and to the coast, which seemed full of creeks, or small inlets, none of which appeared to be of any great depth. Perhaps, upon a closer examination, some of the projecting points between these inlets will be found to be islands. Every part had a very barren aspect; and was covered with snow. from the fummits of the highest hills, down to a very small diffance from the fea-coaft.

Having occasion to send a boat on board the Discovery, one of the people in her shot a very beautiful bird of the awk kind. It is somewhat less than a duck, and of a black colour, except the fore-part of the head, which is white; and from above and behind each eye arises an elegant yellowish-white crest, revolved backward as a ram's horn. The bill and feet are red. It is, perhaps, the alca monochroa of Steller, mentioned in the History of Kamtschatka\*. I think the first of these birds was seen by us, a little to the Southward of Cape St. Hermogenes. From that time, we generally saw some of them every day; and sometimes in large

\* P. 153. Eng. Trans.

3 G 2

flocks.

flocks. Besides these, we daily saw most of the other seabirds, that are commonly found in other Northern oceans; such as gulls, shags, pussins, sheerwaters; and sometimes ducks, geese, and swans. And seldom a day passed without seeing seals, whales, and other large sish.

Friday 19.

In the afternoon, we got a light breeze of wind Southerly, which enabled us to steer West, for the channel that appeared between the islands and the continent; and, at day break next morning, we were at no great distance from it, and found several other islands, within those already seen by us, of various extent both in height and circuit. But between these last islands, and those before seen, there seemed to be a clear channel, for which I steered, being afraid to keep the coast of the continent aboard, lest we should mistake some point of it for an island, and, by that means, be drawn into some inlet, and lose the advantage of the fair wind, which at this time blew.

I therefore kept along the Southernmost chain of islands; and at noon we were in the latitude of 55° 18′, and in the narrowest part of the channel, formed by them and those which lie along the continent, where it is about a league and a half, or two leagues over. The largest island in this group was now on our left, and is distinguished by the name of Kodiak\*, according to the information we afterward received. I left the rest of them without names. I believe them to be the same that Beering calls Schumagin's Islands†; or those islands which he called by that name, to be a part of them; for this group is pretty extensive. We

<sup>\*</sup> See an Account of Kodiak, in Stæhlin's New Northern Archipelago, p. 30-39.

<sup>+</sup> See Muller's Decouvertes dss Ruffes, p. 262-277.

faw islands as far to the Southward as an island could be feen. They commence in the longitude of 200° 15' East, and extend a degree and a half, or two degrees, to the Westward. I cannot be particular; as we could not distinguish all the islands from the coast of the continent. Most of these islands are of a good height, very barren and rugged; abounding with rocks and steep cliss, and exhibiting other romantic appearances. There are several snug bays and coves about them; streams of fresh water run from their elevated parts; some drift wood was sloating around; but not a tree or bush was to be seen growing on the land. A good deal of snow still lay on many of them; and the parts of the continent, which shewed themselves between the innermost islands, were quite covered with it.

At four in the afternoon, we had passed all the islands that lay to the Southward of us; the Southernmost, at this time, bearing South 3° East, and the Westernmost point of land now in sight, South 82° West. For this point we steered, and passed between it and two or three elevated rocks that lie about a league to the East of it.

Some time after we had got through this channel, in which we found forty fathoms water, the Difcovery, now two miles aftern, fired three guns, and brought to, and made the fignal to speak with us. This alarmed me not a little; and as no apparent danger had been remarked in the passage through the channel, it was apprehended that some accident, such as springing a leak, must have happened. A boat was immediately sent to her; and in a short time returned with Captain Clerke. I now learned from him, that some natives, in three or four canoes, who had been following the ship for some time, at length got under his stern.

One

One of them then made many figns, taking off his cap, and bowing, after the manner of Europeans. A rope being handed down from the ship, to this he fastened a small thin wooden case or box; and having delivered this safe, and spoken something, and made some more signs, the canoes dropped aftern, and left the Difcovery. No one on board her had any fuspicion that the box contained any thing till after the departure of the canoes, when it was accidentally opened, and a piece of paper was found, folded up carefully, upon which fomething was written in the Russian language, as was supposed. The date 1778 was prefixed to it; and, in the body of the written note, there was a reference to the year 1776. Not learned enough to decypher the alphabet of the writer, his numerals marked fufficiently that others had preceded us in vifiting this dreary part of the globe, who were united to us by other ties besides those of our common nature: and the hopes of foon meeting with fome of the Russian traders, could not but give a fensible satisfaction to those who had, for fuch a length of time, been conversant with the favages of the Pacific Ocean, and of the continent of North America.

Captain Clerke was, at first, of opinion, that some Russians had been shipwrecked here; and that these unfortunate persons, seeing our ships pass, had taken this method to inform us of their situation. Impressed with humane sentiments, on such an occasion, he was desirous of our stopping till they might have time to join us. But no such idea occurred to me. It seemed obvious, that if this had been the case, it would have been the first step taken by such shipwrecked persons, in order to secure to themselves, and to their companions, the relief they could not but be solicitous about, to send some of their body off to the ships in the ca-

1778.

noes. For this reason, I rather thought that the paper contained a note of information, left by fome Ruslian trader, who had lately been amongst these islands, to be delivered to the next of their countrymen who should arrive; and that the natives, feeing our thips pass, and supposing us to be Russians, had resolved to bring off the note, thinking it might induce us to flop. Fully convinced of this, I did not flay to inquire any farther into the matter; but made fail, and flood away to the Westward, along the coast: perhaps I should fay along the islands; for we could not pronounce, with certainty, whether the nearest land, within us, was continent or islands. If not the latter, the coast here forms fome tolerably large and deep bays.

We continued to run all night with a gentle breeze at North East; and, at two o'clock next morning, some Saturday 201 breakers were feen within us, at the distance of two miles. Two hours after, others were feen ahead; and, on our larboard bow, and between us and the land, they were innumerable. We did but just clear them, by holding a South courfe. These breakers were occasioned by rocks; some of which were above water. They extend feven leagues from the land; and are very dangerous, especially in thick weather, to which this coast feems much subject. At noon, we had just got on their outside; and, by observation, we were in the latitude of 54° 44', and in the longitude of 198°. The nearest land, being an elevated bluff point, which was called Rock Point, bore North, feven or eight leagues diffant; the Westernmost part of the main, or what was supposed to be the main, bore North 80° West; and a round hill, without, which was found to be an island, and was called Halibut-bead, bore South 65° West, thirteen leagues distant.

On the 21st at noon, having made but little progress, on account of faint winds and calms, Halibut-head, which lies in the latitude of 54° 27′, and in the longitude of 197°, bore North 24° West; and the island on which it is, and called Halibut Island, extended from North by East, to North West by West, two leagues distant. This island is seven or eight leagues in circuit; and, except the head, the land of it is low and very barren. There are several small islands near it, all of the same appearance; but there seemed to be a passage between them and the main, two or three leagues broad.

The rocks and breakers, before mentioned, forced us fo far from the continent, that we had but a distant view of the coast between Rock Point and Halibut Island. Over this and the adjoining islands we could see the main land covered with fnow; but, particularly, fome hills, whose elevated tops were feen, towering above the clouds, to a most stupendous height. The most South Westerly of these hills was discovered to have a volcano, which continually threw up vast columns of black smoke. It stands not far from the coast; and in the latitude of 54° 48', and the longitude of 195° 45'. It is also remarkable, from its figure, which is a complete cone; and the volcano is at the very fummit. We feldom faw this (or indeed any other of thefe mountains) wholly clear of clouds. At times, both base and fummit would be clear; when a narrow cloud, fometimes two or three, one above another, would embrace the middle, like a girdle; which, with the column of fmoke, rifing perpendicular to a great height out of its top, and fpreading before the wind into a tail of vaft length, made a very picturefque appearance. It may be worth remarking, that the wind, at the height to which the smoke of this

volcano reached, moved fometimes in a direction contrary to what it did at fea, even when it blew a fresh gale.

1778. June.

In the afternoon, having three hours calm, our people caught upward of a hundred halibuts, some of which weighed a hundred pounds, and none lefs than twenty pounds. This was a very feafonable refreshment to us. In the height of our fishing, which was in thirty-five fathoms water, and three or four miles from the shore, a small canoe, conducted by one man, came to us from the large ifland. On approaching the ship, he took off his cap, and bowed, as the other had done, who vifited the Difcovery the preceding day. It was evident, that the Ruffians must have a communication and traffic with these people; not only from their acquired politeness, but from the note before mentioned. But we had now a fresh proof of it; for our present visiter wore a pair of green cloth breeches, and a jacket of black cloth, or fluff, under the gut-shirt or frock of his own country. He had nothing to barter, except a grey fox ikin, and fome fishing implements or harpoons; the heads of the shafts of which, for the length of a foot, or more, were neatly made of bone, as thick as a walking-cane, and carved. He had with him a bladder, full of fomething, which we supposed to be oil; for he opened it, took a mouthful, and then fastened it again.

His canoe was of the fame make with those we had seen before; but rather smaller. He used the double-bladed paddle, as did also those who had visited the Discovery. In his size and seatures, he exactly resembled those we saw in Prince William's Sound, and in the Great River; but he was quite free from paint of any kind; and had the perforation of his lip made in an oblique direction, without any orna-

ment in it. He did not feem to understand any of the words commonly used by our visiters in the Sound, when repeated to him. But, perhaps, our faulty pronunciation, rather than his ignorance of the dialect, may be inferred from this.

The weather was cloudy and hazy, with, now and then, Monday 22. funshine, till the afternoon of the 22d, when the wind came round to the South East, and, as usual, brought thick rainy weather. Before the fog came on, no part of the main land was in fight, except the volcano, and another mountain close by it. I continued to fleer West till seven in the evening. when, being apprehensive of falling in with the land in thick weather, we hauled the wind to the Southward, till Tuesday 23. two o'clock next morning, and then bore away again

West. We made but little progress, having the wind variable, and but little of it, till at last it fixed in the Western board, and at five in the afternoon, having a gleam of funshine, we faw land bearing North 59° West, appearing in hillocks like islands.

Wednef. 24.

At fix in the morning of the 24th, we got a fight of the continent; and at nine it was feen extending from North East by East, to South West by West, half West; the nearest part about four leagues distant. The land to the South West proved to be islands; the same that had been seen the preceding evening. But the other was a continuation of the continent, without any islands to obstruct our view of it. In the evening, being about four leagues from the shore, in forty-two fathoms water, having little or no wind, we had recourse to our hooks and lines; but only two or three small cod were caught.

419

June. Thurfday 25.

The next morning we got a breeze Eafterly; and, what was uncommon, with this wind, clear weather; fo that we not only faw the volcano, but other mountains, both to the East and West of it, and all the coast of the main land under them, much plainer than at any time before. It extended from North East by North, to North West half West, where it feemed to terminate. Between this point and the islands without it, there appeared a large opening, for which I fleered, till we raifed land beyond it. This land, although we did not perceive that it joined the continent, made a paffage through the opening very doubtful. It also made it doubtful, whether the land which we faw to the South West, was infular or continental; and, if the latter, it was obvious that the opening would be a deep bay or inlet, from which, if once we entered it with an Easterly wind, it would not be so easy to get out. Not caring, therefore, to trust too much to appearances, I fleered to the Southward. Having thus got without all the land in fight, I then steered West. in which direction the islands lay; for such we found this land to be.

By eight o'clock we had passed three of them, all of a good height. More of them were now feen to the Westward; the South Westernmost part of them bearing West The weather, in the afternoon, became North West. gloomy, and at length turned to a mist; and the wind blew fresh at East. I therefore, at ten at night, hauled the wind to the Southward till day-break, when we refumed our Friday 26. courfe to the West.

Day-light availed us little; for the weather was fo thick, that we could not fee a hundred yards before us; but as the wind was now moderate, I ventured to run. At half

past four, we were alarmed at hearing the sound of breakers on our larboard bow. On heaving the lead, we found twenty-eight fathoms water; and the next cast, twenty-sive. I immediately brought the ship to, with her head to the Northward, and anchored in this last depth, over a bottom of coarse sand; calling, the Discovery, she being close by us, to anchor also.

A few hours after, the fog having cleared away a little, it appeared that we had escaped very imminent danger. We found ourselves three quarters of a mile from the North East side of an island, which extended from South by West half West, to North by East half East, each extreme about a league distant. Two elevated rocks, the one bearing South by East, and the other East by South, were about half a league each from us, and about the same distance from each other. There were several breakers about them; and yet Providence had, in the dark, conducted the ships through, between these rocks, which I should not have ventured in a clear day, and to such an anchoring-place, that I could not have chosen a better.

Finding ourselves so near land, I sent a boat to examine what it produced. In the afternoon she returned; and the officer, who commanded her, reported, that it produced some tolerably good grass, and several other small plants; one of which was like pursiain, and eat very well, either in soups, or as a sallad. There was no appearance of shrubs or trees; but on the beach were a few pieces of drift-wood. It was judged to be low-water between ten and eleven o'clock; and we found, where we lay at anchor, that the flood-tide came from the East or South East.

In the night, the wind blew fresh at South; but was more moderate toward the morning, and the fog partly difperfed. Having weighed at feven o'clock, we fleered to the Northward, between the island under which we had anchored, and another fmall one near it. The channel is not above a mile broad; and before we were through it, the wind failed, and we were obliged to anchor in thirtyfour fathoms water. We had now land in every direction. That to the South, extended to the South West, in a ridge of mountains; but our fight could not determine whether it composed one or more islands. We afterward found it to be only one island, and known by the name of Oonalashka. Between it, and the land to the North, which had the appearance of being a group of islands, there seemed to be a channel, in the direction of North West by North. On a point, which bore West from the ship, three quarters of a mile distant, were several natives, and their habitations. To this place we faw them tow in two whales, which we supposed they had just killed. A few of them, now and then, came off to the ships, and bartered a few trifling things with our people; but never remained above a quarter of an hour at a time. On the contrary, they rather feemed fly; and yet, we could judge that they were no strangers to vessels, in some degree, like ours. They behaved with a degree of politeness uncommon to favage tribes.

At one o'clock in the afternoon, having a light breeze at North East, and the tide of slood in our favour, we weighed, and steered for the channel above mentioned, in hopes, after we were through, of finding the land trend away to the Northward, or, at least, a passage out to sea, to the West. For we supposed ourselves, as it really happened, to be amongst islands, and not in an inlet of the continent.

We had not been long under fail, before the wind veered to the North, which obliged us to ply. The foundings were from forty to twenty-feven fathoms, over a bottom of fand and mud. In the evening, the ebb making against us, we anchored about three leagues from our last station, with the passage bearing North West.

Sunday 28.

At day-break, the next morning, we weighed, with a light breeze at South, which carried us up to the paffage, when it was fucceeded by variable light airs from all directions. But as there run a rapid tide in our favour, the Resolution got through before the ebb made. The Discovery was not fo fortunate. She was carried back, got into the race; and had fome trouble to get clear of it. As foon as we were through, the land, on one fide, was found to trend West and South West; and that on the other fide to trend North. This gave us great reason to hope, that the continent had here taken a new direction, which was much in our favour. Being in want of water, and perceiving that we run fome risk of driving about in a rapid tide, without wind to govern the ship, I stood for a harbour, lying on the South side of the pasfage; but we were very foon driven past it; and, to prevent being forced back through the passage, came to an anchor in twenty eight fathoms water, pretty near the Southern shore, out of the reach of the strong tide. And yet, even here, we found it to run full five knots and an half in the hour.

While we lay here, feveral of the natives came off to us, each in a canoe; and bartered a few fishing implements for tobacco. One of them, a young man, overfet his camoe, while along-fide of one of our boats. Our people caught

Junes.

caught hold of him; but the canoe went adrift, and, being picked up by another, was carried ashore. The youth, by this accident, was obliged to come into the ship; and he went down into my cabin, upon the first invitation, without expressing the least reluctance, or uneasiness. His dress was an upper garment, like a shirt, made of the large gut of some sea-animal, probably the whale; and an under garment of the same shape, made of the skins of birds, dressed with the feathers on, and neatly fewed together; the feathered fide being worn next his skin. It was mended, or patched, with pieces of filkstuff; and his cap was ornamented with two or three forts of glass beads. His own clothes being wet, I gave him others, in which he dreffed himfelf, with as much eafe as I could have done. From his behaviour, and that of fome others, we were convinced that these people were no firangers to Europeans, and to some of their customs. But there was fomething in our fhips that greatly excited their curiofity; for fuch as could not come off in canoes, affembled on the neighbouring hills to look at them.

At low water, having weighed and towed the ship into the harbour, we anchored there in nine fathoms water, over a bottom of sand and mud. The Discovery got in soon after. A launch was now sent for water; and a boat to draw the seine; but we caught only sour trout, and a few other small sish.

Soon after we anchored, a native of the island brought on board such another note as had been given to Captain Clerke. He presented it to me; but it was written in the Russian language, which, as already observ-

ed, none of us could read. As it could be of no use to me, and might be of consequence to others, I returned it to the bearer, and dismissed him with a few presents; for which he expressed his thanks, by making several low bows as he retired.

Monday 29.


In walking, next day, along the shore, I met with a group of natives of both sexes, seated on the grass, at a repast, consisting of raw sish, which they seemed to eat with as much relish as we should a turbot, served up with the richest sauce. By the evening we had completed our water, and made such observations as the time and weather would permit. I have taken notice of the rapidity of the tide without the harbour; but it was inconsiderable within. It was low water at noon; and high water at half past six in the evening; and the water rose, upon a perpendicular, three feet four inches; but there were marks of its sometimes rising a foot higher.

July. Thursday 2. Thick fogs, and a contrary wind, detained us till the 2d of July; which afforded an opportunity of acquiring fome knowledge of the country, and of its inhabitants. The refult of our observations will be mentioned in another place. At present, I shall only describe the harbour.

It is called, by the natives, Samganoodha; and is fituated on the North fide of Oonalashka, in the latitude of 53° 55', in the longitude of 193° 30'; and in the strait, or passage, that separates this island from those that lie to the North of it, and whose position before the harbour shelters it from the winds that blow from that quarter. It runs in, South by West, about four miles, and is about a

mile





mile broad at the entrance; narrowing toward the head, where its breadth is not above a quarter of a mile, and where ships can lie land-locked, in feven, fix, and four fathoms water. Great plenty of good water may be eafily got; but not a fingle flick of wood of any fize.

prosti at the comance; narrowing noward the head.

## CHAP. VIII.

where those can lie iand locked, in fever tixt and four

Progress Northward, after leaving Oonalashka.—The Islands Oonella and Acootan.—Ooneemak.—Shallowness of the Water along the Coast.—Bristol Bay.—Round Island.—Calm Point.—Cape Newenham.—Lieutenant Williamson lands, and his Report.—Bristol Bay, and its Extent.—The Ships obliged to return, on account of Shoals.—Natives come off to the Ships.—Death of Mr. Anderson; his Character; and Island named after him.—Point Rodney.—Sledge Island, and Remarks on landing there —King's Island —Cape Prince of Wales, the Western Extreme of America.—Course Westward.—Anchor in a Bay on the Coast of Asia.

July.
Thurfday 2.

East, we steered to the North, meeting with nothing to obstruct us in this course. For, as I observed before, the Island of Oonalashka, on the one side, trended South West; and, on the other, no land was to be seen in a direction more Northerly than North East; the whole of which land was a continuation of the same group of islands which we had fallen in with on the 25th of June. That which lies before Samganoodha, and forms the North East side of the passage through which we came, is called Oonella, and is about seven leagues in circumference. Another island, to the North East of it, is called Accotan, which is considerably larger than Oonella, and hath in it some very high moun-

1778. July.

tains, which were covered with fnow. It appeared, that we might have gone very fafely between these two islands and the continent, the South West point of which opened off the North East point of Acootan, in the direction of North, 60° East; and which proved to be the same point of land we had feen when we quitted the coast of the continent, on the 25th of June, to go without the islands. It is called by the people of these parts Oonemak, and lies in the latitude of 54° 30', and in the longitude of 192° 30'. Over the cape, which, of itself, is high land, is a round elevated mountain, at this time entirely covered with fnow.

At fix in the evening, this mountain bore East, 2° North; and at eight we had no land in fight. Concluding, therefore, that the coast of the continent had now taken a North Easterly direction, I ventured to steer the same course, till one o'clock next morning, when the watch on deck thought Friday 30 they faw land ahead. Upon this we wore, and flood to the South West for two hours, and then resumed our course to the East North East.

At fix o'clock, land was feen ahead, bearing South East. about five leagues diffant. As we advanced, we raifed more and more land, all connected, and feemingly in the direction of our course. At noon, it extended from South South West to East; the nearest part five or fix leagues distant. Our latitude, at this time, was 55° 21', and our longitude 195° 18'. This coast is on the North West side of the volcano mountain; fo that we must have seen it, if the weather had been tolerably clear.

At fix in the evening, after having run eight leagues upon an East by North course from noon, we founded, and 3 I 2 found July.

found forty-eight fathoms, over a bottom of black fand. Being at this time four leagues from the land, the Eastern part in fight bore East South East, and appeared as a high round hummock, seemingly detached from the main.

Saturday 4.

Having continued to fleer East North East all night, at eight in the morning of the 4th, the coast was seen from South South West, and East by South; and at times we could fee high land, covered with fnow, behind it. Soon after, it fell calm, and being in thirty fathoms water, we put over hooks and lines, and caught a good number of fine cod-fish. At noon, having now a breeze from the East, and the weather being clear, we found ourselves fix leagues from the land, which extended from South by West to East by South. The hummock, feen the preceding evening, bore South West by South, ten leagues distant. Our latitude was now 55° 50', and our longitude 197° 3'. A great hollow fwell from West South West, affured us, that there was no main land near, in that direction. I flood to the North till fix in the afternoon, when the wind having veered to South East, enabled us to steer East North East. The coast lay in this direction, and, at noon the next day, was about four leagues distant.

Sunday 5.

Monday 6. Tuesday 7.

Wednef. 8.

On the 6th and 7th, the wind being Northerly, we made but little progress. At eight in the evening of the latter, we were in nineteen fathoms water, and about three or four leagues from the coast, which, on the 8th, extended from South South West to East by North, and was all low land, with a ridge of mountains behind it, covered with snow. It is probable, that this low coast extends, some distance, to the South West; and that such places as we sometimes took for inlets or bays, are only vallies between the mountains.

On

429

On the morning of the 9th, with a breeze at North West, we steered East by North, to get nearer the coast. At noon, we were in the latitude of 57° 49', and in the longitude of 201° Thursday 9. 33', and about two leagues from the land, which extended from South by East to East North East; being all a low coast, with points shooting out in some places, which, from the deck, appeared like islands; but, from the mast-head, low land was feen to connect them. In this fituation, the depth of water was fifteen fathoms, the bottom a fine black fand.

As we had advanced to the North East, we had found the depth of water gradually decreasing, and the coast trending more and more Northerly. But the ridge of mountains behind it, continued to lie in the same direction as those more Westerly; so that the extent of the low land, between the foot of the mountains and the fea coast, insensibly increased. Both high and low grounds were perfectly destitute of wood; but feemed to be covered with a green turf, except the mountains, which were covered with fnow. Continuing to fleer along the coast, with a gentle breeze Westerly, the water gradually shoaled from fifteen to ten fathoms, though we were at the distance of eight or ten miles from the shore. At eight in the evening, an elevated mountain, which had been in fight for some time, bore South East by East, twenty-one leagues distant. Some other mountains, belonging to the fame chain, and much farther distant, bore East 3° North. The coast extended as far as North East half North, where it seemed to terminate in a point, beyond which we hoped and expected, that it would take a more Easterly direction. But soon after, we discovered low land, extending from behind this point, as far as North West

1-78. July. West by West, where it was lost in the horizon; and behind it was high land, that appeared in detached hills.

Thus the fine prospect we had of getting to the North vanished in a moment. I stood on till nine o'clock, for so long it was light, and then the point above mentioned, bore North East half East, about three miles distant. Behind this point is a river, the entrance of which seemed to be a mile broad; but I can say nothing as to its depth. The water appeared discoloured, as upon shoals, but a calm would have given it the same aspect. It seemed to have a winding direction, through the great flat that lies between the chain of mountains to the South East, and the hills to the North West. It must abound with salmon, as we saw many leaping in the sea before the entrance; and some were found in the maws of cod which we had caught. The entrance of this river, distinguished by the name of Bristol River, lies in the latitude of 58° 27', and in the longitude of 201° 55'.

Friday 10.

Having spent the night in making short boards; at day-break on the morning of the 10th, we made sail to the West South West, with a gentle breeze at North East. At eleven o'clock, we thought the coast to the North West terminated in a point, bearing North West by West; and as we had now deepened the water from nine to fourteen fathoms, I steered for the point, ordering the Discovery to keep ahead. But before she had run a mile, she made a signal for shoal water. At that instant, we had the depth of seven fathoms; and before we could get the ship's head the other way, had less than sive; but the Discovery had less than four.

We flood back to the North East, three or four miles; but finding there was a strong tide or current setting to the West South West, that is toward the shoal, we anchored in tenfathoms,

1778. July.

fathoms, over a bottom of fine fand. Two hours after we had anchored, the water had fallen two feet and upward; which proved, that it was the tide of ebb that came from the river above mentioned. We also examined some of the water which we had taken up, and found that it was not half so falt as common sea water. This furnished another proof, that we were before a large river.

At four in the afternoon, the wind shifting to South West, we weighed and stood to the Southward, with boats ahead sounding; and passed over the South end of the shoal, in six fathoms water. We then got into thirteen and sisteen; in which last depth we anchored, at half past eight; some part of the chain of mountains, on the South East shore, in sight, bearing South East half South; and the Westernmost land on the other shore, North West. We had, in the course of the day, seen high land, bearing North, 60° West, by estimation twelve leagues distant.

Having weighed next morning, at two o'clock, with a Saturday II. light breeze at South West by West, we plied to windward till nine; when judging the flood tide to be now made against us, we came to an anchor in twenty-four fathoms. We lay here till one, when the fog, which had prevailed this morning, dispersing, and the tide making in our favour, we weighed and plied to the South West. In the evening, the wind was very variable, and we had some thunder. We had heard none before, since our arrival upon the coast; and this was at a great distance.

The wind having settled again in the South West quarter, in the morning of the 12th, we stood to the North West, and Sunday 12. at ten saw the continent. At noon, it extended from North East by North, to North North West a quarter West; and an elevated

1778. July.

Monday 13.

elevated hill bore North North West, ten leagues distant This proved to be an island, which, from its figure, obtained the name of Round Island. It lies in the latitude of 58° 37', and in the longitude of 200° 6', and feven miles from the continent. In the evening at nine, having flood to the Northward to within three leagues of the shore, we tacked in fourteen fathoms water; the extremes of the coast bearing East South East half East, and West. The wind veering to the North West, enabled us to make a good stretch along shore, till two o'clock in the morning, when we got all at once into fix fathoms water, being at this time two leagues from the shore. After edging off a little, our depth gradually increased, and at noon we had twenty fathoms, when the latitude was 58° 13', and the longitude 199°. Round Island bore North, 5° East; and the West extreme of the coast North, 16° West, seven leagues distant. It is an elevated point, which obtained the name of Calm Point, from our having calm weather when off it. To the North West of Round Island are two or three hillocks, that appeared like islands; and it is possible they may be such; for we had but a distant view of the coast in this place.

Tuefday 14. Wednes. 15.

During the 14th and 15th, our progress was slow, having little wind, and fometimes fo thick a fog, that we could not fee the length of the ship. The foundings were from fourteen to twenty-fix fathoms; and we had tolerable fuccess in fishing, catching cod, and now and then a few Thursday 16. flat fish. At five in the morning of the 16th, the fog having cleared up, we found ourfelves nearer the land than we expected. Calm Point bore North, 72° East, and a point eight leagues from it, in the direction of West, bore North, 3° East, three miles distant. Between these two points, the coast forms a bay, in some parts of which the land was hardly

As

hardly visible from the mast head. There is also a bay on the North West side of this last point, between it and an elevated promontory, which, at this time, bore North, 36° West, sixteen miles distant. At nine, I sent Lieutenant Williamson to this promontory, with orders to land, and see what direction the coast took beyond it, and what the country produced; for, from the ships, it had but a barren appearance. We found here the flood-tide setting strongly to the North West along the coast. At noon it was high-water, and we anchored in twenty-four fathoms, four leagues distant from the shore. At five in the afternoon, the tide making in our favour, we weighed, and drove with it; for there was no wind.

Soon after Mr. Williamson returned, and reported, that he had landed on the point, and, having climbed the highest hill, found, that the farthest part of the coast in fight bore nearly North. He took possession of the country in his Majesty's name, and left on the hill a bottle, in which was inscribed, on a piece of paper, the names of the ships, and the date of the discovery. The promontory, to which he gave the name of Cape Newenham, is a rocky point, of tolerable height, fituated in the latitude of 58° 42', and in the longitude of 197° 36'. Over, or within it, are two elevated hills, rifing one behind the other. The innermoft, or Easternmost, is the highest. The country, as far as Mr. Williamfon could fee, produces neither tree nor shrub. The hills are naked; but on the lower grounds grew grass, and other plants, very few of which were in flower. He faw no other animal but a doe and her fawn; and a dead fea-horse, or cow, upon the beach. Of these animals we had lately feen a great many.

1778. July. As the coast takes a Northerly direction from Cape Newenham, that Cape fixes the Northern limit of the great bay and gulph, lying before the river Bristol, which, in honour of the admiral Earl of Bristol, was named Bristol Bay. Cape Ooneemak is the South limit of this bay; and is distant eighty-two leagues from Cape Newenham, in the direction of South South West.

Friday 17.

About eight in the evening, a light breeze springing up, which fixed at South South East, we steered North West, and North North West, round Cape Newenham, which, at noon next day, bore South by East, distant four leagues. At this time the most advanced land to the Northward bore North, 30° East; our depth of water was seventeen fathoms; and the nearest shore  $3\frac{1}{2}$  leagues distant. We had but little wind all the afternoon; so that, at ten at night, we had only made three leagues upon a North course.

Saturday 18.

We steered North by West till eight the next morning, when, our depth of water decreasing suddenly to five and seven fathoms, we brought to, till a boat from each ship was sent ahead to sound, and then steered North East after them; and at noon we had deepened the water to seventeen fathoms. At this time, Cape Newenham bore South, 9° East, distant eleven or twelve leagues; the North East extreme of the land in sight North, 66° East; and the nearest shore about four or sive leagues distant. Our latitude, by observation, was 59° 16'.

Between this latitude and Cape Newenham, the coast is composed of hills, and low land, and appeared to form several bays. A little before one o'clock, the boats ahead made the signal for meeting with shoal water. It seems they had only two fathoms; and, at the same time, the

thips

1778.

ships were in fix fathoms. By hauling a little more to the Northward, we continued in much the same depth till between five and fix o'clock, when the boats meeting with less and less water, I made the fignal to the Discovery, she being then ahead, to anchor, which we did foon after. In bringing our ship up, the cable parted at the clinch, which obliged us to come to with the other anchor. We rode in fix fathoms water, a fandy bottom, and about four or five leagues from the main-land; Cape Newenham bearing South, seventeen leagues distant. The farthest hills we could fee to the North, bore North East by East; but there was low land stretching out from the high land, as far as North by East. Without this, was a shoal of sand and stones, that was dry at half ebb.

I had fent the two Masters, each in a boat, to found between this shoal and the coast. On their return, they reported, that there was a channel, in which they found fix and feven fathoms water; but that it was narrow and intricate. At low water, we made an attempt to get a hawfer round the loft anchor; but did not fucceed then. However, being determined not to leave it behind me, as long as there was a probability of recovering it, I persevered in my endeavours; and at last succeeded in the evening of the 20th. Monday 20.

While we were thus employed, I ordered Captain Clerke to fend his Master in a boat to look for a passage in the South West quarter. He did so; but no channel was to be found in that direction; nor did there appear to be any way to get clear of these shoals, but to return by the track which had brought us in. For, although by following the channel we were in, we might probably have got farther down the coaft; and though possibly this channel might have led us

at last to the North, clear of the shoals, still the attempt would have been attended with vast risk; and if we should not have fucceeded, there would have been a confiderable loss of time that could ill be spared. These reasons induced me to return by the way in which we came; and fo get without the shoals.

A number of lunar observations made by Mr. King and myfelf, on this, and the four preceding days, and all reduced to the ship's present station, gave the longitude, 197° 45' 48"

197° 26' 48" By the time-keeper it was 59° 37′ 30″ Our latitude was Variation by the A.M. 23° 34′ 3″ mean of three P.M. 22° 19′ 40″ mean 22° 56′ 51″ East.

The Northernmost part of the coast that we could see from this station, I judged to lie in the latitude of 60°. It feemed to form a low point, which obtained the name of Shoal Nefs.

The tide of flood fets to the North, and the ebb to the South. It rifes and falls, upon a perpendicular, five or fix feet; and I reckon it to be high-water, on the full and change days, at eight o'clock.

Tuefday 21.

Having weighed at three in the morning on the 21st, with a light breeze at North North West, we steered back to the Southward, having three boats ahead to direct us. But, notwithstanding this precaution, we found more difficulty in returning than we had in advancing; and at last were obliged to anchor, to avoid running upon a shoal, which had only a depth of five feet. While we lay here, twenty-feven men of the country, each in a canoe, came off to the ships, which they approached with great caution; hollowing

1778. July.

hollowing and opening their arms as they advanced. This, we understood, was to express their pacific intentions. At length fome approached near enough to receive a few trifles that were thown to them. This encouraged the rest to venture along-fide; and a traffic prefently commenced between them and our people; who got dreffes of skins, bows, arrows, darts, wooden vessels, &c.; our visiters taking in exchange for these whatever was offered them. They feemed to be the fame fort of people that we had of late met with all along this coast; wore the same kind of ornaments in their lips and nofes; but were far more dirty, and not fo well clothed. They appeared to be wholly unacquainted with people like us; they knew not the use of tobacco; nor was any foreign article feen in their poffeffion, unless a knife may be looked upon as fuch. This, indeed, was only a piece of common iron fitted in a wooden handle, fo as to answer the purpose of a knife. They, however, knew the value and use of this instrument so well, that it feemed to be the only article they wished for. Most of them had their hair shaved, or cut short off, leaving only a few locks behind, or on one fide. For a covering for the head they wore a hood of skins, and a bonnet which appeared to be of wood. One part of their drefs, which we got from them, was a kind of girdle, very neatly made of skin, with trappings depending from it, and passing between the legs, fo as to conceal the adjoining parts. By the use of such a girdle, it should seem that they sometimes go naked, even in this high latitude; for they hardly wear it under their other clothing.

The canoes were made of skins, like all the others we had lately seen; only with this difference, that these were broader, and the hole in which the man sits, was wider

than

1778. July.

than in any I had before met with. Our boats returning from founding feemed to alarm them; fo that they all left us fooner than probably they would otherwife have done.

Wednes. 22.

It was the 22d in the evening before we got clear of these shoals, and then I durst not venture to steer to the Westward in the night, but fpent it off Cape Newenham; and at day-Thursday 23. break, next morning, steered to the North West, ordering the Discovery to lead. Before we had run two leagues, our depth of water decreased to fix fathoms. Fearing if we continued this course, that we should find less and less water, I hauled to the Southward; the wind being at East, a fresh breeze. This course brought us gradually into eighteen fathoms, and, having that depth, I ventured to fleer a little Westerly; and afterward West, when we at last found twenty-fix fathoms water.

Friday 24.

On the 24th at noon we were, by observation, in the latitude of 58° 7', and in the longitude of 194° 22'. Three leagues to the Westward of this station we had twenty-eight fathoms water, and then fleered West North West, the water gradually deepening to thirty-four fathoms. I would have fleered more Northerly, but the wind having veered in that direction, I could not.

Saturday 25.

Sunday 26.

The 25th in the evening, having a very thick fog, and but little wind, we dropped anchor in thirty fathoms water. Our latitude was now 58° 29', and our longitude 191° 37'. At fix, the next morning, the weather clearing up a little, we weighed, and, with a small breeze at East, steered North; our foundings being from twenty-eight to twenty-five fathoms. After running nine leagues upon this course, the wind returned back to the North, which obliged us to fleer more Westerly.

The weather continued, for the most part, foggy, till to-

ward noon on the 28th, when we had a few hours clear fun-shine; during which we made feveral lunar observations. The mean refult of them, reduced to noon, when the latitude was 59° 55', gave 190° 6' longitude; and the time-keeper gave 189° 59'. The variation of the compass was 18° 40' Eaft. Continuing our Westerly course, the water having now deepened to thirty-fix fathoms, at four o'clock next morning, we discovered land, bearing North West by Wednes. 29-West, fix leagues distant. We stood toward it till half past ten, when we tacked in twenty-four fathoms water; being, at this time, a league from the land, which bore North North West. It was the South East extremity, and formed a perpendicular cliff of considerable height; on which account it was called Point Upright, and lies in the latitude of 60° 17', and in the longitude of 187° 30'. More land was

1778. July. Tuefday 28.

We had baffling light winds all the afternoon, fo that we made but little progress; and the weather was not clear enough to enable us to determine the extent of the land before us. We supposed it to be one of the many islands laid down by Mr. Stæhlin in his map of the New Northern Archipelago; and we expected every moment to fee more of them.

of birds, all as the awk kind before described.

feen to the Westward of the Point; and, at a clear interval. we faw another elevated portion of land, in the direction of West by South; and this feemed to be entirely separated from the other. Here we met with an incredible number

At four in the afternoon of the 30th, Point Upright bore Thursday 30. North West by North, fix leagues distant. About this time, a light breeze springing up at North North West, we stood to the North East till four o'clock next morning, when the wind

1778. July.

August. Saturday 1. wind veering to the Eastward, we tacked, and stood to the North West. Soon after the wind came to South East; and we steered North East by North; which course we continued, with soundings from thirty-sive to twenty fathoms, till next day at noon. At this time we were in the latitude of 60° 58′, and in the longitude of 191°. The wind now veering to North East, I first made a stretch of ten leagues to the North West; and then, seeing no land in that direction, I stood back to the Eastward about sisteen leagues, and met with nothing but pieces of drift-wood. The soundings were from twenty-two to nineteen fathoms.

Sunday 2. Monday 3. Variable, light winds, with showers of rain, prevailed all the 2d; but fixing in the South East quarter, in the morning of the 3d, we refumed our course to the Northward. At noon we were, by observation, in the latitude of 62° 34', our longitude was 192°; and our depth of water fixteen fathoms.

Mr. Anderson, my surgeon, who had been lingering under a consumption for more than twelve months, expired between three and four this afternoon. He was a sensible young man, an agreeable companion, well skilled in his own profession; and had acquired considerable knowledge in other branches of science. The reader of this Journal will have observed how useful an affistant I had found him in the course of the voyage; and had it pleased God to have spared his life, the Public, I make no doubt, might have received from him such communications, on various parts of the natural history of the several places we visited, as would have abundantly shewn, that he was not unworthy of this commendation \*. Soon after he had breathed his last, land

<sup>\*</sup> Mr. Anderson's Journal seems to have been discontinued for about two months before his death; the last date in his MSS, being of the 3d of June.

was feen to the Westward, twelve leagues distant. It was fupposed to be an island; and, to perpetuate the memory of the deceased, for whom I had a very great regard, I named it Anderson's Island. The next day, I removed Mr. Law, the furgeon of the Discovery, into the Resolution, and appointed Mr. Samuel, the Surgeon's first mate of the Resolution, to be Surgeon of the Discovery.

On the 4th, at three in the afternoon, land was feen, ex- Tuefday 4. tending from North North East to North West. We stood on toward it till four o'clock, when, being four or five miles from it, we tacked; and, foon after, the wind falling, we anchored in thirteen fathoms water, over a fandy bottom: being about two leagues from the land, and, by our reckoning, in the latitude of 64° 27', and in the longitude of 194° 18'. At intervals, we could fee the coast extending from East to North West, and a pretty high island, bearing West by North. three leagues distant.

The land before us, which we supposed to be the continent of America, appeared low next the fea; but, inland, it fwelled into hills, which rife, one behind another, to a considerable height. It had a greenish hue, but seemed destitute of wood, and free from fnow. While we lay at anchor, we found that the flood-tide came from the East, and fet to the West, till between ten and eleven o'clock. From that time, till two the next morning, the stream set to the Eastward, and the water fell three feet. The flood ran both stronger and longer than the ebb; from which I concluded, that, besides the tide, there was a Westerly current.

At ten in the morning of the 5th, with the wind at South Wednes. 5. West, we ran down, and anchored between the island and the continent, in feven fathoms water. Soon after, I landed

VOL. II.

3 L

upon

upon the island, accompanied by Mr. King and some others of the officers. I hoped to have had from it a view of the coast and sea to the Westward; but the fog was so thick in that direction, that the prospect was not more extensive than from the ship. The coast of the continent seemed to take a turn to the Northward, at a low point named Point Rodney, which bore from the island North West half West, three or four leagues distant; but the high land, which took a more Northerly direction, was seen a great way farther.

This ifland, which was named Sledge Island, and lies in the latitude of 64° 30', and in the longitude of 193° 57', is about four leagues in circuit. The furface of the ground is composed chiefly of large loose stones, that are, in many places, covered with moss and other vegetables, of which there were above twenty or thirty different forts, and most of them in flower. But I saw neither shrub nor tree, either upon the island, or on the continent. On a small low spot, near the beach where we landed, was a good deal of wild purslain, pease, long-wort, &c.; some of which we took on board for the pot. We faw one fox; a few plovers, and some other small birds; and we met with some decayed huts that were partly built below ground. People had lately been on the island; and it is pretty clear, that they frequently visit it for some purpose or other, as there was a beaten path from the one end to the other. We found, a little way from the shore where we landed, a sledge, which occasioned this name being given to the island. It seemed to be such a one as the Russians in Kamtschatka make use of to convey goods from place to place, over the ice or fnow. It was ten feet long, twenty inches broad; and had a kind of rail-work on each side, and was shod with bone. The construction of it was admirable, and all the parts neatly put together; fome

with

with wooden pins, but mostly with thongs or lashings of whale-bone, which made me think it was entirely the workmanship of the natives.

1778.

At three o'clock, the next morning, we weighed, and Thursday 6. proceeded to the North Westward, with a light Southerly breeze. We had an opportunity to observe the sun's meridian altitude for the latitude; and to get altitude, both in the forenoon and afternoon, to obtain the longitude by the time-keeper. As we had but little wind, and variable withal. we advanced but flowly; and, at eight in the evening, finding the ships settle fast toward the land into shoal water, I anchored in feven fathoms, about two leagues from the coaft. Sledge Island bore South, 51° East, ten leagues distant; and was feen over the South point of the main land.

Soon after we had anchored, the weather, which had been mifty, clearing up, we faw high land extending from North, 40° East, to North, 30° West, apparently disjoined from the coast, under which we were at anchor, which feemed to trend away North East. At the same time, an island was feen bearing North 81° West, eight or nine leagues distant. It appeared to have no great extent, and was named King's Island. We rode here till eight o'clock, next morning, when we weighed, and flood to the North Friday 7. West. The weather clearing up toward the evening, we got fight of the North West land, extending from North by West, to North West by North, distant about three leagues. We fpent the night making short boards, the weather being misty and rainy, with little wind; and, between four and five of the morning of the 8th, we had again a fight Saturday 8. of the North West land; and, soon after, on account of a calm, and a current driving us toward the shore, we found

1778. August, it necessary to anchor in twelve fathoms water, about two miles from the coast. Over the Western extreme is an elevated peaked hill, situated in latitude 65° 36', and in longitude 192° 18'. A breeze at North East springing up at eight o'clock, we weighed, and stood to the South East, in hopes of finding a passage between the coast on which we had anchored on the 6th in the evening, and this North West land. But we soon got into seven fathoms water, and discovered low land connecting the two coasts, and the high land behind it.

Sunday 9.

Being now satisfied that the whole was a continued coast, I tacked, and stood away for its North West part, and came to an anchor under it in seventeen fathoms water. The weather, at this time, was very thick with rain; but, at four next morning, it cleared up, so that we could see the land about us. A high steep rock or island bore West by South; another island to the North of it, and much larger, bore West by North; the peaked hill above mentioned, South East by East; and the point under it, South, 32° East. Under this hill lies some low land, stretching out toward the North West, the extreme point of which, bore North East by East, about three miles distant. Over, and beyond it, some high land was seen, supposed to be a continuation of the continent.

This point of land, which I named Cape Prince of Wales, is the more remarkable, by being the Western extremity of all America hitherto known. It is situated in the latitude of 65° 46', and in the longitude of 191° 45'. The observations by which both were determined, though made in sight of it, were liable to some small error, on account of the haziness of the weather. We thought we saw

fome

fome people upon the coast; and probably we were not mistaken, as some elevations, like stages, and others like huts, were seen at the same place. We saw the same things on the continent within Sledge Island, and on some other parts of the Coast.

August.

It was calm till eight o'clock in the morning, when a faint breeze at North springing up, we weighed. But we had scarcely got our fails set, when it began to blow and rain very hard, with misty weather. The wind and current, being in contrary directions, raised such a sea, that it frequently broke into the ship. We had a few minutes sunshine at noon; and from the observation then obtained, we fixed the above-mentioned latitude.

Having plied to windward till two in the afternoon, with little effect, I bore up for the island we had seen to the Westward, proposing to come to an anchor under it till the gale should cease. But on getting to this land, we found it composed of two small islands, each not above three or four leagues in circuit; and consequently they could afford us little shelter. Instead of anchoring, therefore, we continued to stretch to the Westward; and, at eight o'clock, land was seen in that direction, extending from North North West, to West by South, the nearest part six leagues distant. I stood on till ten, and then made a board to the Eastward, in order to spend the night.

At day-break in the morning of the 10th, we refumed Monday 10cour course to the West for the land we had seen the preceding evening. At eleven minutes after seven, when the longitude, by the time-keeper, was 189° 24', it extended from South, 72° West, to North, 41° East. Between the South West extreme, and a point which bore West, two leagues dis-



tant, the shore forms a large bay, in which we anchored at ten o'clock in the forenoon, about two miles from the North shore, in ten fathoms water, over a gravelly bottom. The South point of the bay bore South, 58° West; the North point North, 43° East; the bottom of the bay North, 60° West, two or three leagues distant; and the two islands we had passed the preceding day, North, 72° East, distant four-teen leagues.

rain very fraid, which milly weather. The wind and don't rent being in contenty directions, railed fuch a fear that it

At day break in the morning of the roll, we reformed tradity in our courts to the Well for the land we had feel the precoling employed Archevyn morally after feel, when the
isong made, invertee times knoper, what here is at his drended
from anath, ye? Well, to North, yi? feel; his drended
Well enterned and a point which three the feel, went to see that

in opder so spend the higher to grant our about their states.

CHAP.

infigure them with fufficient confidence to walk for our landing : for the moment we put the boats aftore, they retired.

## I followed them alone, without any thing in my hand; and by figns and get.XI s p. AlH of hear to flop, and to

Behaviour of the Natives, the Tschutski, on seeing the Ships. -Interview with some of them. -Their Weapons. -Persons .- Ornaments .- Clothing .- Winter and Summer Habitations .- The Ships cross the Strait, to the Coast of America. - Progres Northward. - Cape Mulgrave.—Appearance of Fields of Ice.—Situation of Icy Cape.—The Sea blocked up with Ice.—Sea-horses killed, and used as Provisions .- These Animals described .- Dimensions of one of them. - Cape Lisburne. - Fruitless Attempts to get through the Ice, at a Distance from the Coast.—Observations on the Formation of this Ice.— Arrival on the Coast of Asia .- Cape North .- The Profecution of the Voyage deferred to the ensuing Year. subuted to those about us, foon created a kind of confidence

A S we were flanding into this bay, we perceived on the North shore a village, and some people, whom the fight of the ships seemed to have thrown into confusion, or Monday 10. fear. We could plainly fee perfons running up the country with burdens upon their backs. At these habitations I proposed to land; and, accordingly, went with three armed boats, accompanied by some of the officers. About thirty or forty men, each armed with a spontoon, a bow, and arrows, flood drawn up on a rifing ground close by the village. As we drew near, three of them came down toward the shore, and were fo polite as to take off their caps, and to make us low bows. We returned the civility; but this did not inspire

1778.

inspire them with sufficient considence to wait for our landing; for the moment we put the boats ashore, they retired. I followed them alone, without any thing in my hand; and by signs and gestures prevailed on them to stop, and to receive some trisling presents. In return for these, they gave me two fox-skins, and a couple of sea-horse teeth. I cannot say whether they or I made the first present; for it appeared to me, that they had brought down with them these things for this very purpose; and that they would have given them to me, even though I had made no return.

They feemed very fearful and cautious; expressing their defire, by figns, that no more of our people should be permitted to come up. On my laying my hand on the shoulder of one of them, he started back several paces. In proportion as I advanced, they retreated backward; always in the attitude of being ready to make use of their spears; while those on the rising ground stood ready to support them with their arrows. Infenfibly, myfelf, and two or three of my companions, got in amongst them. A few beads diftributed to those about us, soon created a kind of confidence; fo that they were not alarmed when a few more of our people joined us; and, by degrees, a fort of traffic between us commenced. In exchange for knives, beads, tobacco, and other articles, they gave us some of their clothing, and a few arrows. But nothing that we had to offer could induce them to part with a spear, or a bow. These they held in conflant readiness, never once quitting them, except at one time, when four or five persons laid theirs down, while they gave us a fong and a dance. And even then, they placed them in fuch a manner, that they could lay hold of them in an instant; and, for their security, they defired us to sit 

The arrows were pointed either with bone or stone; but very few of them had barbs; and fome had a round blunt point. What use these may be applied to, I cannot fay; unless it be to kill small animals, without damaging the skin. The bows were such as we had seen on the American coast, and like those used by the Esquimaux. The fpears, or fpontoons, were of iron or fleel, and of European or Afiatic workmanship; in which no little pains had been taken to ornament them with carving, and inlayings of brafs, and of a white metal. Those who stood ready with bows and arrows in their hands, had the spear slung over their right shoulder by a leathern strap. A leathern quiver, flung over their left shoulder, contained arrows; and some of these quivers were extremely beautiful; being made of red leather, on which was very neat embroidery, and other ornaments.

Several other things, and, in particular, their clothing, shewed that they were possessed of a degree of ingenuity, far furpassing what one could expect to find amongst so Northern a people. All the Americans we had feen, fince our arrival on that coast, were rather low of stature, with round chubby faces, and high cheek-bones. The people we now were amongst, far from resembling them, had long visages, and were flout and well made. In fhort, they appeared to be a quite different nation. We faw neither women, nor children, of either fex; nor any aged, except one man, who was bald-headed; and he was the only one who carried no arms. The others feemed to be picked men, and rather under than above the middle age. The old man had a black mark across his face, which I did not see in any others. All of them had their ears bored; and fome had glass beads hanging to them. These were the only fixed ornaments we VOL. II. 3 M faw

faw about them; for they wear none to the lips. This is another thing in which they differ from the Americans we had lately feen.

Their clothing confifted of a cap, a frock, a pair of breeches, a pair of boots, and a pair of gloves, all made of leather, or of the skins of deer, dogs, seals, &c. and extremely well dressed; some with the hair or fur on; but others without it. The caps were made to fit the head very close; and besides these caps, which most of them wore, we got from them some hoods, made of skins of dogs, that were large enough to cover both head and shoulders. Their hair seemed to be black; but their heads were either shaved, or the hair cut close off; and none of them wore any beard. Of the few articles which they got from us, knives and tobacco were what they valued most.

We found the village composed both of their summer and their winter habitations. The latter are exactly like a vault. the floor of which is funk a little below the furface of the earth. One of them, which I examined, was of an oval form, about twenty feet long, and twelve or more high. The framing was composed of wood, and the ribs of whales. disposed in a judicious manner, and bound together with fmaller materials of the fame fort. Over this framing is laid a covering of firong coarfe grafs; and that again is covered with earth; fo that, on the outfide, the house looks like a little hillock, supported by a wall of stone, three or four feet high, which is built round the two fides, and one end. the other end, the earth is raifed floping, to walk up to the entrance, which is by a hole in the top of the roof over that end. The floor was boarded, and under it a kind of cellar, in which I faw nothing but water. And at the end of each

house

house was a vaulted room, which I took to be a store-room. These store-rooms communicated with the house, by a dark passage; and with the open air, by a hole in the roof, which was even with the ground one walked upon; but they cannot be said to be wholly under ground; for one end reached to the edge of the hill, along which they were made, and which was built up with stone. Over it stood a kind of sentry-box, or tower, composed of the large bones of large sish.

The fummer huts were pretty large and circular, being brought to a point at the top. The framing was of flight poles, and bones, covered with the skins of sea-animals. I examined the inside of one. There was a fire-place, just within the door, where lay a few wooden vessels, all very dirty. Their bed-places were close to the side, and took up about half the circuit. Some privacy seemed to be observed; for there were several partitions made with skins. The bed and bedding were of deer-skins; and most of them were dry and clean.

About the habitations were erected feveral stages, ten or twelve feet high; such as we had observed on some parts of the American coast. They were wholly composed of bones; and seemed intended for drying their fish and skins, which were thus placed beyond the reach of their dogs, of which they had a great many. These dogs are of the fox kind, rather large, and of different colours, with long soft hair like wool. They are, probably, used in drawing their sledges in winter. For sledges they have, as I saw a good many laid up in one of the winter huts. It is also not improbable, that dogs may constitute a part of their food. Several lay dead, that had been killed that morning.

3 M 2

The

The canoes of these people are of the same fort with those of the Northern Americans; some, both of the large and of the small ones, being seen lying in a creek under the village.

By the large fish-bones, and of other sea-animals, it appeared that the sea supplied them with the greatest part of their subsistence. The country appeared to be exceedingly barren; yielding neither tree nor shrub, that we could see. At some distance Westward, we observed a ridge of mountains covered with snow, that had lately fallen.

At first, we supposed this land to be a part of the island of Alaschka, laid down in Mr. Stæhlin's map, before mentioned. But from the figure of the coast, the situation of the opposite shore of America, and from the longitude, we soon began to think that it was, more probably, the country of the Tschutski, or the Eastern extremity of Asia, explored by Beering in 1728. But to have admitted this, without farther examination, I must have pronounced Mr. Stæhlin's map, and his account of the new Northern Archipelago, to be either exceedingly erroneous, even in latitude, or else to be a mere siction; a judgment which I had no right to pass upon a publication so respectably vouched, without producing the clearest proofs.

After a flay of between two and three hours, with these people, we returned to our ships; and, soon after, the wind veering to the South, we weighed anchor, stood out of the bay, and steered to the North East, between the coast and the two islands. The next day, at noon, the former extended from South 80° West, to North 84° West; the latter bore South 40° West; and the peaked mountain, over Cape Prince of Wales, bore South 36° East; with land extending from it

Tuesday 11.

as far as South 75° East. The latitude of the ship was 66° 54; the longitude 191° 19'; our depth of water twenty-eight fathoms; and our polition nearly in the middle of the channel between the two coasts, each being seven leagues distant.

1778. August.

From this station we steered East, in order to get nearer the American coaft. In this course the water shoaled gradually, and there being little wind, and all our endeavours to increase our depth failing, I was obliged at last to drop anchor in fix fathoms; the only remedy we had left to prevent the ships driving into less. The nearest part of the Western land bore West, twelve leagues distant; the peaked hill over Cape Prince of Wales, South 16° West; and the Northernmost part of the American continent in fight, East South East, the nearest part about four leagues distant. After we had anchored, I fent a boat to found, and the water was found to floal gradually toward the land. While we lay at anchor, which was from fix to nine in the evening, we found little or no current; nor could we perceive that the water either rose or fell.

A breeze of wind fpringing up at North, we weighed, and flood to the Westward, which course soon brought us into deep water; and, during the 12th, we plied to the North, Wednes. 12. both coasts being in fight; but we kept nearest to that of America.

At four in the afternoon of the 13th, a breeze springing Thursday 13. up at South, I fleered North East by North, till four o'clock next morning, when, feeing no land, we directed our course East by North; and between nine and ten, land, supposed Friday 144 to be a continuation of the continent, appeared. It extended from East by South to East by North; and, soon after, we faw

faw more land, bearing North by East. Coming pretty suddenly into thirteen fathoms water, at two in the afternoon, we made a trip off till four, when we flood in again for the land; which was feen, foon after, extending from North to South East; the nearest part three or four leagues distant. The coast here forms a point, named Point Mulgrave, which lies in the latitude of 67° 45'; and in the longitude of 194° 51'. The land appeared very low next the fea; but, a little back, it rifes into hills of a moderate height. The whole was free from fnow; and, to appearance, destitute of wood. I now tacked, and bore away North West by West; but, foon after, thick weather with rain coming on, and the wind increasing, I hauled more to the West.

Sunday 16.

Saturday 15. Next morning, at two o'clock, the wind veered to South West by South, and blew a strong gale, which abated at noon; and the fun shining out, we found ourselves, by obfervation, in the latitude of 68° 18'. I now fleered North Eaft, till fix o'clock the next morning, when I fleered two points more Easterly. In this run we met with several seahorses, and flights of birds; some like fand-larks, and others no bigger than hedge-sparrows. Some shags were also feen; fo that we judged ourselves to be not far from land. But as we had a thick fog, we could not expect to fee any; and, as the wind blew flrong, it was not prudent to continue a course which was most likely to bring us to it. From the noon of this day, to fix o'clock in the morning of the following, I steered East by North; which course brought us into fixteen fathoms water. I now steered North East by East, thinking, by this course, to deepen our water. But, in the space of fix leagues, it shoaled to eleven fathoms; which made me think it proper to haul close to the wind, that now blew at West. Toward noon, both fun and moon

Monday 17.

were feen clearly at intervals, and we got fome flying obfervations for the longitude; which, reduced to noon, when the latitude was 70° 33', gave 197° 41'. The time-keeper, for the same time, gave 198°; and the variation was 35° 1' 22" East. We had, afterward, reason to believe, that the observed longitude was within a very few miles of the truth.

Some time before noon, we perceived a brightness in the Northern horizon, like that reflected from ice, commonly called the blink. It was little noticed, from a funposition that it was improbable we should meet with ice so foon. And yet, the sharpness of the air, and gloominess of the weather, for two or three days past, seemed to indicate fome fudden change. About an hour after, the fight of a large field of ice, left us no longer in doubt about the cause of the brightness of the horizon. At half past two, we tacked, close to the edge of the ice, in twenty-two fathoms water, being then in the latitude of 70° 41'; not being able to fland on any farther. For the ice was quite impenetrable, and extended from West by South, to East by North, as far as the eye could reach. Here were abundance of fea-horfes; fome in the water; but far more upon the ice. I had thoughts of hoisting out the boats to kill some; but the wind freshening, I gave up the defign; and continued to ply to the Southward, or rather to the Westward; for the wind came from that quarter.

We gained nothing; for, on the 18th at noon, our lati- Tuefday 18. tude was 70° 44'; and we were near five leagues farther to the Eastward. We were, at this time, close to the edge of the ice, which was as compact as a wall; and feemed to be ten or twelve feet high at least. But, farther North, it appeared.

much

much higher. Its furface was extremely rugged; and, here and there, we faw upon it pools of water.

We now flood to the Southward; and, after running fix leagues, shoaled the water to seven fathoms; but it soon deepened to nine fathoms. At this time, the weather, which had been hazy, clearing up a little, we saw land extending from South to South East by East, about three or four miles distant. The Eastern extreme forms a point, which was much incumbered with ice; for which reason it obtained the name of Icy Cape. Its latitude is 70° 29', and its longitude 198° 20'. The other extreme of the land was lost in the horizon; so that there can be no doubt of its being a continuation of the American continent. The Discovery being about a mile astern, and to leeward, found less water than we did; and tacking on that account, I was obliged to tack also, to prevent separation.

Our fituation was now more and more critical. We were in shoal water, upon a lee shore; and the main body of the ice to windward, driving down upon us. It was evident, that, if we remained much longer between it and the land, it would force us ashore; unless it should happen to take the ground before us. It seemed nearly to join the land to leeward; and the only direction that was open, was to the South West. After making a short board to the Northward, I made the signal for the Discovery to tack, and tacked myself at the same time. The wind proved rather favourable; so that we lay up South West, and South West by West.

Wednes. 19.

At eight in the morning of the 19th, the wind veering back to West, I tacked to the Northward; and, at noon, the latitude was 70° 6′, and the longitude 196° 42′. In this situation, we had a good deal of drift-ice about us; and the main

main ice was about two leagues to the North. At half past one, we got in with the edge of it. It was not so compact as that which we had seen to the Northward; but it was too close, and in too large pieces, to attempt forcing the ships through it. On the ice lay a prodigious number of sea-horses; and, as we were in want of fresh provisions, the boats from each ship were sent to get some.

August.

By feven o'clock in the evening, we had received, on board the Refolution, nine of these animals; which, till now, we had supposed to be sea-cows; so that we were not a little disappointed, especially some of the seamen, who, for the novelty of the thing, had been feasting their eyes for some days past. Nor would they have been disappointed now, nor have known the difference, if we had not happened to have one or two on board, who had been in Greenland, and declared what animals these were, and that no one ever eat of them. But, notwithstanding this, we lived upon them as long as they lasted; and there were few on board who did not prefer them to our falt meat.

The fat, at first, is as sweet as marrow; but in a few days it grows rancid, unless it be falted; in which state, it will keep much longer. The lean slesh is coarse, black, and has rather a strong taste; and the heart is nearly as well tasted as that of a bullock. The fat, when melted, yields a good deal of oil, which burns very well in lamps; and their hides, which are very thick, were very useful about our rigging. The teeth, or tusks, of most of them were, at this time, very small; even some of the largest and oldest of these animals, had them not exceeding six inches in length. From this we concluded, that they had lately shed their old teeth.

They lie, in herds of many hundreds, upon the ice; huddling one over the other like fwine; and roar or bray very loud; fo that, in the night, or in foggy weather, they gave us notice of the vicinity of the ice, before we could fee it. We never found the whole herd afleep; fome being always upon the watch. These, on the approach of the boat, would wake those next to them; and the alarm being thus gradually communicated, the whole herd would be awake prefently. But they were feldom in a hurry to get away, till. after they had been once fired at. Then they would tumble one over the other, into the fea, in the utmost confusion. And, if we did not, at the first discharge, kill those we fired at, we generally loft them, though mortally wounded: They did not appear to us to be that dangerous animal some authors have described; not even when attacked. They are rather more fo, to appearance, than in reality. Vast numbers of them would follow, and come close up to the boats. But the flash of a musquet in the pan, or even the bare pointing of one at them, would fend them down in an inftant. The female will defend the young one to the very laft, and at the expence of her own-life, whether in the water, or upon the ice. Nor will the young one quit the dam, though she be dead; so that, if you kill one, you are sure of the other. The dam, when in the water, holds the young one between her fore-fins.

Mr. Pennant, in his Synopses Quadr. p. 335\*, has given a very good description of this animal under the name of Arctic Walrus; but I have no where seen a good drawing

<sup>\*</sup> Mr. Pennant, fince Captain Cook wrote this, has described this animal in a new work, which he calls Arctic Zoology, now ready for publication. We have been favoured with his obliging communications on this, and other particulars; and, therefore, refer the reader to the Arctic Zoology, No 72.

of one. Why they should be called sea-horses, is hard to say; unless the word be a corruption of the Russian name Morse; for they have not the least resemblance of a horse. This is, without doubt, the same animal that is found in the Gulph of St. Lawrence, and there called Sea-cow. It is certainly more like a cow than a horse; but this likeness consists in nothing but the snout. In short, it is an animal like a seal; but incomparably larger. The dimensions and weight of one, which was none of the largest, were as follows:

August.

the bound developed in the second second second	Feet.	Inches.
Length from the fnout to the tail	9	4
Length of the neck, from the fnout to the fhoulder-bone	2	6
Height of the shoulder	5	0
Length of the fire \ Fore	2	4
Length of the fins {Fore	2	6
Breadth of the fins Fore	1	21
Breadth of the his EHind	2	0
Breadth	0	5 =
Snout Breadth	I	3
Circumference of the neck close to the ears -	. 2	7
Circumference of the body at the shoulder -	7	10
Circumference near the hind fins	5	6
From the fnout to the eyes	. 0	7
1b.		
Weight of the carcase, without the head, skin, or entrails - \ \}		
Head 41 1 2		
Skin - 205		
		Pas

I could not find out what these animals feed upon. There was nothing in the maws of those we killed.

It is worth observing, that for some days before this date, we had frequently seen slocks of ducks slying to the Southward. They were of two sorts, the one much larger than the other. The largest were of a brown colour; and, of the small fort, either the duck or drake was black and white, and the other brown. Some said they saw geese also. Does not this indicate that there must be land to the North; where these birds sind shelter, in the proper season, to breed, and from whence they were now returning to a warmer climate?

Thursday 20.

By the time that we had got our fea-horfes on board, we were, in a manner, furrounded with the ice; and had no way left to clear it, but by flanding to the Southward; which was done till three o'clock next morning, with a gentle breeze wefterly; and, for the most part, thick, foggy weather. The foundings were from twelve to fifteen fathoms. We then tacked, and stood to the North till ten o'clock; when the wind veering to the Northward, we directed our course to the West South West and West. At two in the afternoon, we fell in with the main ice; along the edge of which we kept; being partly directed by the roaring of the sea-horses; for we had a very thick fog. Thus we continued failing till near midnight, when we got in amongst the loose ice, and heard the surge of the sea upon the main ice.

Friday 21.

The fog being very thick, and the wind Easterly, I now hauled to the Southward; and, at ten o'clock the next morning, the fog clearing away, we saw the continent of America, extending from South by East, to East by South; and at noon, from South West half South, to East; the nearest part five leagues distant. At this time we were in the latitude

of 69° 32′, and in the longitude of 195° 48′; and as the main ice was at no great distance from us, it is evident, that it now covered a part of the sea, which, but a few days before, had been clear; and that it extended farther to the South, than where we first fell in with it. It must not be understood, that I supposed any part of this ice which we had seen, to be fixed; on the contrary, I am well assured, that the whole was a moveable mass.

August.

Having but little wind, in the afternoon, I fent the Mafter in a boat, to try if there was any current; but he found none. I continued to steer in for the American land, until eight o'clock, in order to get a nearer view of it, and to look for a harbour; but feeing nothing like one, I flood again to the North, with a light breeze Westerly. At this time, the coast extended from South West to East; the nearest part four or five leagues distant. The Southern extreme seemed to form a point, which was named Cape Lisburne. It lies in the latitude of 69° 5', and in the longitude of 194° 42', and appeared to be pretty high land, even down to the fea. But there may be low land under it, which we might not fee, being not less than ten leagues from it. Every where else, as we advanced Northward, we had found a low coaft, from which the land rifes to a middle height. The coast now before us was without fnow, except in one or two places; and had a greenish hue. But we could not perceive any wood upon it.

On the 22d, the wind was Southerly, and the weather Saturday 22. mostly foggy, with some intervals of sunshine. At eight in the evening it fell calm, which continued till midnight, when we heard the surge of the sea against the ice, and had severally

Sunday 23.

feveral loofe pieces about us. A light breeze now sprung up at North East; and, as the fog was very thick, I steered to the Southward, to clear the ice. At eight o'clock next morning, the fog dispersed, and I hauled to the Westward. For finding that I could not get to the North near the coast, on account of the ice, I resolved to try what could be done at a distance from it; and as the wind seemed to be settled at North, I thought it a good opportunity.

Monday 24. Tuefday 25.

to twenty-eight fathoms, which was the most we had. With the Northerly wind the air was raw, sharp, and cold; and we had fogs, sunshine, showers of snow and sleet, by turns. At ten in the morning of the 26th, we fell in with the ice. At noon, it extended from North West to East by North, and appeared to be thick and compact. At this time, we were, by observation, in the latitude 69° 36', and in the longitude of 184°; so that it now appeared we had no better prospect of getting to the North here, than nearer the shore.

As we advanced to the West, the water deepened gradually

I continued to fland to the Westward, till five in the afternoon, when we were in a manner embayed by the ice,
which appeared high, and very close in the North West and
North East quarters, with a great deal of loose ice about
the edge of the main field. At this time, we had baffling
light winds; but it soon fixed at South, and increased to a
fresh gale, with showers of rain. We got the tack aboard,
and stretched to the Eastward; this being the only direction
in which the sea was clear of ice.

Thursday 27.

At four in the morning of the 27th, we tacked and flood to the West, and at seven in the evening we were close in with the edge of the ice, which lay East North East, and West

West South West, as far each way as the eye could reach. Having but little wind, I went with the boats, to examine the state of the ice. I found it consisting of loose pieces, of various extent, and fo close together, that I could hardly enter the outer edge with a boat; and it was as impossible for the ships to enter it, as if it had been so many rocks. I took particular notice, that it was all pure transparent ice, except the upper furface, which was a little porous. It appeared to be entirely composed of frozen snow, and to have been all formed at fea. For, fetting afide the improbability. or rather impossibility, of such huge masses floating out of rivers, in which there is hardly water for a boat, none of the productions of the land were found incorporated, or fixed in it; which must have unavoidably been the case, had it been formed in rivers, either great or small. The pieces of ice that formed the outer edge of the field, were from forty or fifty yards in extent, to four or five; and I judged, that the larger pieces reached thirty feet, or more, under the furface of the water. It also appeared to me very improbable, that this ice could have been the production of the preceding winter alone. I should suppose it rather to have been the production of a great many winters. Nor was it less improbable, according to my judgment, that the little that remained of the fummer, could deftroy the tenth part of what now fubfifted of this mass; for the sun had already exerted upon it the full influence of his rays. Indeed I am of opinion, that the fun contributes very little toward reducing these great masses. For although that luminary is a confiderable while above the horizon, it feldom shines out for more than a few hours at a time; and often is not feen for feveral days in fuccession. It is the wind, or rather the

August.

waves raifed by the wind, that brings down the bulk of these enormous masses, by grinding one piece against another, and by undermining and washing away those parts that lie exposed to the furge of the fea. This was evident, from our observing, that the upper furface of many pieces had been partly washed away, while the base or under part remained firm for feveral fathoms round that which appeared above water, exactly like a shoal round an elevated rock. We measured the depth of water upon one, and found it to be fifteen feet; fo that the ships might have failed over it. If I had not meafured this depth, I would not have believed, that there was a fufficient weight of ice above the furface, to have funk the other fo much below it. Thus it may happen, that more ice is destroyed in one flormy feafon, than is formed in feveral winters, and an endless accumulation is prevented. But that there is always a remaining store, every one who has been upon the spot will conclude, and none but closet-studying philosophers will dispute.

A thick fog, which came on while I was thus employed with the boats, hastened me aboard, rather sooner than I could have wished, with one sea-horse to each ship. We had killed more, but could not wait to bring them with us. The number of these animals, on all the ice that we had seen, is almost incredible. We spent the night standing off and on, amongst the drift ice; and at nine o'clock the next morning, the fog having partly dispersed, boats from each ship were sent for sea-horses. For, by this time, our people began to relish them, and those we had procured before were all consumed. At noon, our latitude was 69° 17', our longitude 183°; the variation, by the morning azimuths,

Eriday 29.

25° 56' East; and the depth of water twenty-five fathoms. At two o'clock, having got on board as much marine beef as was thought necessary, and the wind freshening at South South East, we took on board the boats, and stretched to the South West. But not being able to weather the ice upon this tack, or to go through it, we made a board to the East, till eight o'clock, then refumed our course to the South West, and before midnight were obliged to tack again, on account of the ice. Soon after, the wind shifted to the North West, blowing a stiff gale, and we stretched to the South West, close hauled.

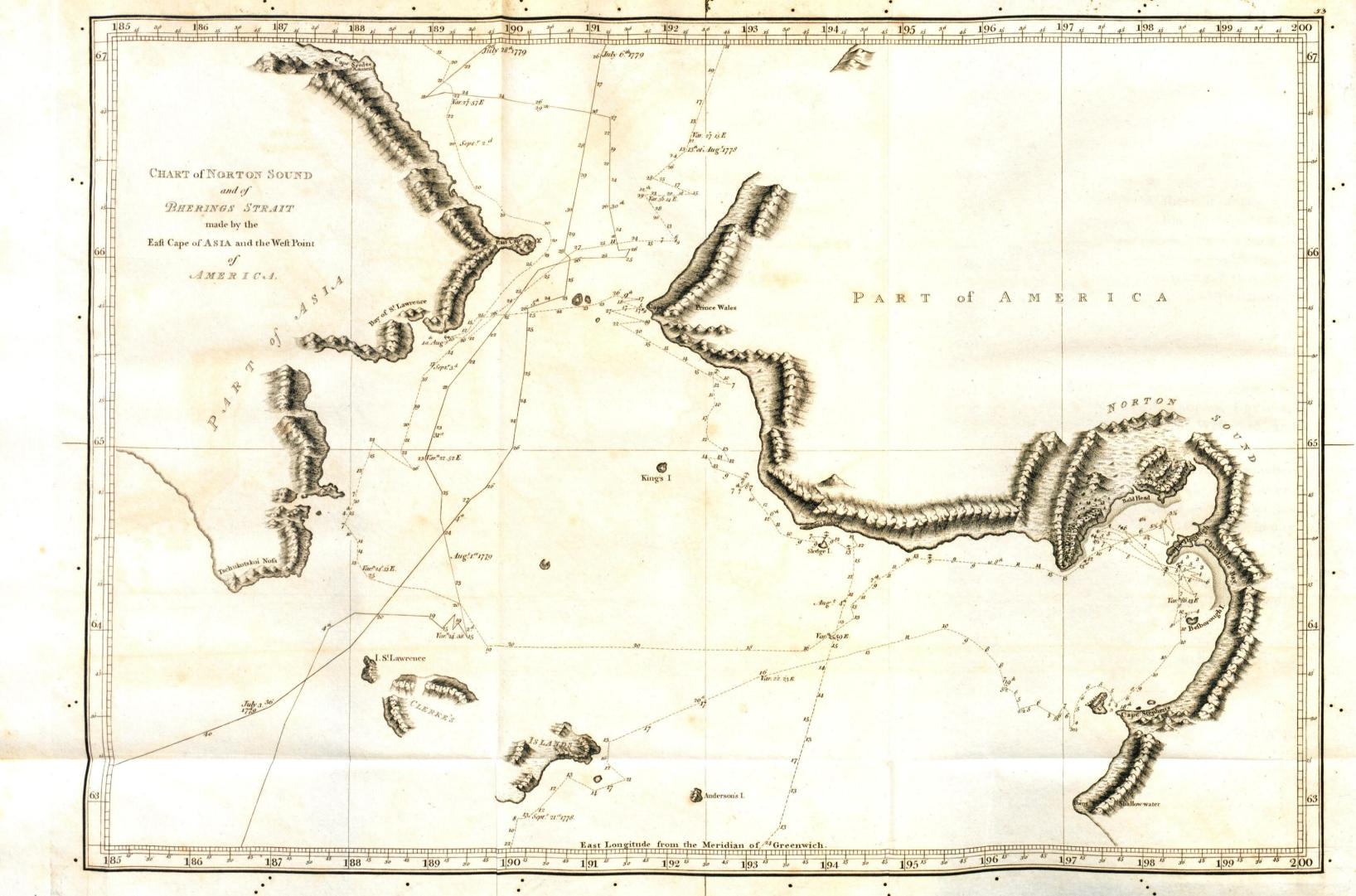
In the morning of the 29th, we faw the main ice to the Saturday 29. Northward, and not long after, land bearing South West by West. Presently after this, more land shewed itself, bearing West. It shewed itself in two hills like islands, but afterward the whole appeared connected. As we approached the land, the depth of water decreased very fast; so that at noon, when we tacked, we had only eight fathoms; being three miles from the coaft, which extended from South, 30° East, to North, 60° West. This last extreme terminated in a bluff point, being one of the hills above mentioned.

The weather at this time was very hazy, with drizzling rain; but foon after, it cleared; especially to the Southward, Westward, and Northward. This enabled us to have a pretty good view of the coast; which, in every respect, is like the opposite one of America; that is, low land next the fea, with elevated land farther back. It was perfectly deftitute of wood, and even fnow; but was, probably, covered with a mossy substance, that gave it a brownish cast. In the low ground lying between the high land and the fea, was a lake, extending to the South East, farther than we could

fee. As we flood off, the Westernmost of the two hills before mentioned came open off the bluff point, in the direction of North West. It had the appearance of being an island; but it might be joined to the other by low land, though we did not fee it. And if fo, there is a two-fold point, with a bay between them. This point, which is fleep and rocky, was named Cape North. Its fituation is nearly in the latitude of 68° 56', and in the longitude of 180° 51'. The coast beyond it must take a very Westerly direction; for we could fee no land to the Northward of it, though the horizon was there pretty clear. Being defirous of feeing more of the coast to the Westward, we tacked again, at two o'clock in the afternoon, thinking we could weather Cape North. But finding we could not, the wind freshening, a thick fog coming on, with much snow, and being fearful of the ice coming down upon us, I gave up the defign I had formed of plying to the Westward, and flood off fhore again.

The feafon was now fo far advanced, and the time when the frost is expected to set in so near at hand, that I did not think it consistent with prudence, to make any farther attempts to find a passage into the Atlantic this year, in any direction; so little was the prospect of succeeding. My attention was now directed toward finding out some place where we might supply ourselves with wood and water; and the object uppermost in my thoughts was, how I should spend the winter, so as to make some improvements in geography and navigation, and, at the same time, be in a condition to return to the North, in farther search of a passage, the ensuing summer.





## CHAP. X.

Return from Cape North, along the Coast of Asia. - Views of the Country.—Burney's Island.—Cape Serdze Kamen, the Northern Limit of Beering's Voyage. - Pass the East Cape of Asia. - Description and Situation of it. -Observations on Muller.—The Tschutski.—Bay of Saint Lawrence. - Two other Bays, and Habitations of the Natives .- Beering's Cape Tschukotskoi .- Beering's Position of this Coast accurate.—Island of Saint Lawrence. -Pass to the American Coast. - Cape Darby. - Bald Head.—Cape Denbigh, on a Peninsula.—Bestorough Island .- Wood and Water procured .- Visits from the Natives -Their Persons and Habitations .- Produce of of the Country.—Marks that the Peninsula had formerly been surrounded by the Sea. - Lieutenant King's Report - Norton Sound. - Lunar Observations there. -Stæhlin's Map proved to be erroneous. - Plan of future Operations.

FTER having stood off till we got into eighteen fathoms water, I bore up to the Eastward, along the coast, which, by this time, it was pretty certain, could only be the continent of Asia. As the wind blew fresh, with a very heavy fall of snow, and a thick mist, it was necessary to proceed with great caution. I therefore brought to, for a few hours in the night.

August.
Saturday 29.

August.
Sunday 30.

At day-break, on the 30th, we made fail, and steered such a course as I thought would bring us in with the land; being in a great measure guided by the lead. For the weather was as thick as ever, and it snowed incessantly. At ten, we got sight of the coast, bearing South West, four miles distant; and presently after, having shoaled the water to seven fathoms, we hauled off. At this time, a very low point, or spit, bore South South West, two or three miles distant; to the Fast of which there appeared to be a narrow channel, leading into some water that we saw over the point. Probably, the lake before mentioned communicates here with the sea.

At noon, the mist dispersing for a short interval, we had a tolerably good view of the coast, which extended from South East to North West by West. Some parts appeared higher than others; but in general it was very low, with high land farther up the country. The whole was now covered with fnow, which had lately fallen, quite down to the fea. I continued to range along the coast, at two leagues distance, till ten at night, when we hauled off; but we refumed our course next morning, foon after day-break, when we got fight of the coast again, extending from West to South East by South. At eight, the Eastern part bore South, and proved to be an island; which at noon bore South West half South, four or five miles distant. It is about four or five miles in circuit, of a middling height, with a fleep, rocky coaft, fituated about three leagues from the main, in the latitude of 67° 45', and diffinguished in the chart by the name of Burney's Island.

Monday 31.

The inland country hereabout is full of hills; fome of which are of a confiderable height. The land was covered with

with fnow, except a few spots upon the sea-coast, which still continued low, but less so than farther Westward. For the two preceding days, the mean height of the mercury in the thermometer had been very little above the freezing point, and often below it; fo that the water, in the veffels upon the deck, was frequently covered with a sheet of ice.

1778. August.

I continued to fleer South South East, nearly in the direction of the coast, till five in the afternoon, when land was feen bearing South, 50° East, which we presently found to be a continuation of the coast, and hauled up for it. Being abreast of the Eastern land, at ten at night, and in doubts of weathering it, we tacked, and made a board to the West- September. ward, till past one the next morning, when we stood again to the East, and found that it was as much as we could do to keep our diffance from the coast, the wind being exceedingly unfettled, varying continually from North to North East. At half an hour past eight, the Eastern extreme above mentioned bore South by Eaft, fix or feven miles diffant. At the fame time, a head-land appeared in fight, bearing East by South, half South; and, foon after, we could trace the whole coast lying between them, and a small island at some distance from it.


Tuefday 1.


The coast seemed to form several rocky points, connected by a low shore, without the least appearance of a harbour. At some distance from the sea, the low land appeared to fwell into a number of hills. The highest of these were covered with fnow; and, in other respects, the whole country feemed naked. At feven in the evening, two points of land, at some distance beyond the Eastern head, opened off it in the direction of South, 37° East. I was now well affured, of what I had believed before, that this was the country

1778. September. country of the Tschutski, or the North East coast of Asia; and that thus far Beering proceeded in 1728; that is, to this head which Muller fays is called Serdze Kamen, on account of a rock upon it, shaped like a heart. But I conceive, that Mr. Muller's knowledge of the geography of these parts is very imperfect. There are many elevated rocks upon this Cape, and possibly some one or other of them may have the shape of a heart. It is a pretty lofty promontory, with a fleep rocky cliff facing the fea; and lies in the latitude of 67° 3', and in the longitude of 188° 11'. To the Eastward of it, the coast is high and bold; but to the Westward it is low, and trends North North West, and North West by West; which is nearly its direction all the way to Cape North. The foundings are every where the fame at the fame diffance from the shore, which is also the case on the opposite shore of America. The greatest depth we found in ranging along it was twenty-three fathoms. And, in the night, or in foggy weather, the foundings are no bad guide in failing along either of these shores.

Wednef. 2.

At eight o'clock in the morning of the 2d, the most advanced land to the South East, bore South, 25° East; and from this point of view had the appearance of being an island. But the thick snow showers, which succeeded one another pretty fast, and settled upon the land, hid great part of the coast at this time from our sight. Soon after, the sun, whose face we had not seen for near sive days, broke out at the intervals between the showers; and, in some measure, freed the coast from the fog, so that we had a sight of it, and sound the whole to be connected. The wind still continued at North, the air was cold, and the mercury in the thermometer never rose above 35°, and was sometimes as low as 30°. At noon the observed latitude was 66° 37',





View of the Coast of KAMTS CHATKA when Paratoonka Mount bears S.W.b W. and the North Head of the Entrance into AWATSKA Bay N.N.W.2 miles distant .

Cape Serdze Kamen bore North, 52° West, thirteen leagues distant; the Southernmost point of land in sight South, 41° East; the nearest part of the coast two leagues distant; and our depth of water twenty-two fathoms.

September.

We had now fair weather and funshine; and as we ranged along the coast, at the distance of four miles, we saw several of the inhabitants, and some of their habitations, which looked like little hillocks of earth. In the evening we passed the Eastern Cape, or the point above mentioned; from which the coast changes its direction, and trends South West. It is the same point of land which we had passed on the 11th of August. They who believed implicitly in Mr. Stæhlin's map, then thought it the East point of his island Alaschka; but we had, by this time, satisfied ourselves, that it is no other than the Eastern promontory of Asia; and probably the proper Tschukotskoi Noss, though the promontory, to which Beering gave that name, is farther to the South West.

Though Mr. Muller, in his map of the Russian Discoveries, places the Tschukotskoi Noss nearly in 75° of latitude, and extends it somewhat to the Eastward of this Cape, it appears to me, that he had no good authority for so doing. Indeed his own accounts, or rather Deshness's \*, of the distance between the Noss, and the river Anadir, cannot be reconciled with this very Northerly position. But as I hope to visit these parts again, I shall leave the discussion of this point till then. In the mean time, I must conclude, as Beering did before me, that this is the most Eastern point of Asia.

<sup>\*</sup> Avec le vent le plus favorable, on peut aller par mer de cette pointe (des Tschuktschis), jusqu'à l'Anadir en trois sois 24 heures; & par terre le chemin ne peut guère être plus long. Muller, p. 13.

It is a peninfula of confiderable height, joined to the continent by a very low, and, to appearance, narrow neck of land. It shews a steep rocky cliff next the sea; and off the very point are some rocks like spires. It is situated in the latitude of 66° 6′, and in the longitude of 190° 22′; and is distant, from Cape Prince of Wales, on the American coast, thirteen leagues, in the direction of North, 53° West. The land about this promontory is composed of hills and vallies. The former terminate at the sea in steep rocky points, and the latter in low shores. The hills seemed to be naked rocks; but the vallies had a greenish hue, but destitute of tree or shrub.

Thursday 3.

After passing the Cape, I steered South West half West, for the Northern point of St. Lawrence Bay, in which we had anchored on the 10th of last month. We reached it by eight o'clock next morning, and faw fome of the inhabitants at the place where I had feen them before, as well as feveral others on the opposite side of the bay. None of them, however, attempted to come off to us; which feemed a little extraordinary, as the weather was favourable enough; and those whom we had lately visited had no reason, that I know of, to dislike our company. These people must be the Tschutski; a nation that, at the time Mr. Muller wrote, the Ruffians had not been able to conquer. And, from the whole of their conduct with us, it appears that they have not, as yet, brought them under fubjection; though it is obvious that they must have a trade with the Russians, either directly, or by means of some neighbouring nation; as we cannot otherwise account for their being in possesfion of the fpontoons, in particular, of which we took notice.

This Bay of St. Laurence \* is, at least, five leagues broad September. at the entrance, and four leagues deep, narrowing toward the bottom, where it appeared to be tolerably well sheltered from the fea-winds, provided there be fufficient depth of water for ships. I did not wait to examine it, although I was very defirous of finding an harbour in those parts, to which I might refort next fpring. But I wanted one where wood might be got, and I knew that none was to be found here. From the South point of this bay, which lies in the latitude of 65° 30', the coast trends West by South, for about nine leagues, and there forms a deep bay, or river; or elfe the land there is so low that we could not see it.

At one in the afternoon, in the direction of our course, we faw what was first taken for a rock; but it proved to be a dead whale, which some natives of the Asiatic coast had killed, and were towing ashore. They seemed to conceal themselves behind the fish to avoid being seen by us. This was unnecessary; for we purfued our course, without taking any notice of them.

At day-break on the 4th, I hauled to the North West, in Friday 4. order to get a nearer view of the inlet feen the preceding day; but the wind, foon after, veering to that direction, I gave up the defign; and, fleering to the Southward along the coast, past two bays, each about two leagues deep. The Northernmost lies before a hill, which is remarkable by being rounder than any other upon the coaft. And there is an island lying before the other. It may be doubted, whether there be a sufficient depth for ships in either of these bays, as we always met with shoal water, when we edged

<sup>\*</sup> Captain Cook gives it this name, having anchored in it on St. Laurence's day, August 10. It is remarkable, that Beering failed past this very place on the 10th of August 1728; on which account, the neighbouring island was named by him after the fame Saint.



in for the shore. The country here is exceedingly hilly and naked. In several places on the low ground, next the sea, were the dwellings of the natives; and near all of them were erected stages of bones, such as before described. These may be seen at a great distance, on account of their whiteness.

At noon the latitude was 64° 38', and the longitude 188° 15'; the Southernmost point of the main in fight bore South, 48° West; and the nearest shore about three or four leagues distant. By this time, the wind had veered again to the North, and blew a gentle breeze. The weather was clear, and the air cold. I did not follow the direction of the coast, as I found that it took a Westerly direction toward the Gulf of Anadir, into which I had no inducement to go, but fleered to the Southward, in order to get a fight of the Island of St. Laurence, discovered by Beering; which accordingly shewed itself, and, at eight o'clock in the evening, it bore South, 20° East; by estimation, eleven leagues distant. At the same time, the Southernmost point of the main land bore South, 83° West, distant twelve leagues. I take this to be the point which Beering calls the East Point of Suchotski, or Cape Tschukotskoi; a name which he gave it. and with propriety, because it was from this part of the coast that the natives came off to him, who called themfelves of the nation of the Tschutski. I make its latitude to be 64° 13', and its longitude 186° 36'.

In justice to the memory of Beering, I must say, that he has delineated the coast very well, and fixed the latitude and longitude of the points better than could be expected from the methods he had to go by. This judgment is not formed from Mr. Muller's account of the voyage, or the chart prefixed to his book; but from Dr. Campbell's account of it in

his edition of Harris's Collection\*, and a map thereto annexed, which is both more circumstantial and accurate than that of Mr. Muller.

1778. September.

The more I was convinced of my being now upon the coast of Asia, the more I was at a loss to reconcile Mr. Stæhlin's map of the New Northern Archipelago with my obfervations; and I had no way to account for the great difference, but by supposing, that I had mistaken some part of what he calls the Island of Alaschka for the American continent, and had miffed the channel that feparates them. Admitting even this, there would flill have been a confiderable difference. It was with me a matter of some consequence. to clear up this point the present season, that I might have but one object in view the next. And, as these Northern ifles are reprefented by him as abounding with wood, I was in hopes, if I should find them, of getting a supply of that article, which we now began to be in great want of on board.

With these views, I steered over for the American coast; and, at five in the afternoon, the next day, faw land bear- Saturday 5. ing South three quarters East, which we took to be Anderfon's Island, or some other land near it, and therefore did not wait to examine it. On the 6th, at four in the morn- Sunday 6. ing, we got fight of the American coast near Sledge Island: and at fix, the fame evening, this island bore North, 6° East, ten leagues distant; and the Easternmost land in fight North, 49° East. If any part of what I had supposed to be American coast, could possibly be the island of Alaschka, it was that now before us; and in that case, I must have missed the channel between it and the main, by steering to

· Vol. ii. p. 1016, &c.

3 P 2

the West, instead of the East, after we first fell in with it. I was not, therefore, at a loss where to go, in order to clear up these doubts.

Monday 7.

At eight in the evening of the 7th, we had got close in with the land, Sledge Island bearing North 85° West, eight or nine leagues distant; and the Eastern part of the coast North 70° East, with high land in the direction of East by North, seemingly at a great distance beyond the point. At this time we saw a light ashore; and two canoes, filled with people, coming off toward us. I brought to, that they might have time to come up. But it was to no purpose; for, resisting all the signs of friendship we could exhibit, they kept at the distance of a quarter of a mile; so that we left them, and pursued our course along the coast.

Tuefday 8.

At one in the morning of the 8th, finding the water shoal pretty fast, we dropped anchor in ten fathoms, where we lay until day-light, and then resumed our course along the coast, which we found to trend East, and East half South. At seven in the evening, we were abreast of a point, lying in the latitude of 64° 21', and in the longitude of 197°; beyond which the coast takes a more Northerly direction. At eight, this point, which obtained the name of Cape Darby, bore South 62° West; the Northernmost land in sight, North 32° East; and the nearest shore three miles distant. In this situation we anchored in thirteen fathoms water, over a muddy bottom.

Wednef. 9.

Next morning, at day-break, we weighed, and failed along the coast. Two islands, as we supposed them to be, were at that time seen; the one bearing South 70° East, and the other East. Soon after, we found ourselves upon a coast covered with wood; an agreeable sight, to which, of late,

we had not been accustomed. As we advanced to the North, we raised land in the direction of North East half North; which proved to be a continuation of the coast we were upon. We also saw high land over the islands, seemingly at a good distance beyond them. This was thought to be the continent, and the other land the Island of Alaschka. But it was already doubtful, whether we should find a pasfage between them; for the water shoaled infensibly as we advanced farther to the North. In this fituation, two boats were fent to found before the ships; and I ordered the Difcovery to lead, keeping nearly in the mid channel, between the coast on our larboard, and the Northernmost island on our flarboard. Thus we proceeded till three in the afternoon; when, having passed the island, we had not more than three fathoms and an half of water; and the Refolution, at one time, brought the mud up from the bottom. More water was not to be found in any part of the channel: for, with the ships and boats, we had tried it from side to fide.

I therefore thought it high time to return; especially as the wind was in such a quarter, that we must ply back. But what I dreaded most was the wind increasing, and raising the sea into waves, so as to put the ships in danger of striking. At this time, a head land on the West shore, which is distinguished by the name of Bald Head, bore North by West, one league distant. The coast beyond it extended as far as North East by North, where it seemed to end in a point; behind which the coast of the high land, seen over the islands, stretched itself; and some thought they could trace where it joined. On the West side of Bald Head, the shore forms a bay, in the bottom of which is a low beach, where we saw a number of huts or habitations of the natives.

September.
Thursday 10.

Having continued to ply back all night, by day-break the next morning we had got into fix fathoms water. At nine o'clock, being about a league from the West shore, I took two boats, and landed, attended by Mr. King, to feek wood and water. We landed where the coast projects out into a bluff head, composed of perpendicular strata of a rock of a dark blue colour, mixed with quartz and glimmer. There joins to the beach a narrow border of land, now covered with long grafs, and where we met with fome angelica. Beyond this, the ground rifes abruptly. At the top of this elevation, we found a heath, abounding with a variety of berries; and further on, the country was level, and thinly covered with fmall fpruce trees; and birch and willows no bigger than broom stuff. We observed tracks of deer and foxes on the beach; on which also lay a great quantity of drift-wood; and there was no want of fresh water. I returned on board, with an intention to bring the ships to an anchor here; but the wind then veering to North Eaft, which blew rather on this shore, I stretched over to the opposite one, in the expectation of finding wood there also, and anchored at eight o'clock in the evening, under the South end of the Northernmost island: so we then supposed it to be; but, next morning, we found it to be a peninfula, united to the continent by a low neck of land, on each fide of which the coast forms a bay. We plied into the Southernmost, and about noon anchored in five fathoms water, over a bottom of mud; the point of the peninfula, which obtained the name of Cape Denbigh, bearing North 68° West, three miles distant.

Friday 11.

Several people were feen upon the peninfula; and one man came off in a fmall canoe. I gave him a knife, and a few beads, with which he feemed well pleafed. Having made

made figns to him to bring us fomething to eat, he immediately left us, and paddled toward the shore. But, meeting another man coming off, who happened to have two dried Salmon, he got them from him; and on returning to the ship, would give them to no body but me. Some of our people thought that he asked for me under the name of Capitane; but in this they were probably mistaken. He knew who had given him the knife and beads, but I do not fee how he could know that I was the Captain. Others of the natives, foon after, came off, and exchanged a few dry fish, for fuch trifles as they could get, or we had to give them. They were most defirous of knives; and they had no dislike to tobacco.

After dinner, Lieutenant Gore was fent to the peninfula, to fee if wood and water were there to be got; or rather water: for the whole beach round the bay feemed to be covered with drift-wood. At the fame time, a boat was fent from each ship, to found round the bay; and, at three in the afternoon, the wind freshening at North East, we weighed, in order to work farther in. But it was foon found to be impossible, on account of the shoals, which extended quite round the bay, to the distance of two or three miles from the shore; as the officers, who had been fent to found, reported. We, therefore, kept flanding off and on with the ships, waiting for Mr. Gore, who returned about eight o'clock, with the launch laden with wood.

He reported, that there was but little fresh water; and that wood was difficult to be got at, by reason of the boats. grounding at some distance from the beach. This being the case, I stood back to the other shore; and, at eight o'clock the next morning, fent all the boats, and a party of men, Saturday 123.

with.

with an officer, to get wood from the place where I had landed two days before. We continued, for a while, to fland on and off with the ships; but, at length, came to an anchor in one-fourth less than five fathoms, half a league from the coast, the South point of which bore South 26° West; and Bald Head, North 60° East, nine leagues distant. Cape Denbigh bore South 72° East, twenty-six miles distant; and the island under the East shore, to the Southward of Cape Denbigh, named Bestorough Island, South 52° East, sisteen leagues distant.

As this was a very open road, and consequently not a safe station, I resolved not to wait to complete water, as that would require some time; but only to supply the ships with wood, and then to go in search of a more convenient place for the other article. We took off the drift-wood that lay upon the beach; and as the wind blew along shore, the boats could sail both ways, which enabled us to make great dispatch.

In the afternoon, I went ashore, and walked a little into the country; which, where there was no wood, was covered with heath and other plants, some of which produce berries in abundance. All the berries were ripe; the hurtle-berries too much so; and hardly a single plant was in flower. The underwood, such as birch, willows, and alders, rendered it very troublesome walking amongst the trees, which were all spruce, and none of them above six or eight inches in diameter. But we found some lying upon the beach, more than twice this size. All the drift-wood in these Northern parts was sir. I saw not a stick of any other fort.

Sunday 13.

Next day, a family of the natives came near to the place where we were taking off wood. I know not how many there

there were at first; but I saw only the husband, the wife, and their child; and a fourth person who bore the human shape, and that was all; for he was the most deformed cripple I had ever feen or heard of. The other man was almost blind; and neither he, nor his wife, were fuch good-looking people as we had fometimes feen amongst the natives of this coast. The under-lips of both were bored; and they had in their possession fome such glass beads as I had met with before amongst their neighbours. But iron was their beloved article. For four knives, which we had made out of an old iron hoop, I got from them near four hundred pounds weight of fish, which they had caught on this or the preceding day. Some were trout, and the rest were, in fize and tafte, fomewhat between a mullet and a herring. I gave the child, who was a girl, a few beads; on which the mother burst into tears, then the father, then the cripple, and, at last, to complete the concert, the girl herself. But this music continued not long\*. Before night, we had got

\* Captain King has communicated the following account of his interview with the fame family. "On the 12th, while I attended the wooding party, a canoe full of natives approached us; and, beckoning them to land, an elderly man and woman came on fhore. I gave the woman a fmall knife, making her understand, that I would give her a much larger one for fome fish. She made figns to me to follow her. I had proceeded with them about a mile, when the man, in croffing a flony beach, fell down, and cut his foot very much. This made me ftop; upon which the woman pointed to the man's eyes, which, I observed, were covered with a thick, white film. He afterward kept close to his wife, who apprized him of the obstacles in his way. The woman had a little child on her back, covered with the hood of her jacket: and which I took for a bundle, till I heard it cry. At about two miles diftance we came to their open skin boat, which was turned on its side, the convex part toward the wind, and ferved for their house. I was now made to perform a fingular operation on the man's eyes. First, I was directed to hold my breath; afterward, to breathe on the diseased eyes; and next, to spit on them. The woman then took both my hands, and preffing them to his flomach, held them there for some time, while she related fome calamitous hiftory of her family; pointing fometimes to her hufband, 3 Q VOL. II. fometimes

the fhips amply supplied with wood; and had carried on board about twelve tons of water to each.

Monday 14.

On the 14th, a party of men were fent on shore to cut brooms, which we were in want of, and the branches of spruce-trees for brewing beer. Toward noon, every body was taken on board; for the wind, freshening, had raised such a surf on the beach, that the boats could not continue to land without great difficulty. Some doubts being still entertained, whether the coast we were now upon belonged to an island, or the American continent; and the shallowness of the water putting it out of our power to determine this with our ships, I sent Lieutenant King, with two boats under his command, to make such searches as might leave no room for a variety of opinions on the subject \*. Next day, the ships removed over to the bay, which

Tuefday 15.

is

fometimes to a frightful cripple belonging to the family, and fometimes to her child. I purchased all the fish they had, consisting of very fine salmon, salmon-trout, and mullet; which were delivered most saithfully to the man I sent for them. The man was about five seet two inches high, and well made; his colour, of a light copper; his hair black and short, and with little beard. He had two holes in his under-lip, but no ornaments in them. The woman was short and squat, with a plump round face; wore a deer-skin jacket with a large hood; and had on wide boots. The teeth of both were black, and seemed as if they had been filed down level with the gums. The woman was punctured from the lip to the chin."

- \* Captain King has been so good as to communicate his instructions on this occasion, and the particulars of the fatigue he underwent, in carrying them into execution:
- "You are to proceed to the Northward as far as the extreme point we faw on Wednesday last, or a little further, if you think it necessary; land there, and en-
- deavour, from the heights, to discover whether the land you are then upon, sup-
- of posed to be the island of Alaschka, is really an island, or joins to the land on the
- " East, supposed to be the continent of America. If the former, you are to satisfy
- " yourfelf with the depth of water in the channel between them, and which way the
- " flood-tide comes. But if you find the two lands connected, lofe no time in found.
- " ing; but make the best of your way back to the ship, which you will find at anchor
- near the point of land we anchored under on Friday last. If you perceive any likeli-

& hood

is on the South East side of Cape Denbigh, where we anchored in the afternoon. Soon after, a few of the natives came off in their small canoes, and bartered some dried salmon for such trisles as our people had to give them.

1778. September.

"hood of a change of weather for the worse, you are, in that case, to return to the hip, although you have not performed the service you are sent upon. And, at any rate, you are not to remain longer upon it than four or sive days; but the sooner it is done the better. If any unforeseen, or unavoidable accident, should force the ships off the coast, so that they cannot return at a reasonable time, the rendezvous is at the harbour of Samganoodha; that is, the place where we last completed our water."

"JAMES COOK."

" To Lieutenant King."

"Our cutter being hoisted out, and the fignal made for the Discovery's, at eight at night, on the 14th, we fet out. It was a little unlucky, that the boats crews had been much fatigued during the whole day in bringing things from the shore. They pulled stoutly, without rest or intermission, toward the land, till one o'clock in the morning of the 15th. I wanted much to have got close to it, to have had the advantage of the wind. which had very regularly, in the evening, blown from the land, and in the day-time down the Sound, from the North North East, and was contrary to our course; but the men were, at this time, too much fatigued to press them farther. We, therefore, fet our fails, and flood across the bay, which the coast forms to the West of Baldhead, and steered for it. But, as I expected, by three o'clock, the wind headed us; and, as it was in vain to endeavour to fetch Baldhead with our fails, we again took to the oars. The Discovery's boat (being a heavy king's-built cutter, while ours was one from Deal) had, in the night-time, detained us very much, and now we foon pulled out of fight of her; nor would I wait, being in great hopes to reach the extreme point that was in fight, time enough to afcend the heights before dark, as the weather was at this time remarkably clear and fine; and we could fee to a great distance. By two o'clock we had got within two miles of Baldhead, under the lee of the high land, and in smooth water; but, at the moment our object was nearly attained, all the men, but two, were fo overcome with fatigue and fleep, that my utmost endeavours to make them put on were ineffectual. They, at length, dropped their oars, quite exhausted, and fell asleep in the bottom of the boat. Indeed, considering that they had fet out fatigued, and had now been fixteen hours, out of the eighteen fince they left the thip, pulling in a poppling fea, it was no wonder that their strength and spirits should be worn out for want of sleep and refreshments. The two gentlemen, who were with me, and myself, were now obliged to lay hold of the ears; and, by a little after three, we landed between the Baldhead and a projecting point to the Eastward."

At day-break, on the 16th, nine men, each in his canoe, paid us a visit. They approached the ship with some caution; and evidently came with no other view than to gratify their curiosity. They drew up abreast of each other, under our stern, and gave us a song; while one of their number beat upon a kind of drum, and another made a thousand antic motions with his hands and body. There was, however, nothing savage, either in the song, or in the gestures that accompanied it. None of us could perceive any difference between these people, either as to their size or features, and those whom we had met with on every other part of the coast, King George's Sound excepted. Their clothing, which consisted principally of deer-skins, was made after the same fashion; and they observed the custom of boring their under-lips, and fixing ornaments to them.

The dwellings of these people were seated close to the beach. They consist simply of a sloping roof, without any side-walls, composed of logs, and covered with grass and earth. The floor is also laid with logs; the entrance is at one end; the fire-place just within it; and a small hole is made near the door to let out the smoke.

After breakfast, a party of men were sent to the peninsular for brooms and spruce. At the same time, half the remainder of the people in each ship had leave to go and pick berries. These returned on board at noon, when the other half went on the same errand. The berries to be got here were wild currant-berries, hurtle-berries, partridge-berries, and heath-berries. I also went ashore myself, and walked over part of the peninsula. In several places there was very good grass; and I hardly saw a spot, on which some vegetable was not growing. The low land which

which connects this peninfula with the continent, is full of narrow creeks; and abounds with ponds of water, fome of which were already frozen over. There were a great many geefe and buftards; but so shy, that it was not possible to get within musket-shot of them. We also met with some snipes; and on the high ground were partridges of two forts. Where there was any wood, musquitoes were in plenty. Some of the officers, who travelled farther than I did, met with a few of the natives of both sexes, who treated them with civility.

It appeared to me, that this peninfula must have been an island in remote times; for there were marks of the sea having slowed over the islamus. And, even now, it appeared to be kept out by a bank of sand, stones, and wood thrown up by the waves. By this bank it was evident, that the land was here encroaching upon the sea, and it was easy to trace its gradual formation.

About feven in the evening, Mr. King returned from his expedition; and reported, that he proceeded with the boats about three or four leagues farther than the ships had been able to go; that he then landed on the West side; that, from the heights, he could see the two coasts join, and the inlet to terminate in a small river or creek, before which were banks of sand or mud; and every where shoal water. The land too, was low and swampy for some distance to the Northward; then it swelled into hills; and the complete junction of those, on each side of the inlet, was easily traced.

From the elevated fpot on which Mr. King furveyed the Sound, he could distinguish many extensive vallies, with rivers running through them, well wooded, and bounded by hills of a gentle ascent and moderate height. One of these rivers

to the North West appeared to be considerable; and, from its direction, he was inclined to think, that it emptied itself into the sea at the head of the bay. Some of his people, who penetrated beyond this into the country, found the trees larger, the farther they advanced.

In honour of Sir Fletcher Norton \*, Speaker of the House of Commons, and Mr. King's near relation, I named this inlet Norton's Sound. It extends to the Northward as far as latitude of 64° 55'. The bay, in which we were now at anchor, lies on the South East side of it; and is called by the natives Chacktoole. It is but an indifferent station; being exposed to the South and South West winds. Nor is there a harbour in all this Sound. But we were so fortunate as to have the wind from the North and North East all the time, with remarkable sine weather. This gave us an opportunity to make no less than seventy-seven sets of lunar observations, between the 6th and 17th inclusive. The mean result of these made the longitude of the anchoring-place, on the West side of the Sound, to be - 197° 13'

Latitude - - - 64° 31'

Variation of the compass - 25° 45' East.

Dip of the needle - - 76° 25'

Of the tides it was observed, that the night-flood rose about two or three feet, and that the day-flood was hardly perceivable.

Having now fully fatisfied myself, that Mr. Stæhlin's map must be erroneous; and, having restored the American continent to that space which he had occupied with his imaginary island of Alaschka, it was high time to think of leaving these Northern regions, and to retire to some place

\* Now Lord Grantley.

during the winter, where I might procure refreshments for my people, and a fmall fupply of provisions. Petropaulowska, or the harbour of St. Peter and St. Paul, in Kamtschatka, did not appear likely to furnish either the one or the other, for fo large a number of men. I had, besides, other reasons for not repairing thither at this time. The first, and on which all the others depended, was the great diffike I had to lie inactive for fix or feven months; which would have been the necessary consequence of wintering in any of these Northern parts. No place was fo conveniently within our reach, where we could expect to have our wants relieved, as the Sandwich Islands. To them, therefore, I determined to proceed. But before this could be carried into execution, a supply of water was necessary. With this view, I resolved to fearch the American coast for a harbour, by proceeding along it to the Southward, and thus endeavour to connect the furvey of this part of it, with that lying immediately to the North of Cape Newenham. If I failed in finding a harbour there, my plan was then to proceed to Samganoodha, which was fixed upon as our place of rendezvous, in case of feparation.

## CHAP. XI.

Discoveries after leaving Norton Sound.—Stuart's Island. -Cape Stephens. - Point Shallow-Water. - Shoals on the American Coast.—Clerke's Island.—Gore's Island.— Pinnacle Island.—Arrival at Oonalashka.— Intercourse with the Natives and Russian Traders.—Charts of the Russian Discoveries, communicated by Mr. Ismyloff.— Their Errors pointed out .- Situation of the Islands vifited by the Russians.—Account of their Settlement at Oonalashka.—Of the Natives of the Island.—Their Persons. -Drefs. - Ornaments. - Food. - Houses and domestic Utenfils.—Manufactures.—Manner of producing Fire. -Canoes. Fishing and Hunting Implements. Fishes, and Sea Animals .- Sea and Water Fowls, and Land Birds.—Land Animals, and Vegetables.—Manner of burying the Dead .- Resemblance of the Natives on this Side of America to the Greenlanders and Esquimaux — Tides.—Observations for determining the Longitude of Oonalashka.

September.
Thurfday17.

AVING weighed, on the 17th in the morning, with a light breeze at East, we steered to the Southward, and attempted to pass within Besborough Island; but, though it lies six or seven miles from the continent, were prevented, by meeting with shoal water. As we had but little wind all the

the day, it was dark before we passed the island; and the night was fpent under an eafy fail.

1778. September.

489

We refumed our courfe, at day-break on the 18th, along Friday 18. the coast. At noon, we had no more than five fathoms water. At this time the latitude was 63° 37'. Besborough Island now bore North 42° East; the Southernmost land in fight, which proved also to be an island, South 66° West; the pasfage between it and the main, South 40° West; and the neareft land about two miles diffant. I continued to fleer for this passage, until the boats, which were ahead, made the fignal for having no more than three fathoms water. On this we hauled without the island; and made the fignal for the Refolution's boat to keep between the ships and the shore.

This island, which obtained the name of Stuart's Island, lies in the latitude of 63° 35', and seventeen leagues from Cape Denbigh, in the direction of South 27° West. It is fix or feven leagues in circuit. Some parts of it are of a middling height; but, in general, it is low; with fome rocks lying off the Western part. The coast of the continent is, for the most part, low land; but we saw high land up the country. It forms a point, opposite the island, which was named Cape Stephens, and lies in latitude 63° 33', and in longitude 197° 41'. Some drift-wood was feen upon the shores, both of the island and of the continent; but not a tree was perceived growing upon either. One might anchor, upon occasion, between the North East side of this island and the continent, in a depth of five fathoms, sheltered from Westerly, Southerly, and Easterly winds. But this station would be wholly exposed to the Northerly winds, the land, in that direction, being at too great a distance to afford any fecurity. Before we reached Stuart's Island, we VOL. II. paffed 3 R

passed two small islands, lying between us and the main; and as we ranged along the coast, several people appeared upon the shore, and, by signs, seemed to invite us to approach them.

As foon as we were without the island, we steered South by West, for the Southernmost point of the continent in sight, till eight o'clock in the evening, when, having shoaled the water from six fathoms to less than four, I tacked, and stood to the Northward, into sive fathoms, and then spent the night lying off and on. At the time we tacked, the Southernmost point of land, the same which is mentioned above, and was named Point Shallow-Water, bore South half East, seven leagues distant.

We refumed our course to the Southward at day-break Saturday 19. next morning; but shoal water obliged us to haul more to the Westward. At length, we got so far advanced upon the bank, that we could not hold a North North West course, meeting fometimes with only four fathoms. The wind blowing fresh at East North East, it was high time to look for deep water, and to quit a coast, upon which we could no longer navigate with any degree of fafety. I therefore hauled the wind to the Northward, and gradually deepened the water to eight fathoms. At the time we hauled the wind, we were at least twelve leagues from the continent, and nine to the Westward of Stuart's Island. No land was seen to the Southward of Point Shallow-Water, which I judge to lie in the latitude of 63°. So that between this latitude, and Shoal Ness, in latitude 60°, the coast is entirely unexplored. Probably, it is accessible only to boats, or very small vessels; or, at least, if there be channels for larger vessels, it would require some time to find them; and I am of opinion, that they

they must be looked for near the coast. From the mast head, the fea within us appeared to be chequered with shoals; the water was very much discoloured and muddy; and considerably fresher than at any of the places where we had lately anchored. From this I inferred, that a confiderable river runs into the fea, in this unknown part.

As foon as we got into eight fathoms water, I fleered to the Westward, and afterward more Southerly, for the land discovered on the 5th, which, at noon the next day, bore Sunday 20. South West by West, ten or eleven leagues distant. At this time, we had a fresh gale at North, with showers of hail and fnow at intervals, and a pretty high fea; fo that we got clear of the shoals but just in time. As I now found that the land before us lay too far to the Westward to be Anderson's Island, I named it Clerke's Island. It lies in the latitude of 63° 15', and in the longitude of 190° 30'. It feemed to be a pretty large island, in which are four or more hills, all connected by low ground; fo that, at a diffance, it looks like a group of islands. Near its East part lies a small island remarkable by having upon it three elevated rocks. Not only the greater island, but this small spot was inhabited.

We got up to the Northern point of Clerke's Island about fix o'clock, and having ranged along its coast till dark. brought to during the night. At day-break, next morning, we Monday 21. flood in again for the coast, and continued to range along it, in fearch of a harbour, till noon; when, feeing no likelihood of fucceeding, I left it, and fleered South South Weft, for the land which we had discovered on the 29th of July; having a fresh gale at North, with showers of sleet and fnow. I remarked, that as foon as we opened the channel which feparates the two continents, cloudy weather, with 3 R 2 fnow

fnow showers immediately commenced; whereas, all the time that we were in Norton Sound, we had, with the fame wind, clear weather. Might not this be occasioned by the mountains to the North of that place attracting the vapours, and hindering them to proceed any farther?

Wednes, 23.

At day-break in the morning of the 23d, the land above mentioned appeared in fight, bearing South West, fix or feven leagues diffant. From this point of view, it resembled a group of islands; but it proved to be but one, of thirty miles in extent, in the direction of North West and South Eaft; the South Eaft end being Cape Upright, already taken notice of. The island is but narrow; especially at the low necks of land that connect the hills. I afterward found, that it was wholly unknown to the Russians; and therefore confidering it as a discovery of our own, I named it Gore's island. It appeared to be barren, and without inhabitants: at least we saw none. Nor did we see so many birds about it, as when we first discovered it. But we saw some sea-otters: an animal which we had not met with to the North of this latitude. Four leagues from Cape Upright, in the direction of South, 72° West, lies a small island, whose elevated summit terminates in several pinnacle rocks. On this account it was named Pinnacle Island. At two in the afternoon, after paffing Cape Upright, I fleered South East by South, for Samganoodha, with a gentle breeze at North North West, being resolved to spend no more time in searching for a harbour amongst islands, which I now began to suspect had no existence; at least, not in the latitude and longitude where modern map-makers have thought proper to place them. In the evening of the 24th, the wind veered to South West and South, and increased to a fresh gale.

Thursday 24.

We

We continued to firetch to the Eastward, till eight o'clock in the morning of the 25th, when, in the latitude of 58° 32', and in the longitude of 191° 10', we tacked and stood to the West; and soon after, the gale increasing, we were reduced to two courfes, and close-reefed main top-fails. Not long after, the Resolution sprung a leak, under the starboard buttock, which filled the spirit-room with water, before it was discovered; and it was so considerable as to keep one pump constantly employed. We durst not put the ship upon the other tack, for fear of getting upon the shoals that lie to the North West of Cape Newenham; but continued standing to the West, till fix in the evening of the 26th, Saturday 26. when we wore and flood to the Eastward; and then the leak no longer troubled us. This proved, that it was above the water line; which was no fmall fatisfaction. The gale was now over; but the wind remained at South and South West for fome days longer.

October-Friday 2.

At length, on the 2d of October, at day-break, we faw the island of Oonalashka, bearing South East. But as this was to us a new point of view, and the land was obscured by a thick haze, we were not fure of our fituation till noon, when the observed latitude determined it. As all harbours were alike to me, provided they were equally fafe and convenient, I hauled into a bay, that lies ten miles to the Westward of Samganoodha, known by the name of Egooch shac: but we found very deep water; fo that we were glad to get out again. The natives, many of whom lived here, vifited us at different times, bringing with them dried falmon, and other fish, which they exchanged with the seamen for tobacco. But a few days before, every ounce of tobacco that was in the ship had been distributed among them; and the quantity was not half fufficient to answer their demands. Notwithstanding

October.

Notwithstanding this, so improvident a creature is an English sailor, that they were as profuse in making their bargains, as if we had now arrived at a port in Virginia; by which means, in less than eight and forty hours, the value of this article of barter was lowered above a thousand per cent.

Saturday 3.

At one o'clock in the afternoon of the 3d, we anchored in Samganoodha Harbour; and the next morning, the carpenters of both ships were set to work to rip off the sheathing of and under the wale, on the starboard side abast. Many of the seams were found quite open; so that it was no wonder that so much water had found its way into the ship. While we lay here, we cleared the fish and spirit rooms, and the after-hold; disposing things in such a manner, that in case we should happen to have any more leaks of the same nature, the water might find its way to the pumps. And besides this work, and completing our water, we cleared the fore-hold to the very bottom, and took in a quantity of ballast.

The vegetables which we had met with, when we were here before, were now mostly in a state of decay; so that we were but little benefited by the great quantities of berries every where found ashore. In order to avail ourselves as much as possible of this useful refreshment, one third of the people, by turns, had leave to go and pick them. Considerable quantities of them were also procured from the natives. If there were any seeds of the scurvy, in either ship, these berries, and the use of spruce beer, which they had to drink every other day, effectually eradicated them.

1778.

October.

We also got plenty of fish; at first, mostly falmon, both fresh and dried, which the natives brought us. Some of the fresh falmon was in high perfection; but there was one fort, which we called hook-nofed, from the figure of its head, that was but indifferent. We drew the feine feveral times, at the head of the bay; and caught a good many falmon trout, and once a halibut that weighed two hundred and fifty-four pounds. The fifthery failing, we had recourse to hooks and lines. A boat was fent out every morning; and feldom returned without eight or ten halibut; which was more than fufficient to ferve all our people. The halibut were excellent, and there were few who did not prefer them to falmon. Thus we not only procured a supply of fish for present consumption, but had some to carry with us to sea. This enabled us to make a confiderable faving of our provisions, which was an object of no small importance.

On the 8th, I received by the hands of an Oonalashka Thursday & man, named Derramoushk, a very fingular present, confidering the place. It was a rye loaf, or rather a pye made in the form of a loaf, for it inclosed some salmon, highly feafoned with pepper. This man had the like prefent for Captain Clerke, and a note for each of us, written in a character which none of us could read. It was natural to fuppose, that this present was from some Russians now in our neighbourhood; and therefore we fent, by the fame hand, to these our unknown friends, a few bottles of rum, wine, and porter; which we thought would be as acceptable as any thing we had befides; and we foon knew, that in this we had not been mistaken. I also fent along with Derramoushk, Corporal Lediard of the marines, an intelligent man, in order to gain some farther information, with orders, that if he met with any Russians, he should endeavour

1778. October. to make them understand, that we were English, the friends and allies of their nation.

Saturday 10.

On the 10th, Lediard returned with three Russian seamen. or furriers; who, with fome others, refided at Egoochshac, where they had a dwelling-house, some store-houses, and a floop of about thirty tons burthen. One of these men was either Master or Mate of this vessel; another of them wrote a very good hand, and understood figures; and they were all three well behaved intelligent men, and very ready to give me all the information I could defire. But for want of an interpreter, we had some difficulty to understand each other. They appeared to have a thorough knowledge of the attempts that had been made by their countrymen to navigate the Frozen Ocean, and of the difcoveries which had been made from Kamtschatka, by Beering, Tscherikoff, and Spangenberg. But they feemed to know no more of Lieutenant Syndo\*, or Synd, than his name. Nor had they the least idea what part of the world Mr. Stæhlin's map referred to, when it was laid before them. When I pointed out Kamtschatka, and some other known places, upon that map, they asked, whether I had seen the islands there laid down; and on my answering in the negative, one of them put his finger upon a part of this map, where a number of islands are represented, and faid, that he had cruised there for land, but never could find any. I then laid before them my own chart; and found that they were flrangers to every part of the American coast, except what lies opposite this island. One of these men said, that he had been with Beering, in his American voyage; but must then have been very

<sup>\*</sup> See the little that is known of Synd's voyage, accompanied with a chart, in Mr. Coxe's Russian Discoveries, p. 300.

young, for he had not now, at the diffance of thirty-feven years, the appearance of being aged. Never was there greater respect paid to the memory of any distinguished person, than by these men to that of Beering. The trade in which they are engaged is very beneficial; and its being undertaken and extended to the Eastward of Kamtschatka, was the immediate confequence of the fecond voyage of that able navigator, whose misfortunes proved to be the source of much private advantage to individuals, and of public utility to the Russian nation. And yet, if his distresses had not accidentally carried him to die in the island which bears his name, and from whence the miferable remnant of his ship's crew brought back sufficient specimens of its valuable furs, probably the Russians never would have undertaken any future voyages, which could lead them to make discoveries in this sea, toward the coast of America. Indeed, after his time, government feems to have paid less attention to this; and we owe what discoveries have been fince made, principally to the enterprising spirit of private traders, encouraged, however, by the fuperintending care of the Court of Petersburg. The three Russians having remained with me all night, vifited Captain Clerke next morning; and Sunday 11 then left us, very well fatisfied with the reception they had met with; promifing to return in a few days, and to bring with them a chart of the islands lying between Oonalashka and Kamtschatka.

On the 14th, in the evening, while Mr. Webber and I Wednes. were at a village at a fmall diftance from Samganoodha, a Russian landed there, who, I found, was the principal person amongst his countrymen in this and the neighbouring islands. His name was Erasim Gregoriosf Sin Ismyloss. He arrived in a canoe carrying three persons, attended by Vol. II. 3 S twenty

1778. October. twenty or thirty other canoes, each conducted by one man I took notice, that the first thing they did, after landing, was to make a small tent for Ismyloff, of materials which they brought with them; and then they made others for themfelves, of their canoes and paddles, which they covered with grass; so that the people of the village were at no trouble to find them lodging. Ifmyloff having invited us into his tent, fet before us some dried salmon and berries; which, I was fatisfied, was the best cheer he had. He appeared to be a fenfible intelligent man; and I felt no small mortification in not being able to converse with him, unless by figns, affifted by figures, and other characters; which however were a very great help. I defired to fee him on board the next day; and accordingly he came, with all his attendants. Indeed, he had moved into our neighbourhood, for the express purpose of waiting upon us.

Thursday 15.

I was in hopes to have had by him, the chart which his three countrymen had promifed; but I was disappointed. However, he affured me I should have it; and he kept his word. I found that he was very well acquainted with the geography of these parts, and with all the discoveries that had been made in them by the Russians. On seeing the modern maps, he at once pointed out their errors. He told me, he had accompanied Lieutenant Syndo, or Synd as he called him, in his expedition to the North; and, according to his account, they did not proceed farther than the Tschukotskoi Nos, or rather than the bay of St. Laurence; for he pointed on our chart to the very place where I landed. From thence, he faid, they went to an island in latitude 63°. upon which they did not land, nor could he tell me its name. But I should guess it to be the same to which I gave the name of Clerke's Island. To what place Synd went

after

October.

after that, or in what manner he fpent the two years, during which, as Ifmyloff faid, his refearches lasted, he either could not or would not inform us. Perhaps he did not comprehend our inquiries about this; and yet, in almost every other thing, we could make him understand us. This created a fuspicion, that he had not really been in that expedition, notwithstanding his affertion.

Both Ismyloff and the others affirmed, that they knew nothing of the continent of America to the Northward; and that neither Lieutenant Synd, nor any other Russian, had ever feen it of late. They call it by the fame name which Mr. Stæhlin gives to his great island; that is Alaschka. Stachtan Nitada, as it is called in the modern maps, is a name quite unknown to these people, natives of the islands as well as Ruffians; but both of them know it by the name of America. From what we could gather from Ifmyloff and his countrymen, the Russians have made several attempts to get a footing upon that part of this continent, that lies contiguous to Oonalashka and the adjoining islands, but have always been repulfed by the natives; whom they defcribe as a very treacherous people. They mentioned two or three Captains, or Chief men, who had been murdered by them; and some of the Russians shewed us wounds which, they faid, they had received there.

Some other information, which we got from Ifmyloff, is worth recording, whether true or false. He told us, that in the year 1773, an expedition had been made into the Frozen Sea in sledges, over the ice, to three large islands that lie opposite the mouth of the river Kovyma. We were in some doubt, whether he did not mean the same expedition of 3 S 2 which October.

which Muller gives an account\*; and yet he wrote down the year, and marked the islands on the chart. But a voyage which he himself had performed, engaged our attention more than any other. He faid, that on the 12th of May 1771, he failed from Bolfcheretzk, in a Ruffian veffel, to one of the Kuril Islands, named Mareekan, in the latitude of 47°, where there is a harbour, and a Russian settlement. From this island, he proceeded to Japan, where he feems to have made but a fhort flay. For when the Japanese came to know that he and his companions were christians, they made figns for them to be gone; but did not, fo far as we could understand him, offer any infult or force. From Japan, he got to Canton; and from thence to France, in a French ship. From France, he travelled to Petersburg; and was afterward fent out again to Kamtschatka. What became of the veffel in which he first embarked, we could not learn; nor what was the principal object of the voyage. His not being able to fpeak one word of French, made this flory a little fuspicious. He did not even know the name of any one of the most common things that must have been in use every day, while he was on board the ship, and in France. And yet he feemed clear as to the times of his arriving at the different places, and of his leaving them, which he put down in writing.

<sup>\*</sup> The latest expedition of this kind, taken notice of by Muller, was in 1724. But in justice to Mr. Ismyloss, it may be proper to mention, which is done on the authority of a MS. communicated by Mr. Pennant, and the substance of which has been published by Mr. Coxe, that, so late as 1768, the Governor of Siberia sent three young officers over the ice, in sledges, to the islands opposite the mouth of the Kovyma. There seems no reason for not supposing, that a subsequent expedition of this fort might also be undertaken in 1773. Mr. Coxe, p. 324. places the expedition on sledges in 1764; but Mr. Pennant's MS. may be depended upon.

The next morning, he would fain have made me a prefent of a fea-otter skin, which, he faid, was worth eighty roubles at Kamtschatka. However, I thought proper to decline it; but I accepted of some dried fish, and several baskets of the lily, or faranne root, which is described at large in the History of Kamtschatka \*. In the afternoon, Mr. Ifmyloff, after dining with Captain Clerke, left us with all his retinue, promifing to return in a few days. Accordingly, on the 19th, he made us another vifit, and brought with Monday 19+ him the charts before mentioned, which he allowed me to copy; and the contents of which furnish matter for the following observations.

There were two of them, both manuscripts, and bearing every mark of authenticity. The first, comprehended the Penshinskian Sea; the coast of Tartary, as low as the latitude of 41°; the Kuril Islands; and the peninfula of Kamtschatka. Since this map had been made, Wawseelee Irkeechoff. Captain of the fleet, explored, in 1758, the coast of Tartary from Okotik, and the river Amur, to Japan, or 41° of latitude. Mr. Ismyloff also informed us, that great part of the fea-coast of the peninsula of Kamtschatka had been corrected by himself; and described the instrument he made use of, which must have been a theodolite. He also informed us, that there were only two harbours fit for shipping, on all the East coast of Kamtschatka, viz. the bay of Awatska, and the river Olutora, in the bottom of the Gulf of the same name; that there was not a fingle harbour upon its West coast; and that Yamfk was the only one on all the West side of the Penschinskian Sea, except Okotsk, till we come to the river Amur. The Kurile Islands afford only one har-

<sup>\*</sup> English Translation, p. 83, 84.



bour; and that is on the North East side of Mareekan, in the latitude of  $47\frac{1}{4}$ °; where, as I have before observed, the Russians have a settlement.

The fecond chart was, to me, the most interesting; for it comprehended all the discoveries made by the Russians to the Eastward of Kamtschatka, toward America; which, if we exclude the voyage of Beering and Tscherikoff, will amount to little or nothing. The part of the American coaft, with which the latter fell in, is marked in this chart, between the latitude of 58° and 581°, and 75° of longitude from Okotsk, or 2181° from Greenwich; and the place where the former anchored in 59; of latitude, and 63; of longitude from Okotsk, or 207° from Greenwich. To fay nothing of the longitude, which may be erroneous from many causes, the latitude of the coast, discovered by these two navigators, especially the part of it discovered by Tscherikoff, differs confiderably from the account published by Mr. Muller, and his chart. Indeed, whether Muller's chart, or this now produced by Mr. Ifmyloff, be most erroneous in this respect, it may be hard to determine; though it is not now a point worth discussing. But the islands that lie dispersed between 52° and 55° of latitude, in the space between Kamtschatka and America, deserve some notice. According to Mr. Ifmyloff's account, neither the number nor the fituation of these islands is well ascertained. He struck out about one third of them, affuring me they had no existence; and he altered the fituation of others confiderably; which, he faid, was necessary, from his own observations. And there was no reason to doubt about this. As these islands lie all nearly under the same parallel, different navigators, being misled by their different reckonings, might eafily mistake one island, or group of islands, for another; and fancy they had made a new discovery, when they had only found old ones in a different position from that assigned to them by their former visiters.

October.

The islands of St. Macarius, St. Stephen, St. Theodore, St. Abraham, Seduction Island, and some others, which are to be found in Mr. Muller's chart, had no place in this now produced to us; nay, both Mr. Ifmyloff, and the others affured me, that they had been feveral times fought for in vain. And yet it is difficult to believe, how Mr. Muller, from whom fubfequent map-makers have adopted them, could place them in his chart without fome authority. Relying, however, on the testimony of these people, whom I thought competent witnesses, I have left them out of my chart; and made fuch corrections amongst the other islands as I was told was necessary. I found there was wanting another correction; for the difference of longitude, between the Bay of Awatika, and the harbour of Samganoodha, according to aftronomical observations, made at these two places, is greater by five degrees and a half, than it is by the chart. This error I have supposed to be infused throughout the whole, though it may not be fo in reality. There was also an error in the latitude of some places; but this hardly exceeded a quarter of a degree.

I shall now give some account of the islands; beginning with those that lie nearest to Kamtschatka, and reckoning the longitude from the harbour of Petropaulowska, in the Bay of Awatska. The first is Beering's Island, in 55° of latitude, and 6° of longitude. Ten leagues from the South end of this, in the direction of East by South, or East South East, lies Maidenoi Ostroff, or the Copper Island. The next island is Atakou, laid down in 52° 45' of latitude, and in

October.

is or 16° of longitude. This island is about eighteen leagues in extent, in the direction of East and West; and seems to be the same land which Beering fell in with, and named Mount St. John. But there are no islands about it, except two inconsiderable ones, lying three or four leagues from the East end, in the direction of East North East.

We next come to a group, confisting of fix or more islands; two of which, Atghka and Amluk are tolerably large; and in each of them is a good harbour. The middle of this group lies in the latitude of 52° 30', and 28° of longitude from Awatska; and its extent, East and West, is four degrees. These are the isless that Mr. Ismyloss said were to be removed four degrees to the East, which is here done. And in the situation they have in my chart, was a group, consisting of ten small islands, which, I was told, were wholly to be struck out; and also two islands lying between them and the group to which Oonalashka belongs. In the place of these two, an island called Amoghta (which in the chart was situated in the latitude of 51° 45', and 4° of longitude to the West) was brought.

Nothing more need be faid to shew how erroneous the situation of many of these islands may be; and for which I am in nowise accountable. But the position of the largest group, of which Oonalashka is one of the principal islands, and the only one in which there is a harbour, is not liable to any such errors. Most of these islands were seen by us; and consequently their latitude and longitude were pretty exactly determined; particularly the harbour of Samganoodha in Oonalashka, which must be looked upon as a fixed point. This group of islands may be said to extend as far at Halibut Isles, which are forty leagues from Oonalashka

lashka toward the East North East. Within these isles, a passage was marked in Ismyloss's chart, communicating with Bristol Bay; which converts about sisteen leagues of the coast, that I had supposed to belong to the continent, into an island, distinguished by the name of Ooneemak. This passage might easily escape us, as we were informed that it is very narrow, shallow, and only to be navigated through with boats, or very small vessels.

It appeared by the chart, as well as by the testimony of Ifmyloff and the other Ruffians, that this is as far as their countrymen have made any discoveries, or have extended themselves, fince Beering's time. They all said, that no Ruffians had fettled themselves so far to the East as the place where the natives gave the note to Captain Clerke; which Mr. Ifmyloff, to whom I delivered it, on perufing it, faid, had been written at Oomanak. It was, however, from him that we got the name of Kodiak \*, the largest of Schumagin's Islands; for it had no name upon the chart produced by him. The names of all the other islands were taken from it, and we wrote them down as pronounced by him. He faid, they were all fuch as the natives themselves called their islands by; but, if fo, fome of the names feem to have been ftrangely altered. It is worth observing, that no names were put to the islands which Ismyloff told us were to be struck out of the chart; and I confidered this as some confirmation that they have not existence.

I have already observed, that the American continent is here called, by the Russians, as well as by the islanders, Alaschka; which name, though it properly belong only to

<sup>\*</sup> A Russian ship had been at Kodiack, in 1776; as appears from a MS. obligingly communicated by Mr. Pennant.

the country adjoining to Oonemak, is used by them when speaking of the American continent in general, which they know perfectly well to be a great land.

This is all the information I got from these people, relating to the geography of this part of the world; and I have reason to believe that this was all the information they were able to give. For they assured me, over and over again, that they knew of no other islands, besides those which were laid down upon this chart; and that no Russian had ever seen any part of the continent of America to the Northward, except that which lies opposite the country of the Tschutskis.

If Mr. Stæhlin was not grossly imposed upon, what could induce him to publish a map, so singularly erroneous; and in which many of these islands are jumbled together in regular confusion, without the least regard to truth? And yet, he is pleased to call it a very accurate little map \*. Indeed, it is a map to which the most illiterate of his illiterate seafaring countrymen would have been ashamed to set his name.

Wednef. 21.

Mr. Ismyloff remained with us till the 21st, in the evening, when he took his final leave. To his care I intrusted a letter to the Lords Commissioners of the Admiralty; in which was inclosed a chart of all the Northern coasts I had visited. He said there would be an opportunity of sending it to Kamtschatka, or Okotsk, the ensuing spring; and that it would be at Petersburg the following winter. He gave me a letter to Major Behm, Governor of Kamtschatka, who resides at Bolscheretsk; and another to the commanding Of-

<sup>\*</sup> Stæhlin's New Northern Archipelago, p. 15.

ficer at Petropaulowska. Mr. Ismyloff seemed to have abilities that might entitle him to a higher station in life, than that in which we found him. He was tolerably well versed in aftronomy, and in the most useful branches of the mathematics. I made him a present of an Hadley's octant; and though, probably, it was the first he had ever seen, he made himself acquainted, in a very short time, with most of the uses to which that instrument can be applied.

1778. October.

In the morning of the 22d, we made an attempt to get to Thursday 21. fea, with the wind at South East, which miscarried. The following afternoon, we were visited by one Jacob Ivanovitch Friday 23. Sopofnicoff, a Ruffian, who commanded a boat, or fmall veffel, at Oomanak. This man had a great share of modefly; and would drink no strong liquor, of which the rest of his countrymen, whom we had met with here, were immoderately fond. He feemed to know more accurately what fupplies could be got at the harbour of Petropaulowska, and the price of the different articles, than Mr. Ismyloff. But, by all accounts, every thing we should want at that place was very scarce, and bore a high price. Flour, for instance, was from three to five roubles the pood\*; and deer, from three to five roubles each. This man told us that he was to be at Petropaulowska in May next; and, as I understood, was to have the charge of my letter. He seemed to be exceedingly defirous of having some token from me to carry to Major Behm; and, to gratify him, I fent a small spyingglafs.

After we became acquainted with these Russians, some of our gentlemen, at different times, visited their settlement on

\* 36 lb.

3 T 2

the

Qctober.

the island; where they always met with a hearty welcome. This fettlement confifted of a dwelling-house, and two storehouses. And, besides the Russians, there was a number of the Kamtschadales, and of the natives, as servants, or slaves, to the former. Some others of the natives, who feemed independent of the Russians, lived at the same place. Such of them as belonged to the Ruffians were all males; and they are taken, or, perhaps, purchased from their parents when young. There was, at this time, about twenty of these, who could be looked upon in no other light than as children. They all live in the fame house; the Russians at the upper end, the Kamtschadales in the middle; and the natives at the lower end; where is fixed a large boiler for preparing their food, which confifts chiefly of what the fea produces, with the addition of wild roots and berries. There is little difference between the first and last table, besides what is produced by cookery, in which the Russians have the art to make indifferent things palatable. I have eat whale's flesh of their dreffing, which I thought very good; and they made a kind of pan-pudding of falmon roe, beaten up fine, and fried, that is no bad fuccedaneum for bread. They may, now and then, tafte real bread, or have a dish in which flour is an ingredient; but this can only be an occasional luxury. If we except the juice of berries, which they fip at their meals, they have no other liquor besides pure water; and it feems to be very happy for them that they have nothing stronger.

As the island supplies them with food, so it does, in a great measure, with clothing. This consists chiefly of skins, and is, perhaps, the best they could have. The upper garment is made like our waggoner's frock, and reaches as low as the knee. Besides this, they wear a waistcoat or two, a pair

of breeches; a fur cap; and a pair of boots, the foles and upper leathers of which are of Russian leather; but the legs are made of some kind of strong gut. Their two Chiefs, Ismyloss and Ivanovitch, wore each a calico frock; and they, as well as some others, had shirts, which were of silk. These, perhaps, were the only part of their dress not made amongst themselves.

There are Russians settled, upon all the principal islands between Oonalashka and Kamtschatka, for the sole purpose of collecting furs. Their great object is the sea beaver or otter. I never heard them inquire after any other animal; though those, whose skins are of inferior value, are also made part of their cargoes. I never thought to ask how long they have had a settlement upon Oonalashka, and the neighbouring isles; but, to judge from the great subjection the natives are under, this cannot be of a very late date\*. All these furriers are relieved, from time to time, by others. Those we met with arrived here from Okotsk, in 1776, and are to return in 1781; so that their stay at the island will be four years at least.

It is now time to give fome account of the native inhabitants. To all appearance, they are the most peaceable, inoffensive people, I ever met with. And, as to honesty, they might serve as a pattern to the most civilized nation upon earth. But, from what I saw of their neighbours, with whom the Russians have no connection, I doubt whether this was their original disposition; and rather think that it has been the consequence of their present state of subjection. Indeed, if some of our gentlemen did

<sup>\*</sup> The Russians began to frequent Oonalashka in 1762. See Coxe's Russian Discoveries, ch. viii. p. 80.



not misunderstand the Russians, they had been obliged to make some severe examples\*, before they could bring the islanders into any order. If there were severities inslicted at first, the best apology for them is, that they have produced the happiest consequences; and, at present, the greatest harmony subsists between the two nations. The natives have their own Chiefs in each island, and seem to enjoy liberty and property unmolested. But whether or no they are tributaries to the Russians, we could never find out. There was some reason to think that they are.

These people are rather low of stature, but plump and well shaped; with rather short necks; swarthy chubby faces; black eyes; small beards; and long, straight, black hair; which the men wear loose behind, and cut before, but the women tie up in a bunch.

Their dress has been occasionally mentioned. Both sexes wear the same in fashion; the only difference is in the materials. The women's frock is made of seal skin; and that of the men, of the skins of birds; both reaching below the knee. This is the whole dress of the women. But, over the frock, the men wear another made of gut, which resists water; and has a hood to it, which draws over the head. Some of them wear boots; and all of them have a kind of oval snouted cap, made of wood, with a rim to admit the head. These caps are dyed with green and other colours; and round the upper part of the rim, are stuck the long bristles of some sea-animal, on which are strung glass beads; and on the front is a small image or two made of bone.

<sup>\*</sup> See the particulars of hostilities between the Russians and natives, in Coxe, as cited above.

meat

They make use of no paint; but the women puncture their faces slightly; and both men and women bore the under lip, to which they fix pieces of bone. But it is as uncommon, at Oonalashka, to see a man with this ornament, as to see a woman without it. Some fix beads to the upper lip, under the nostrils; and all of them hang ornaments in their ears.

Their food confifts of fish, fea-animals, birds, roots, and berries; and even of fea-weed. They dry large quantities of fish in summer; which they lay up in small huts for winter use; and, probably, they preserve roots and berries for the same time of scarcity. They eat almost every thing raw. Boiling and broiling were the only methods of cookery that I saw them make use of; and the first was probably learnt from the Russians. Some have got little brass kettles; and those who have not, make one of a slat stone, with sides of clay, not unlike a standing pye.

I was once present, when the Chief of Oonalashka made his dinner of the raw head of a large halibut, just caught. Before any was given to the Chief, two of his servants eat the gills, without any other dressing, besides squeezing out the slime. This done, one of them cut off the head of the sish, took it to the sea and washed it; then came with it, and sat down by the Chief; first pulling up some grass, upon a part of which the head was laid, and the rest was strewed before the Chief. He then cut large pieces off the cheeks, and laid these within the reach of the great man, who swallowed them with as much satisfaction as we should do raw oysters. When he had done, the remains of the head were cut in pieces, and given to the attendants, who tore off the

meat with their teeth, and gnawed the bones like fo many dogs.

As these people use no paint, they are not so dirty in their persons as the savages who thus besmear themselves; but they are full as loufy and filthy in their houses. Their method of building is as follows: They dig, in the ground, an oblong fquare pit, the length of which feldom exceeds fifty feet, and the breadth twenty; but in general the dimensions are smaller. Over this excavation they form the roof of wood which the fea throws ashore. This roof is covered first with grass, and then with earth; so that the outward appearance is like a dunghill. In the middle of the roof, toward each end, is left a fquare opening, by which the light is admitted; one of these openings being for this purpose only, and the other being also used to go in and out by, with the help of a ladder, or rather a post, with steps cut in it \*. In some houses there is another entrance below: but this is not common. Round the fides and ends of the huts, the families (for feveral are lodged together) have their feparate apartments, where they fleep, and fit at work; not upon benches, but in a kind of a concave trench, which is dug all round the infide of the house, and covered with mats; fo that this part is kept tolerably decent. But the middle of the house, which is common to all the families, is far otherwife. For, although it be covered with dry grafs, it is a receptacle for dirt of every kind, and the place for the urine trough; the stench of which is not mended by

<sup>\*</sup> Mr. Coxe's description of the habitations of the natives of Oonalashka, and the other Fox Islands, in general, agrees with Captain Cook's. See Russian Discoveries, p. 149. See also Histoire des différents Peuples soumis à la Domination des Russes, par M. Levesque, Tom. I. p. 40, 41.

raw hides, or leather being almost continually sleeped in it. Behind and over the trench, are placed the few effects they are possessed of; such as their clothing, mats, and skins.

October.

Their household furniture confists of bowls, spoons, buckets, piggins or cans, matted baskets, and perhaps a Rusfian kettle or pot. All these utenfils are very neatly made, and well formed; and yet we faw no other tools among them but the knife and the hatchet; that is, a small flat piece of iron, made like an adze, by fitting it into a crooked wooden These were the only instruments we met with there, made of iron. For although the Russians live amongst them, we found much less of this metal in their possesfion, than we had met with in the possession of other tribes on the American continent, who had never feen, nor perhaps had any intercourse with the Russians. Probably, a a few beads, a little tobacco and fnuff, purchase all they have to spare. There are few, if any of them, that do not both fmoke, and chew tobacco, and take fnuff; a luxury that bids fair to keep them always poor.

They did not feem to wish for more iron, or to want any other instruments, except sewing needles, their own being made of bone. With these they not only sew their canoes, and make their clothes, but also very curious embroidery. Instead of thread, they use the fibres of sinews, which they split to the thickness which each fort of work requires. All sewing is performed by the women. They are the taylors, shoemakers, and boat-builders, or boat-coverers; for the men, most probably, construct the frame of wood over which the skins are sewed. They make mats and baskets of grass, that are both beautiful and strong. Indeed, there is a neatness Vol. II.

and perfection in most of their work, that shews they neither want ingenuity nor perfeverance.

I faw not a fire-place in any one of their houses. They are lighted, as well as heated, by lamps; which are simple, and yet answer the purpose very well. They are made of a flat stone, hollowed on one side like a plate, and about the same size, or rather larger. In the hollow part they put the oil, mixed with a little dry grass, which serves the purpose of a wick. Both men and women frequently warm their bodies over one of these lamps, by placing it between their legs, under their garments, and sitting thus over it for a few minutes.

They produce fire both by collision and by attrition; the former by firiking two flones one against another; on one of which a good deal of brimstone is first rubbed. The latter method is with two pieces of wood; one of which is a flick of about eighteen inches in length, and the other a flat piece. The pointed end of the flick they press upon the other, whirling it nimbly round as a drill; thus producing fire in a few minutes. This method is common in many parts of the world. It is practifed by the Kamtschadales, by these people, by the Greenlanders, by the Brazilians, by the Otaheiteans, by the New Hollanders; and probably by many other nations. Yet fome learned and ingenious men have founded an argument on this custom to prove, that this and that nation are of the fame extraction. But accidental agreements, in a few particular inflances. will not authorife fuch a conclusion; nor will a difagreement, either in manners or customs, between two different nations, of course, prove that they are of different extraction. I could support this opinion by many instances besides the one just mentioned.

October.

No fuch thing as an offensive or even defensive weapon was feen amongst the natives of Oonalashka. We cannot suppose that the Russians found them in such a defenceless state; it is more probable that, for their own fecurity, they have difarmed them. Political reasons too may have induced the Russians not to allow these islanders to have any large canoes; for it is difficult to believe they had none fuch originally, as we found them amongst all their neighbours. However, we faw none here but one or two belonging to the Russians. The canoes made use of by the natives are the smallest we had any where feen upon the American coast; though built after the same manner, with some little difference in the construction. The stern of these terminates a little abruptly; the head is forked; the upper point of the fork projecting without the under one, which is even with the furface of the water. Why they should thus construct them is difficult to conceive; for the fork is apt to catch hold of every thing that comes in the way; to prevent which, they fix a piece of small stick from point to point. In other respects, their canoes are built after the manner of those used by the Greenlanders and Esquimaux; the framing being of slender laths, and the covering of feal-skins. They are about twelve feet long; a foot and a half broad in the middle; and twelve or fourteen inches deep. Upon occasion, they can carry two persons; one of whom is stretched at full length in the canoe; and the other fits in the feat, or round hole, which is nearly in the middle. Round this hole is a rim or hoop of wood, about which is fewed gut-skin, that can be drawn together, or opened like a purfe, with leathern thongs fitted to the outer edge. The man feats himfelf in this place; draws the fkin



tight round his body over his gut frock, and brings the ends of the thongs, or purfe-string, over the shoulder to keep it in its place. The fleeves of his frock are tied tight round his wrifts; and it being close round his neck, and the hood drawn over his head, where it is confined by his cap, water can fcarcely penetrate either to his body, or into the canoe. If any should, however, infinuate itself, the boatman carries a piece of spunge with which he dries it up. He uses the double-bladed paddle, which is held with both hands in the middle, flriking the water with a quick regular motion, first on one fide, and then on the other. By this means, the canoe is impelled at a great rate, and in a direction asstraight as a line can be drawn. In failing from Egooch-Thak to Samganoodha, two or three canoes kept way with the ship, though she was going at the rate of seven miles an bour.

Their fishing and hunting implements lie ready upon the canoes, under straps fixed for the purpose. They are all made, in great perfection, of wood and bone; and differ very little from those used by the Greenlanders, as they are described by Crantz. The only difference is in the point of the missile dart; which, in some we saw here, is not above an inch long; whereas Crantz says, that those of the Greenlanders are a foot and a half in length. Indeed, these darts, as well as some others of their instruments, are so curious, that they deserve a particular description; but as many of them were brought away on board the ships, this can be done, at any time, if thought necessary. These people are very expert in striking sish, both in the sea, and in rivers. They also make use of hooks and lines, nets and wears. The hooks are composed of bone, and the lines of sinews.

The fishes which are common to other northern seas, are found here; such as whales, grampusses, porpoises, sword-fish, halibut, cod, salmon, trout, soals, slat-sish; several other sorts of small sish; and there may be many more that we had no opportunity of seeing. Halibut and salmon seem to be in the greatest plenty; and on them the inhabitants of these isles subsist chiefly; at least, they were the only fort of sish, except a few cod, which we observed to be laid up for their winter store. To the North of 60°, the sea is, in a manner, distitute of small sish of every kind; but then whales are more numerous.

Seals, and that whole tribe of fea-animals, are not so numerous as in many other seas. Nor can this be thought strange, since there is hardly any part of the coast, on either continent, nor any of the islands lying between them, that is not inhabited, and whose inhabitants hunt these animals for their food and clothing. Sea-horses are, indeed, in prodigious numbers about the ice; and the sea-otter is, I believe, no where found but in this sea. We sometimes saw an animal, with a head like a seal's, that blew after the manner of whales. It was larger than a feal, and its colour was white, with some dark spots. Probably this was the sea-cow, or manati.

I think I may venture to affert, that fea and water fowls are neither in fuch numbers, nor in fuch variety, as with us in the northern parts of the Atlantic Ocean. There are fome, however, here, that I do not remember to have feen any where elfe; particularly the alca monochroa of Steller, before mentioned; and a black and white duck, which I conceive to be different from the stone-duck described by Krasheninikoff\*. All the other birds feen by us are mentioned

<sup>\*</sup> History of Kamtschatka. Eng. Trans. p. 160.

by this author, except fome that we met with near the ice; and most, if not all of these, are described by Martin in his voyage to Greenland. It is a little extraordinary, that penguins, which are common in many parts of the world, should not be found in this sea. Albatrosses too are so very scarce, that I cannot help thinking that this is not their proper climate.

The few land-birds that we met with are the same with those in Europe; but there may be many others which we had no opportunity of knowing. A very beautiful bird was shot in the woods at Norton Sound; which, I am told, is sometimes found in England, and known by the name of chatterer. Our people met with other small birds there, but in no great variety and abundance; such as the woodpecker, the bullsinch, the yellow sinch, and a small bird called a tit-mouse.

As our excursions and observations were confined wholly to the sea-coast, it is not to be expected, that we could know much of the animals or vegetables of the country. Except musquitoes, there are few other insects; nor reptiles, that I saw, but lizards. There are no deer upon Oonalashka, or upon any other of the islands. Nor have they any domestic animals; not even dogs. Foxes and weasels were the only quadrupeds we saw; but they told us, that they had hares also, and the marmottas mentioned by Krasheninikoss. Hence it is evident, that the sea and rivers supply the greatest share of food to the inhabitants. They are also obliged to the sea for all the wood made use of for building, and other necessary purposes; for not a stick grows upon any of the islands, nor upon the adjacent coast of the continent.

The learned tell us, that the feeds of plants are, by various means, conveyed from one part of the world to another; even to islands in the midst of great oceans, and far remote from any other land. How comes it to pass, that there are no trees growing on this part of the continent of America, nor any of the islands lying near it? They are certainly as well fituated for receiving feeds, by all the various ways I have heard of, as any of those coasts are that abound in wood. May not nature have denied to fome foil the power of raising trees, without the affishance of art? As to the drift wood, upon the shores of the islands, I have no doubt that it comes from America. For although there may be none on the neighbouring coast, enough may grow farther up the country, which torrents in the fpring may break loofe, and bring down to the fea. And not a little may be conveyed from the woody coasts, though they lie at a greater distance.

There are a great variety of plants at Oonalashka; and most of them were in slower the latter end of June. Several of them are such as we find in Europe, and in other parts of America, particularly in Newfoundland; and others of them, which are also met with in Kamtschatka, are eat by the natives both there and here. Of these, Krashenini-koss has given us descriptions. The principal one is the saranne, or lily root; which is about the size of a root of garlick, round, made up of a number of small cloves, and grains like groats. When boiled, it is somewhat like saloop; the taste is not disagreeable, and we found means to make some good dishes with it. It does not seem to be in great plenty; for we got none but what Ismyloss gave us.

We must reckon amongst the food of the natives, some other wild roots; the stalk of a plant resembling angelica;

and berries of feveral different forts; fuch as bramble berries; cranberries; hurtle-berries; heath-berries; a small red berry, which, in Newfoundland, is called partridge-berry; and another brown berry, unknown to us. This has somewhat of the taste of a sloe, but is unlike it in every other respect. It is very astringent, if eaten in any quantity. Brandy might be distilled from it. Captain Clerke attempted to preserve some; but they fermented, and became as strong as if they had been steeped in spirits.

There were a few other plants, which we found ferviceable, but are not made use of by either Russians or natives. Such as wild pursiain; pea-tops; a kind of scurvy-grass; cresses, and some others. All these, we found very palatable, dressed either in soups or in sallads. On the low ground, and in the vallies, is plenty of grass, which grows very thick, and to a great length. I am of opinion, that cattle might subsist at Oonalashka all the year round, without being housed. And the soil, in many places, seemed capable of producing grain, roots, and vegetables. But, at present, the Russian traders, and the natives, seem satisfied with what nature brings forth.

Native fulphur was feen amongst the inhabitants of the island; but I had no opportunity of learning where they got it. We found also ochre; a stone that gives a purple colour; and another that gives a very good green. It may be doubted, whether this last is known. In its natural state, it is of a greyish green colour, coarse and heavy. It easily dissolves in oil; but when put into water, it entirely loses its properties. It seemed to be scarce in Oonalashka; but we were told, that it was in greater plenty on the island Oonemak. As to the stones about the shore and hills, I saw nothing in them that was uncommon,

The people of Oonalashka bury their dead on the summits of hills, and raise a little hillock over the grave. In a walk into the country, one of the natives, who attended me, pointed out several of these receptacles of the dead. There was one of them, by the side of the road leading from the harbour to the village, over which was raised a heap of slones. It was observed, that every one who passed it, added one to it. I saw in the country several stone hillocks, that seemed to have been raised by art. Many of them were apparently of great antiquity.

What their notions are of the Deity, and of a future state, I know not. I am equally unacquainted with their diversions; nothing having been seen that could give us an infight into either.

They are remarkably cheerful and friendly amongst each other; and always behaved with great civility to us. The Russians told us, that they never had any connections with their women, because they were not Christians. Our people were not so scrupulous; and some of them had reason to repent that the females of Conalashka encouraged their addresses without any reserve; for their health suffered by a distemper that is not unknown here. The natives of this island are also subject to the cancer, or a complaint like it, which those whom it attacks, are very careful to conceal. They do not seem to be long-lived. I no where saw a person, man or woman, whom I could suppose to be sixty years of age; and but very sew who appeared to be above sifty. Probably their hard way of living may be the means of shortening their days.

I have frequently had occasion to mention, from the time of our arrival in Prince William's Sound, how remarkably the natives, on this North West side of America, resemble the Vol. II.

3 X Greenlanders

Greenlanders and Efquimaux, in various particulars of perfon, drefs, weapons, canoes, and the like. However, I was much less struck with this, than with the affinity which we found fubfifting between the dialects of the Greenlanders and Esquimaux, and those of Norton's Sound and Oonalashka. This will appear from a table of corresponding words, which I put together, and will be inferted in the course of this work\*. It must be observed, however, with regard to the words which we collected on this fide of America, that too much stress is not to be laid upon their being accurately represented; for, after Mr. Anderson's death, we had few who took much pains about fuch matters; and I have frequently found, that the same words written down by two or more persons, from the mouth of the same native, on being compared together, differed not a little. But flill, enough is certain, to warrant this judgment, that there is great reason to believe, that all these nations are of the same: extraction; and if fo, there can be little doubt of there being a Northern communication of some fort, by sea, between this West side of America and the East side, through Baffin's Bay; which communication, however, may be effectually shut up against ships, by ice, and other impediments. Such, at least, was my opinion at this time.

I shall now quit these Northern regions, with a few particulars relative to the tides and currents upon the coast, and an account of the astronomical observations made by us in Samganoodha Harbour.

The tide is no where confiderable but in the great river.

<sup>\*</sup> It will be found, amongst other vocabularies, at the end of the third volume.

<sup>\*</sup> Cook's River.

The flood comes from the South or South East, every where following the direction of the coast to the North Westward. Between Norton Sound and Cape Prince of Wales, we found a current setting to the North West, particularly off the Cape, and within Sledge Island. But this current extended only a little way from the coast; nor was it either consistent or uniform. To the North of Cape Prince of Wales, we found neither tide nor current, either on the American or on the Asiatic coast, though several times looked for. This gave rise to an opinion entertained by some on board our ships, that the two coasts were connected, either by land or by ice; which opinion received some strength, by our never having any hollow waves from the North, and by our seeing ice almost the whole way across.

The following are the refults of the feveral observations made ashore, during our stay in the harbour of Samganoodha.

The latitude, by the mean of feveral obferved meridian altitudes of the fun - 53° 5′ 0″

By the mean of twenty fets of lunar observations, with the fun East of the moon

By the mean of fourteen fets, with the fun and stars West of the moon

The mean of these - 193° 29′ 45″

The longitude assumed - 193° 30′ 0″

By the mean of equal altitudes of the fun, taken on the 12th, 14th, 17th, and 21ft, the time-keeper was found to be losing

3 X 2

on

on mean time 8", 8 each day; and, on the last of these days, was too slow for mean time 13h 46m 43', 98. Hence the time-keeper must have been too slow, on the 4th, the day after our arrival, by 13h 44m 26, 62; and the longitude, by Greenwich rate, will be 13h 23m 53', 8 - 200° 58' 27" By King George's (or Nootka) Sound rate 12h 56m 40s, 4 The 30th of June, the time-keeper, by 193 12 the fame rate, gave The error of the time-keeper, at that o° 18' o" West. time, was o° 39' 54" Eaft. At this time, its error was The error of the time-keeper, between our leaving Samganoodha, and our re-0° 57' 54" turn to it again, was On the 12th of October, the variation A. M. 20° 17' 2" Mean 19° 59' 15" East.

By the mean of three compasses, P. M. 19° 41' 27" Mean 19° 59' 15" East. Mean of the dip of the North end of the needle 69° 23' 30".

## CHAP. XII.

Departure from Oonalashka, and future Views .- The Island Amoghta.—Situation of a remarkable Rock.—The Strait between Oonalashka and Oonella repassed .- Progress to the South. - Melancholy Accident on board the Discovery .- Mowee, one of the Sandwich Islands, discovered. -Intercourse with the Natives .- Visit from Terreeoboo. - Another Island, called Owhyhee, discovered. - The Ships ply to Windward to get round it .- An Eclipse of the Moon observed. - The Crew refuse to drink Sugarcane Beer. - Cordage deficient in Strength. - Commendation of the Natives of Owhyhee.—The Resolution gets to Windward of the Island .- Her Progress down the South East Coast .- Views of the Country, and Visits from the Natives. - The Discovery joins. - Slow Progress Westward. - Karakakooa Bay examined by Mr. Bligh. - Vast Concourse of the Natives. - The Ships anchor in the Bay.

N the morning of Monday the 26th, we put to sea from Samganoodha Harbour; and, as the wind was Southerly, Rood away to the Westward.

October. Monday 268-

My intention was now to proceed to Sandwich Islands, there to spend a few of the winter months, in case we should meet with the necessary refreshments, and then to direct our course to Kamtschatka, so as to endeavour to be

there

Tuefday 27.

there by the middle of May, the enfuing fummer. In confequence of this refolution, I gave Captain Clerke orders how to proceed, in case of separation; appointing Sandwich Islands for the first place of rendezvous, and the harbour of Petropaulowska, in Kamtschatka, for the second.

Soon after we were out of the harbour, the wind veered

to the South East and East South East, which, by the evening, carried us as far as the Western part of Oonalashka, where we got the wind at South. With this we stretched to the Westward, till seven o'clock the next morning, when we wore, and stood to the East. The wind, by this time, had increased in such a manner as to reduce us to our three courses. It blew in very heavy squalls, attended with rain, hail, and snow.

Wednef, 28. At nine o'clock in the morning of the 28th, the island of Oonalashka bore South East, four leagues distant. We then wore and stood to the Westward. The strength of the gale was now over, and toward evening, the little wind that blew insensibly veered round to the East, where it continued but a short time before it got to North East, and increased to a very hard gale with rain. I steered first to the Southward; and as the wind inclined to the North and North West, I steered more Westerly.

Thursday 29. On the 29th, at half past six in the morning, we saw land extending from East by South to South by West, supposed to be the island Amoghta. At eight, finding that we could not weather the island, as the wind had now veered to the Westward, I gave over plying, and bore away for Oonalashka, with a view of going to the Northward and Eastward of that island, not daring to attempt a passage to the South East of it, in so hard a gale of wind. At the time

we

we bore away, the land extended from East by South half South to South South West, four leagues distant. The longitude by the time-keeper was 191° 17', and the latitude 53° 38'. This will give a very different fituation to this island from that affigned to it upon the Russian map. But it must be remembered, that this is one of the islands which Mr. Ismyloff faid was wrong placed. Indeed it is a doubt if this be Amoghta\*; for after Ismyloff had made the correction, no land appeared upon the map in this latitude; but as I have observed before, we must not look for accuracy in this chart.

At eleven o'clock, as we were fleering to the North Eaft, we discovered an elevated rock, like a tower, bearing North North East half East, four leagues distant. It lies in the latitude of 53° 57', and in the longitude of 191° 2', and hath no place in the Ruffian mapt. We must have passed very near it in the night. We could judge of its steepness from this circumftance, that the fea, which now run very high, broke no where but against it. At three in the afternoon, after getting a fight of Oonalashka, we shortened fail, and hauled the wind, not having time to get through the passage before night. At day-break the next morning, we bore away Friday 20. under courses, and close-reefed topsails, having a very hard gale at West North West, with heavy squalls, attended with fnow. At noon, we were in the middle of the strait, be-

<sup>\*</sup> On the chart of Krenitzen's and Levasheff's voyage, in 1768 and 1769, which we find in Mr. Coxe's book, p. 251. an island called Amuckta, is laid down, not very far from the place affigned to Amoghta by Captain Cook.

<sup>+</sup> Though this rock had no place in the Russian map produced by Ismyloff, it has a place in the chart of Krenitzen's and Levasheff's voyage, above referred to. That chart also agrees with Captain Cook's, as to the general position of this group of iflands. The fingularly indented fhores of the ifland of Oonalafhka are reprefented in both charts much alike. These circumstances are worth attending to, as the more modern Russian maps of this Archipelago are so wonderfully erroneous.

tween Oonalashka, and Oonella, the harbour of Samganoodha bearing South South East, one league distant. At three in the afternoon, being through the strait, and clear of the isles, Cape Providence bearing West South West, two or three leagues distant, we steered to the Southward, under double reesed top-sails and courses, with the wind at West North West, a strong gale, and fair weather.

Monday 2.

On Monday, the 2d of November, the wind veered to the Southward; and, before night, blew a violent florm, which obliged us to bring to. The Discovery fired several guns, which we answered; but without knowing on what occafion they were fired. At eight o'clock, we lost sight of her, and did not see her again till eight the next morning. At ten, she joined us; and, as the height of the gale was now over, and the wind had veered back to West North West, we made sail, and resumed our course to the Southward.

Friday 6.

Saturday 7.

The 6th, in the evening, being in the latitude of 42° 12′, and in the longitude of 201° 26′, the variation was 17° 15′ East. The next morning, our latitude being 41° 20′, and our longitude 202°, a shag, or cormorant, slew several times round the ship. As these birds are seldom, if ever, known to fly far out of sight of land, I judged that some was not far distant. However, we could see none. In the afternoon, there being but little wind, Captain Clerke came on board, and informed me of a melancholy accident that happened on board his ship, the second night after we lest Samganoodha. The main tack gave way, killed one man, and wounded the boatswain, and two or three more. In addition to this missfortune, I now learned, that, on the evening of the 3d, his sails and rigging received considerable da-

mage; and that the guns which he fired were the fignal to bring to.

1778. November.

On the 8th, the wind was at North; a gentle breeze, with Sunday 8. clear weather. On the 9th, in the latitude of 37½°, we had Monday 9. eight hours calm. This was fucceeded by the wind from the South, attended with fair weather. Availing ourselves of this, as many of our people as could handle a needle, were set to work to repair the fails; and the carpenters were employed to put the boats in order.

On the 12th at noon, being then in the latitude of 38° 14′, Thursday 12. and in the longitude of 206° 17′, the wind returned back to the Northward; and, on the 15th, in the latitude of 33° 30′, Sunday 15. it veered to the East. At this time, we saw a tropic bird, and a dolphin; the first that we had observed during the passage. On the 17th, the wind veered to the Southward, where it Tuesday 17. continued till the afternoon of the 19th, when a squall of wind and rain brought it at once round by the West to the North. This was in the latitude of 32° 26′, and in the longitude of 207° 30′.

The wind prefently increased to a very strong gale, attended with rain, so as to bring us under double-reesed topsails. In lowering down the main top-sail to rees it, the wind tore it quite out of the foot rope; and it was split in several other parts. This sail had only been brought to the yard the day before, after having had a repair. The next morning, we got another top-sail to the yard. This gale wedness. proved to be the forerunner of the trade-wind, which in latitude 25° veered to East, and East South East.

I continued to fleer to the Southward, till day-light in the morning of the 25th, at which time we were in the latitude wedness. 25.

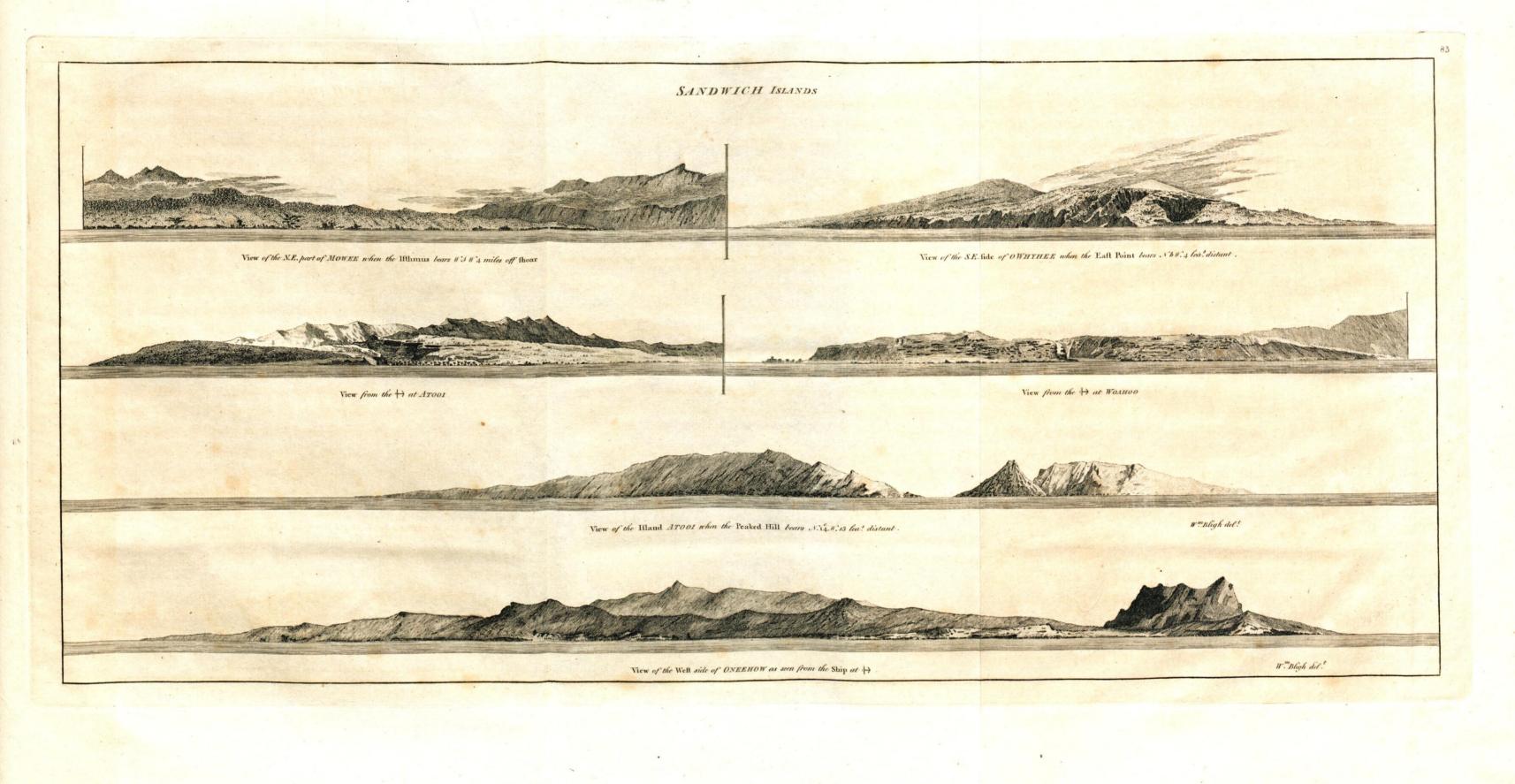
Vol. II. 3 Y of

1778. November.

of 20° 55'. I now spread the ships, and steered to the West. In the evening, we joined; and at midnight brought to. Thursday 26. At day-break, next morning, land was seen extending from South South East to West. We made fail, and stood for it. At eight, it extended from South East half South, to West; the nearest part two leagues distant. It was supposed that we faw the extent of the land to the East, but not to the West. We were now fatisfied, that the group of the Sandwich Islands had been only imperfectly discovered; as those of them which we had visited in our progress Northward, all lie to the leeward of our present station.

> In the country was an elevated faddle hill, whose fummit appeared above the clouds. From this hill, the land fell in a gentle flope, and terminated in a fleep rocky coaft, against which the sea broke in a dreadful furf. Finding that we could not weather the island, I bore up, and ranged along the coast to the Westward. It was not long before we faw people on feveral parts of the shore, and some houses and plantations. The country feemed to be both well wooded and watered; and running streams were seen falling into the fea in various places.

> As it was of the last importance to procure a supply of provisions at these islands; and experience having taught me that I could have no chance to fucceed in this, if a free trade with the natives were to be allowed; that is, if it were left to every man's difcretion to trade for what he pleafed. and in the manner he pleased; for this substantial reason. I now published an order, prohibiting all persons from trading, except fuch as should be appointed by me and Captain Clerke; and even these were enjoined to trade only for provisions and refreshments. Women were also forbidden to be admitted





admitted into the ships, except under certain restrictions. November. But the evil I meant to prevent, by this regulation, I foon found, had already got amongst them.

At noon, the coast extended from South 81° East, to North 56° West; a low flat, like an isthmus, bore South 42° West; the nearest shore three or four miles distant; the latitude was 20° 50'; and the longitude 203° 50'. Seeing some canoes coming off to us, I brought to. As foon as they got along fide, many of the people, who conducted them, came into the ship, without the least hesitation. We found them to be of the fame nation with the inhabitants of the islands more to leeward, which we had already vifited; and, if we did not mistake them, they knew of our having been there. Indeed, it rather appeared too evident; for these people had got amongst them the venereal distemper; and, as yet, I knew of no other way of its reaching them, but by an intercourse with their neighbours fince our leaving them.

We got from our visiters a quantity of cuttle-fish, for nails and pieces of iron. They brought very little fruit and roots; but told us that they had plenty of them on their island, as also hogs and fowls. In the evening, the horizon being clear to the Westward, we judged the Westernmost land in fight to be an island, separated from that off which we now were. Having no doubt that the people would return to the thips next day, with the produce of their country, I kept plying off all night, and in the morning stood close in shore. Friday 27. At first, only a few of the natives visited us; but, toward noon, we had the company of a good many, who brought with them bread-fruit, potatoes, tarro, or eddy roots, a few plantains, and fmall pigs; all of which they exchanged for nails and iron tools. Indeed, we had nothing elfe to give

them.

November.

them. We continued trading with them till four o'clock in the afternoon, when, having disposed of all their cargoes, and not seeming inclined to fetch more, we made fail, and stood off shore.

Monday 30.

While we were lying to, though the wind blew fresh, I observed that the ships drifted to the East. Consequently, there must have been a current setting in that direction. This encouraged me to ply to windward, with a view to get round the East end of the island, and so have the whole lee-side before us. In the afternoon of the 30th, being off the North East end of the island, several canoes came off to the ships. Most of these belonged to a Chief named Terreeoboo, who came in one of them. He made me a prefent of two or three fmall pigs; and we got, by barter, from the other people, a little fruit. After a flay of about two hours, they all left us, except fix or eight of their company, who chofe to remain on board. A double failing canoe came, foon after, to attend upon them; which we towed aftern all night. In the evening, we discovered another island to windward, which the natives call Owhyhee. The name of that, off which we had been for fome days, we were alfo told, is Mowee.

December. Tuesday 1. On the 1st of December, at eight in the morning, Owhyhee extended from South 22° East, to South 12° West; and Mowee from North 41° to North 83° West. Finding that we could fetch Owhyhee, I stood for it; and our visiters from Mowee not choosing to accompany us, embarked in their canoe, and went ashore. At seven in the evening, we were close up with the North side of Owhyhee; where we spent the night, standing off and on.

Wednes ?

1778.

In the morning of the 2d, we were furprized to fee the fummits of the mountains on Owhyhee covered with fnow. They did not appear to be of any extraordinary height; and yet, in some places, the snow seemed to be of a considerable depth, and to have lain there some time. As we drew near the shore, some of the natives came off to us. They were a little shy at first; but we soon enticed some of them on board; and at last prevailed upon them to return to the island, and bring off what we wanted. Soon after these reached the shore, we had company enough; and sew coming empty-handed, we got a tolerable supply of small pigs, fruit, and roots. We continued trading with them till six in the evening; when we made sail, and stood off, with a view of plying to windward round the island.

In the evening of the 4th, we observed an eelipse of the Friday 4... moon. Mr. King made use of a night-telescope, a circular aperture being placed at the object end, about one-third of the size of the common aperture. I observed with the telescope of one of Ramsden's sextants; which, I think, answers this purpose as well as any other. The following times are the means, as observed by us both.

The penumbra was visible, at least ten minutes before the beginning, and after the end of the eclipse. I measured the uneclipsed part of the moon, with one of Ramsden's fextants, several times before, at, and after the middle of the eclipse; but did not get the time of the middle so near as might have been effected by this method. Indeed these observations

were



were made only as an experiment, without aiming at much nicety. I also measured mostly one way; whereas I ought to have brought alternately the reflected and direct images to contrary sides, with respect to each other; reading the numbers off the quadrant, in one case, to the left of the beginning of the divisions; and, in the other case, to the right hand of the same. It is evident, that half the sum of these two numbers must be the true measurement, independent of the error of the quadrant; and this is the method that I would recommend.

But I am well affured, that it might have been observed much nearer; and that this method may be useful when neither the beginning nor end of an eclipse can be observed, which may often happen.

Immediately after the eclipse was over, we observed the distance of each limb of the moon from Pollux and Arietis; the one being to the East, and the other to the West. An opportunity to observe, under all these circumstances, seldom happens; but when it does, it ought not to be omitted; as, in this case, the local errors to which these observations are liable, destroy each other; which, in all other cases, would require the observations of a whole moon. The following are the results of these observations:

Myself with 
$$\begin{cases} Arietis - 204^{\circ} 22^{\prime} 07^{\prime\prime} \\ Pollux - 204^{\circ} 20^{\prime} 4^{\prime\prime} \end{cases} \text{mean} \quad 2^{\circ}4^{\circ} 21^{\prime} 5^{\prime\prime} \end{cases}$$
Mr. King with 
$$\begin{cases} Arietis - 204^{\circ} 27^{\prime} 45^{\prime\prime} \\ Pollux - 204^{\circ} 9^{\prime} 12^{\prime\prime} \end{cases} \text{mean} \quad 204^{\circ} 18^{\prime} 29^{\prime\prime} \end{cases}$$
Mean of the two means - - - 204^{\circ} 19^{\prime} 47^{\prime\prime} \end{cases}
The time-keeper, at  $4^{\circ}$  30', to which time all the lunar observations are reduced - 
$$\begin{cases} 204^{\circ} 04^{\prime} 45^{\prime\prime} \\ 204^{\prime} 04^{\prime} 45^{\prime\prime} \end{cases}$$
The

Pr778. December.

The current which I have mentioned, as fetting to the Eastward, had now ceased: for we gained but little by plying. On the 6th, in the evening, being about five leagues Sunday 6. farther up the coast, and near the shore, we had some traffic with the natives. But, as it had furnished only a trifling fupply, I flood in again the next morning, when we had a Monday 7. confiderable number of vificers; and we lay to, trading with them till two in the afternoon. By that time, we had procured pork, fruit, and roots, sufficient for four or five days. We then made fail, and continued to ply to windward.

Having procured a quantity of fugar cane; and having, upon a trial, made but a few days before, found that a strong decoction of it produced a very palatable beer, I ordered fome more to be brewed, for our general ufe. But when the cask was now broached, not one of my crew would even fo much as tafte it. As I had no motive in preparing this beverage, but to fave our spirit for a colder climate, I gave myfelf no trouble, either by exerting authority, or by having recourse to perfuasion, to prevail upon them to drink it; knowing that there was no danger of the fcurvy, fo long as we could get a plentiful fupply of other vegetables. But, that I might not be disappointed in my views, I gave orders that no grog should be served in either ship. I myself, and the officers, continued to make use of this fugar-cane beer, whenever we could get materials for brewing it. A few hops, of which we had some on board, improved it much. It has the taste of new malt beer; and I believe no one will doubt of its being very wholesome. And yet my inconsiderate crew alleged that it was injurious to their health.

December.

They had no better reason to support a resolution, which they took on our first arrival in King George's Sound, not to drink the spruce-beer made there. But, whether from a confideration that it was not the first time of their being required to use that liquor, or from some other reason, they did not attempt to carry their purpose into actual execution; and I had never heard of it till now, when they renewed their ignorant opposition to my best endeavours to serve them. Every innovation whatever, on board a ship, though ever fo much to the advantage of feamen, is fure to meet with their highest disapprobation. Both portable soup, and four krout were, at first, condemned as stuff unfit for human beings. Few commanders have introduced into their ships more novelties, as useful varieties of food and drink, than I have done. Indeed few commanders have had the fame opportunities of trying fuch experiments, or been driven to the fame necessity of trying them. It has, however, been, in a great meafure, owing to various little deviations from established practice, that I have been able to preferve my people, generally speaking, from that dreadful diffemper, the fcurvy, which has perhaps deftroyed more of our failors, in their peaceful voyages, than have fallen by the enemy in military expeditions.

Sunday 13.

I stood in again, six leagues farther to windward than we had as yet reached; and, after having some trade with the natives who visited us, returned to sea. I should have got near the shore again on the 15th, for a supply of fruit or roots, but the wind happening to be at South East by South, and South South East, I thought this a good time to stretch to the Eastward, in order to get round, or, at least, to get a

fight of the South East end of the island. The wind conti-

I kept at some distance from the coast, till the 13th, when

Tuesday 15.

nued

nued at South East by South, most part of the 16th. It was variable between South and East on the 17th; and on the 18th, it was continually veering from one quarter to another; blowing, fometimes, in hard fqualls; and, at other Friday 18. times, calm, with thunder, lightning, and rain. In the afternoon, we had the wind Westerly for a few hours; but in the evening it shifted to East by South, and we stood to the Southward, close hauled, under an easy fail, as the Difcovery was at fome distance aftern. At this time the South East point of the island bore South West by South, about five leagues distant; and I made no doubt that I should be able to weather it. But at one o'clock, next morning, it fell Saturday 19. calm, and we were left to the mercy of a North Eafterly fwell, which impelled us fast toward the land; fo that, long before day-break, we faw lights upon the shore, which was not more than a league distant. The night was dark, with thunder, lightning, and rain.

1778. December. Wednef. 16. Thurfday 17.

At three o'clock, the calm was fucceeded by a breeze from the South East by East, blowing in squalls, with rain. We flood to the North East, thinking it the best tack to clear the coast; but, if it had been day-light, we should have chosen the other. At day-break, the coast was feen extending from North by West, to South West by West; a dreadful furf breaking upon the shore, which was not more than half a league distant. It was evident, that we had been in the most imminent danger. Nor were we yet in fafety, the wind veering more Easterly; fo that, for some time, we did but just keep our distance from the coast. What made our fituation more alarming, was the leach-rope of the main topfail giving way; which was the occasion of the fail's being rent in two; and the two top-gallant fails gave way in the fame manner, though not half worn out. By taking a favourable VOL. II. 3 Z

1778. December. vourable opportunity, we foon got others to the yards; and then we left the land aftern. The Difcovery, by being at fome diffance to the North, was never near the land; nor did we fee her till eight o'clock.

On this occasion, I cannot help observing, that I have always found, that the bolt-ropes to our fails have not been of sufficient strength or substance. This, at different times, has been the source of infinite trouble and vexation; and of much expence of canvas, ruined by their giving way. I wish also, that I did not think there is room for remarking, that the cordage and canvas, and indeed all the other stores made use of in the navy, are not of equal goodness with those, in general, used in the merchant service.

It feems to be a very prevalent opinion, amongst naval officers of all ranks, that the king's stores are better than any others, and that no ships are so well sitted out as those of the navy. Undoubtedly they are in the right, as to the quantity, but, I fear, not as to the quality of the stores. This, indeed, is seldom tried; for things are generally condemned, or converted to some other use, by such time as they are half worn out. It is only on such voyages as ours, that we have an opportunity of making the trial; as our situation makes it necessary to wear every thing to the very utmost.

<sup>\*</sup> Captain Cook may, in part, be right in his comparison of some cordage used in the King's service, with what is used in that of the merchants; especially in time of war, when part of the cordage wanted in the navy is, from necessity, made by contract. But it is well known, that there is no better cordage than what is made in the King's yards. This explanation of the preceding paragraph has been subjoined, on the authority of a naval officer of distinguished rank, and great professional ability, who has, at the same time, recommended it as a necessary precaution, that ships sitted out on voyages of discovery, should be furnished with no cordage but what is made in the King's yards; and, indeed, that every article of their store, of every kind, should be the best that can be made.

As foon as day-light appeared, the natives ashore displayed a white flag, which we conceived to be a fignal of peace and friendship. Some of them ventured out after us; but the wind freshening, and it not being safe to wait, they were foon left aftern.

1778.

In the afternoon, after making another attempt to weather the Eastern extreme, which failed, I gave it up, and run down to the Difcovery. Indeed, it was of no confequence to get round the island; for we had feen its extent to the South East, which was the thing I aimed at; and, according to the information which we had got from the natives, there is no other island to the windward of this. However, as we were fo near the South East end of it, and as the least shift of wind, in our favour, would ferve to carry us round, I did not wholly give up the idea of weathering it; and therefore continued to ply.

On the 20th, at noon, this South East point bore South, Sunday 20. three leagues distant; the snowy hills West North West; and we were about four miles from the nearest shore. In the afternoon, some of the natives came off in their canoes, bringing with them a few pigs and plantains. The latter were very acceptable, having had no vegetables for fome days; but the fupply we now received was fo inconfiderable, being barely fufficient for one day, that I flood in again the next morning, till within three or four miles of Monday 21. the land, where we were met by a number of canoes, laden with provisions. We brought to, and continued trading with the people in them, till four in the afternoon; when, having got a pretty good fupply, we made fail, and ftretched off to the Northward.

1778. December.

I had never met with a behaviour to free from referve and fuspicion, in my intercourse with any tribes of savages, as we experienced in the people of this island. It was very common for them to fend up into the ship the several articles they brought off for barter; afterward, they would come in themselves, and make their bargains on the quarter-deck. The people of Otaheite, even after our repeated vifits, do not care to put fo much confidence in us. I infer from this, that those of Owhyhee must be more faithful in their dealings with one another, than the inhabitants of Otaheite are. For if little faith were observed amongst themselves, they would not be so ready to trust strangers. It is also to be observed, to their honour, that they had never once attempted to cheat us in exchanges, nor to commit a. theft. They understand trading as well as most people; and feemed to comprehend clearly the reason of our plying upon the coast. For, though they brought off provisions in great plenty, particularly pigs, yet they kept up their price; and, rather than dispose of them for less than they thought they were worth, would take them ashore again.

Tuesday 22.

On the 22d, at eight in the morning, we tacked to the Southward with a fresh breeze at East by North. At noon, the latitude was 20° 28′ 30″; and the snowy peak bore South West half South. We had a good view of it the preceding day, and the quantity of snow seemed to have increased, and to extend lower down the hill. I stood to the South East till midnight, then tacked to the North till four in the morning, when we returned to the South East tack; and, as the wind was at North East by East, we had hopes of weathering the island. We should have succeeded, if the wind

Wednef. 23.

had

had not died away, and left us to the mercy of a great fwell, which carried us fast toward the land, which was not two leagues distant. At length, we got our head off, and some light puffs of wind, which came with showers of rain, put us out of danger. While we lay, as it were, becalmed, feveral of the islanders came off with hogs, fowls, fruit, and roots. Out of one canoe we got a goofe; which was about the fize of a Muscovy duck. Its plumage was dark grey, and the bill and legs black.

At four in the afternoon, after purchasing every thing that the natives had brought off, which was full as much as we had occasion for, we made fail, and stretched to the North, with the wind at East North East. At midnight, we tacked, and flood to the South East. Upon a supposition that the Difcovery would fee us tack, the fignal was omitted; but the did not fee us, as we afterward found, and continued standing to the North; for, at day-light next morning, Thursday24 the was not in fight. At this time, the weather being hazy, we could not fee far; fo that it was possible the Discovery might be following us; and, being past the North East part of the island, I was tempted to stand on, till, by the wind veering to North East, we could not weather the land upon the other tack. Confequently we could not fland to the North, to join, or look for, the Discovery. At noon, we were, by observation, in the latitude of 19° 55', and in the longitude of 205° 3'; the South East point of the island. bore South by East a quarter East, fix leagues distant; the other extreme bore North, 60° West; and we were two leagues from the nearest shore. At fix in the evening, the Southernmost extreme of the island bore South West, the nearest shore seven or eight miles distant; so that we had now

1778. December. now fucceeded in getting to the windward of the island, which we had aimed at with fo much perfeverance.

The Discovery, however, was not yet to be seen. But the wind, as we had it, being very favourable for her to follow us, I concluded, that it would not be long before she joined us. I therefore kept cruizing off this South East point of the island, which lies in the latitude of 19° 34', and in the longitude of 205° 6', till I was fatisfied that Captain Clerke could not join me here. I now conjectured, that he had not been able to weather the North East part of the island, and had gone to leeward in order to meet me that way.

Monday 28.

As I generally kept from five to ten leagues from the land, no canoes, except one, came off to us till the 28th; when we were vifited by a dozen or fourteen. The people who conducted them, brought, as usual, the produce of the island. I was very forry that they had taken the trouble to come fo far. For we could not trade with them, our old flock not being, as yet, confumed; and we had found, by late experience, that the hogs could not be kept alive, nor the roots preferved from putrefaction, many days. However, I intended not to leave this part of the island before I got a fupply; as it would not be easy to return to it again, in case it should be found necessary.

Wednes. 30.

We began to be in want on the 30th; and I would have flood in near the shore, but was prevented by a calm; but a breeze springing up, at midnight, from South and South West, we were enabled to stand in for the land at day-break.

Service L

Thursday 31. At ten o'clock in the morning, we were met by the islanders with fruit and roots; but, in all the canoes, were only

three

7

three fmall pigs. Our not having bought those which had been lately brought off, may be supposed to be the reason of this very scanty supply. We brought to, for the purposes of trade; but, foon after, our marketing was interrupted by a very hard rain; and, befides, we were rather too far from the shore. Nor durst I go nearer; for I could not depend upon the wind's remaining where it was for a moment; the fwell also being high, and fetting obliquely upon the shore, against which it broke in a frightful furf. In the evening the weather mended; the night was clear, and it was fpent in making short boards.

1778. December.

Before day-break, the atmosphere was again loaded with heavy clouds; and the new year was ushered in with very hard rain, which continued, at intervals, till past ten o'clock. The wind was Southerly; a light breeze, with fome calms. When the rain ceafed the fky cleared, and the breeze freshened. Being, at this time, about five miles from the land. feveral canoes arrived with fruit and roots; and, at last, fome hogs were brought off. We lay to, trading with them till three o'clock in the afternoon; when, having a tolerable fupply, we made fail, with a view of proceeding to the North West, or lee-side of the island, to look for the Discovery. It was necessary, however, the wind being at South. to firetch first to the Eastward, till midnight, when the wind came more favourable, and we went upon the other tack. For feveral days past, both wind and weather had been exceedingly unfettled; and there fell a great deal of rain.

January-Friday I.

The three following days were spent in running down Saturday 23the South East side of the island. For, during the nights we Sunday 3. flood off and on; and part of each day, was employed in lying-

January.

to, in order to furnish an opportunity to the natives, of trading with us. They sometimes came on board, while we were five leagues from the shore. But, whether from a fear of losing their goods in the sea, or from the uncertainty of a market, they never brought much with them. The principal article procured was falt, which was extremely good.

Friday 5.

On the 5th in the morning, we passed the South point of the island, which lies in the latitude of 18° 54'; and beyond it we found the coast to trend North, 60° West. On this point flands a pretty large village, the inhabitants of which thronged off to the ship with hogs and women. It was not possible to keep the latter from coming on board; and no women, I ever met with, were less reserved. Indeed, it appeared to me, that they vifited us with no other view, than to make a furrender of their persons. As I had now got a quantity of falt, I purchased no hogs but such as were fit for falting; refusing all that were under fize. However, we could feldom get any above fifty or fixty pounds weight. It was happy for us, that we had fill fome vegetables on board; for we now received few fuch productions. Indeed, this part of the country, from its appearance, did not feem capable of affording them. Marks of its having been laid wafte by the explosion of a volcano, every where presented themselves; and though we had, as yet, seen nothing like one upon the island, the devastation that it had made, in this neighbourhood, was visible to the naked eye.

This part of the coast is sheltered from the reigning winds; but we could find no bottom to anchor upon; a line of an hundred and sixty fathoms not reaching it, within the diftance of half a mile from the shore. The islanders having all left us, toward the evening, we ran a few miles down the coast; and then spent the night standing off and on. January.

The next morning, the natives vifited us again, bringing Wednef. 6. with them the same articles of commerce as before. Being now near the shore, I fent Mr. Bligh, the Master, in a boat, to found the coast, with orders to land, and to look for fresh water. Upon his return, he reported, that, at two cables lengths from the shore, he had found no foundings with a line of one hundred and fixty fathoms; that, when he landed, he found no stream or spring, but only rain-water, deposited in holes upon the rocks; and even that was brackish, from the spray of the sea; and that the surface of the country was entirely composed of flags and ashes, with a few plants here and there interspersed. Between ten and eleven, we faw with pleafure the Discovery coming round the South point of the island; and, at one in the afternoon, she joined us. Captain Clerke then coming on board, informed me, that he had cruifed four or five days where we were separated, and then plied round the East side of the island; but that, meeting with unfavourable winds, he had been carried to some distance from the coast. He had one of the islanders on board, all this time; who had remained there from choice, and had refused to quit the ship, though opportunities had offered.

Having spent the night standing off and on, we stood Thursday 7. in again the next morning, and when we were about a league from the shore, many of the natives visited us. At noon, the observed latitude was 19° 1', and the longitude, by the time-keeper, was 203° 26'; the island extending from South, 74° East, to North, 13° West; the nearest part two leagues distant.

Vol. II.

4 A

At

January. Friday 8. At day-break on the 8th, we found, that the currents, during the night, which we fpent in plying, had carried us back considerably to windward; so that we were now off the South West point of the island. There we brought to, in order to give the natives an opportunity of trading with us. At noon, our observed latitude was 19° 1', and our longitude, by the time-keeper, was 203° 13'; the South West point of the island bearing North, 30° East; two miles distant.

Saturday 9.

We spent the night as usual, standing off and on. It happened, that four men and ten women who had come on board the preceding day, still remained with us. As I did not like the company of the latter, I stood in shore toward noon, principally with a view to get them out of the ship; and some canoes coming off, I took that opportunity of sending away our guests.

Sunday 10.

We had light airs from North West and South West, and calms, till eleven in the morning of the 10th, when the wind freshened at West North West, which, with a strong current setting to the South East, so much retarded us, that, in the evening, between seven and eight o'clock, the South point of the island bore North, 10½° West, sour leagues distant. The South snowy hill now bore North, 1½° East.

Monday 11.

At four in the morning of the 11th, the wind having fixed at West, I stood in for the land, in order to get some refreshments. As we drew near the shore, the natives began to come off. We lay to, or stood on and off, trading with them all the day; but got a very scanty supply at last. Many canoes visited us, whose people had not a single thing to barter; which convinced us, that this part of the island must be very poor, and that we had already got all

that

that they could spare. We spent the 12th, plying off and on, with a fresh gale at West. A mile from the shore, and to the North East of the South point of the island, having tried foundings, we found ground at fifty-five fathoms depth; the bottom a fine fand. At five in the evening, we flood to the South West, with the wind at West North West; and foon after midnight we had a calm.

Tuefday 12.

at South South East, we steered to the North North West, in for the land. Soon after, a few canoes came along-fide with fome hogs, but without any vegetables, which articles we most wanted. We had now made some progress; for at noon the South point of the island bore South, 86; East; the South West point North, 13° West; the nearest shore two leagues distant; latitude, by observation, 18° 56', and our longitude, by the time-keeper, 203° 40'. We had got the length of the South West point of the island in the evening; but the wind now veering to the Westward and Northward, during the night we loft all that we had gained. Next morning, being still off the South West point of the island, Thursday 14.

fome canoes came off; but they brought nothing that we were in want of. We had now neither fruit nor roots, and were under a necessity of making use of some of our seaprovisions. At length, some canoes from the Northward

brought us a small supply of hogs and roots.

At eight o'clock next morning, having got a small breeze Wednes. 13.

We had variable light airs next to a calm, the following Friday 15. day, till five in the afternoon, when a small breeze at East North East springing up, we were at last enabled to steer along shore to the Northward. The weather being fine, we had plenty of company this day, and abundance of every thing. Many of of our vifiters remained with us on board all night, and we towed their canoes aftern.

January.

Saturday 16.

At day-break on the 16th, feeing the appearance of a bay, I fent Mr. Bligh, with a boat from each ship, to examine it, being at this time three leagues off. Canoes now began to arrive from all parts; fo that before ten o'clock, there were not fewer than a thousand about the two ships, most of them crowded with people, and well laden with hogs and other productions of the island. We had the most fatisfying proof of their friendly intentions; for we did not fee a fingle person who had with him a weapon of any fort. Trade and curiofity alone had brought them off. Among fuch numbers as we had, at times, on board, it is no wonder that some should betray a thievish disposition. One of our visiters took out of the ship a boat's rudder. He was discovered; but too late to recover it. I thought this a good opportunity to shew these people the use of fire-arms; and two or three musquets, and as many four-pounders, were fired over the canoe, which carried off the rudder. As it was not intended that any of the shot should take effect, the furrounding multitude of natives feemed rather more furprized than frightened.

In the evening, Mr. Bligh returned, and reported, that he had found a bay in which was good anchorage, and fresh water, in a situation tolerably easy to be come at. Into this bay, I resolved to carry the ships, there to resit, and supply ourselves with every refreshment that the place could afford. As night approached, the greater part of our visiters retired to the shore; but numbers of them requested our permission to sleep on board. Curiosity was not the only motive, at least with some; for, the next morning, several things were missing, which determined me not to entertain so many another night.

Sunday 17.

1779. January.

At eleven o'clock in the forenoon, we anchored in the bay (which is called by the natives Karakakoo1), in thirteen fathoms water, over a fandy bottom, and about a quarter of a mile from the North East shore. In this situation, the South point of the bay bore South by West; and the North point West half North. We moored with the stream-anchor and cable, to the Northward, unbent the fails, and flruck yards and top-masts. The ships continued to be much crowded with natives, and were furrounded by a multitude of canoes. I had no where, in the course of my voyages, feen fo numerous a body of people affembled at one place. For, besides those who had come off to us in canoes, all the shore of the bay was covered with spectators, and many hundreds were fwimming round the ships like shoals of fish. We could not but be ftruck with the fingularity of this fcene; and perhaps there were few on board who now lamented our having failed in our endeavours to find a Northern paffage homeward, last summer. To this disappointment we owed our having it in our power to revisit the Sandwich Islands, and to enrich our voyage with a discovery which, though the last, seemed, in many respects, to be the most important that had hitherto been made by Europeans, throughout the extent of the Pacific Ocean.

[ Here Captain Cook's journal ends. The remaining transactions of the voyage are related by Captain King, in the third Volume.]

END OF THE SECOND VOLUME.

As cleven o'clock to the forences, we analyzed in the bey (which is called by the or ive Accolded, in this en point. Well half North. We moored with the fixentreancher and gable, to the Morthward, unbent the filler and fire crowded with natives, and were furrounded by a quiltrade of canocaled had no where in the course of my voyages con in one in walking the signed to whole a constraint at one of area. or, beliffs about all course of to us in cancer, all the drope of the bay was covered with feedators, and many hundreds were translated round the flife though of this We could not but be ilructor is the fit gutter you this teene; and perhaps where were few on board who now lee mented out having fried, its out endeavours to find a The padage homeward toll fammer, To this diffippointment we owed one baving it to our power to revifit the Sundwick flight, and to Cariett out voyage with a filednery avideb, thetigh the laft, feemedt in many reliects, to be the mod important had bitnerio been made by himogenia. throughout the extent of the Pacific Ovenn.

<sup>[</sup>In Place Copings Cools jewseef such, who remaining transpolitions
of the transprace are solated by Coping King, in the third-Volume for

en 1940 - Prime Paris Maria Paris Pa

THE OF THE SECOND VOLUME.





